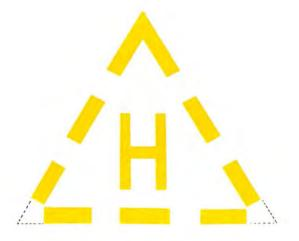
HELIPORTS -HELISTOPS IN THE UNITED STATES CANADA PUERTO RICO

62



#### Published by

VERTICAL LIFT AIRCRAFT COUNCIL AEROSPACE INDUSTRIES ASSOCIATION 1725 DE SALES STREET, N. W. WASHINGTON, D. C. 20036 1968

TL 726.2 .A575 1968

D

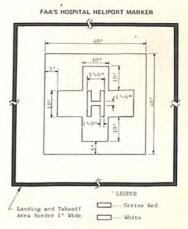
ß

Typical of the more than 100 off-shore oil rig helistops in the Gulf of Mexico.



A Los Angeles Airways helicopter inaugurates scheduled service at the Pomona, Cal. downtown heliport.







New York City's FIRST Public Heliport at East 60th Street and the East River.

DIRECTORY

#### OF

# HELIPORTS/HELISTOPS

#### UNITED STATES, CANADA AND PUERTO RICO

The 1968 Directory of Heliports/Helistops compiled by the Vertical Lift Aircraft Council of the Aerospace Industries Association reveals that the number of heliports/helistops has increased fivefold since 1960.

Based on information provided by the Federal Aviation Administration, the State Directors of Aeronautics, the Canadian Department of Energy, Mines & Resources, helicopter operators and manufacturers, 1892 heliports/helistops are listed in the 1968 Directory of which 158 are proposed facilities.

Of these 1892 heliports, 1734 are ground level and the remaining 158 are elevated.

In addition, the petroleum industry, a major user of helicopters, provides helistops -- landing platforms for helicopters -- on the more than 100 off-shore oil rigs in the Gulf of Mexico.

The U. S. Forest Service, another major user of helicopters, maintains approximately 300 heliports and more than 5,000 unimproved helistops around the country.

In the following tabulation of heliports by state, California continues to lead with 344 established heliports and 10 proposed.

	1968	1966	1960		1968	1966	1960
Alabama	9	7	2	Montana	28	16	0
Alaska	29	15	1	Nebraska	32	13	0
Arizona	26	25	0	Nevada	14	11	8
Arkansas	5	4	0	New Hampshire	16	5	0
California	354	290	69	New Jersey	177	106	18
Colorado	19	18	4	New Mexico	8	3	0
Connecticut	28	27	15	New York	92	50	7
Delaware	4	1	0	North Carolina	8	5	0
District of				North Dakoty	6	4	0
Columbia	10	5	2	Ohio	77	37	0
Florida	58	43	4	Oklahoma	18	9	0
Georgia	19	15	4	Oregon	31	18	0
Hawaii	4	4	0	Pennsylvania	77	47	17
Idaho	16	9	1	Rhode Island	3	1	1
Illinois	106	59	107	South Carolina	7	4	1
Indiana	22	17	14	South Dakota	5	5	0
Iowa	7	4	1	Tennessee	17	12	4
Kansas	6	3	0	Texas	117	65	14
Kentucky	8	6	1	Utah	7	7	1
Louisiana	55	40	22	Vermont	3	1	0
Maine	13	10	0	Virginia	21	11	3
Maryland	28	19	6	Washington	52	31	3
Massachusetts	75	49	1	Vest Virginia	2	2	1
Michigan	37	11	5	Wisconsin	16	15	0
Minnesota	6	3	3	Wyoming	8	3	1
Mississippi	7	3	1	Canada	73	40	11
Missouri	19	11	4	Puerto Rico	7	6	0
					1,892	1,225	357

In 1965, based on a Vertical Lift Aircraft Councul survey, there were 34 hospital heliports in the country. There are 186 landing facilities for this modern aerial ambulance -- the medicopter -to transport highway accident victims to the hospital, emergency cases from community hospitals to medical centers for specialized treatment and doctors and nurses to hospitals during heavy snows or when disaster strikes. (See center spread for illustrations and list of U. S. Hospital Heliports.)

Today increasing emphasis is being placed on city-center and suburban heliports for public use. Airport congestion and the snarls of intra-metropolitan traffic have generated a new interest in fuller utilization of vertical lift vehicles as a complement to existing modes.

\* Indicates proposed

### STATE DIRECTORY HELIPORTS/HELISTOPS UNITED STATES, CANADA AND PUERTO RICO

#### ALABAMA

Clanton Gragg Field Helipad Fuel 100/130 oct. Service: Size: Ownership: Public Public Ilse . Ground level Elevation: Colbert County Bear Creek Service: None 200' x 200' Size . Ownership: Federal Federal Ilse . Ground level Elevation: Dothan Wheelless Heliport 35 W SW of city of Dothan Service: Line, fuel 80/100, oil, minor airframe & engine services 75' circle Size: Ownership: H. W. Wheelless Commercial Use: Elevation: Ground level Enterprise Enterprise Municipal Heliport lat 31/17 long 85/54 Service: Size: Ownership: Public Use: Public. Elevation: Fort Rucker Hanchey Army Heliport United States Army Aviation Center Airfield Operations Section Service: Size: 3300' x 1800' Ownership: Federal Federal Use: Elevation: Ground level

#### ALABAMA - continued

Greensboro Greensboro Municipal Helipad lat 32/41 long 87/39 Service: Size: Ownership: Public Use: Public Elevation:

Montgomery Dannelly Field Helipad Service: Fuel Size: Ownership: Public Use: Public Elevation: Ground level

Muscle Shoals Muscle Shoals Heliport Service: None Size: Ownership: Public Use: Public Elevation: Ground level

Scottsboro Service: Size: 200' x 200' Ownership: Federal Use: Federal Elevation: Ground level

#### ALASKA

Anchorage Bryant Army Airport Heliport Service: Size: 160' Ownership: Public Use: Federal Government Elevation: Ground level

#### ALASKA - continued

ALASKA - continued

Anchorage Cape Spencer NE end of Anchorage International Cape Spencer Coast Guard Helipad Airport adjacent to Alaska Heli- 1at 58/11 long 136/38 copters, Inc. Hangar Service: fuel 80 Fuel, oil, maintenance, Size: Service: storage Ownership: Public 100' x 100' Public Size: Use: Ownership: Leased from State of Elevation: Alaska by Alaska Helicopters, Inc. Chaix Hills Chaix Hills Heliport Use: Commercial Elevation: Ground level Service: Size: Public Anchorage Ownership: Private Merrill Field Use: Fuel, maintenance, oil, Elevation: Ground level Service: storage Size: Several 100' x 100' Cordova Cordova Municipal Heliport Ownership: Municipal Use: Private/Commercial Service: Elevation: Ground level Size: Ownership: Public Public Use: Anchorage Elevation: Ground level Providence Hospital Heliport Service: None Size: 100' x 100' Craig Craig Coast Guard Heliport Ownership: Providence Hospital lat 55/28 long 133/08 Private/Hospital Use: Elevation: Ground level Service: Size: Ownership: Public Anchorage Public Elmendorf AFB/5040 Hospital Use: lat 61/14 long 149/44 Elevation: Service: Size: Dillingham PHS Alaska Native Hospital Ownership: Service: Use: Public 100' x 100' Elevation: Size: Ownership: Public Health Servic Emergency Bethel Use: Elevation: Ground level Bethel Heliport Service: Fuel, weather service Eldred Rock Size: 200' x 90' Eldred Rock Coast Guard Heliport Ownership: State lat 58/58 long 135/14 Use: Private/Commercial Service: Elevation: Ground level Size: Ownership: Public Cape Decision Use: Public Cape Decision Coast Guard Helistop Elevation: lat 56/00 long 134/68 Service: Size: Ownership: Public Use: Public Elevation: -2-

#### ALASKA - continued

#### Fairbanks Mile 1, Peger Road Service: Fuel 80/87, 100/130, mechanics 200' x 400' Size: Ownership: Merric, Inc. Commercial Use: Elevation: Ground level

#### Fairbanks

2	miles E. Int'	1 Airport
	Service:	100/130 fuel
	Size:	2 Acres
	Ownership:	Private
	Use:	Commercial
	Elevation:	Ground level

#### Fairbanks

Fairbanks Inter	national
Service:	Fuel, oil, maintenance
Size:	Several 100' x 100'
Ownership:	State
Use:	Private/Commercial
Elevation:	Ground level

#### Fairbanks

Phillips Field	
Service:	Fuel, oil, maintenance
Size:	60' x 60'
Ownership:	Private
Use:	Private/Commercial
Elevation:	Ground level

#### Five Finger

```
Five Finger Coast Guard Helipad
lat 57/16 long 133/37
   Service:
   Size:
             Public
   Ownership:
             Public
   Use:
   Elevation:
```

#### Juneau

Douglas Island

## 42 miles N Douglas Highway

repair 7 overhaul	1
Livingston Copters,	Inc.
Private	
Ground level	
	Livingston Copters, Private

#### ALASKA - continued

```
Juneau
D & G Flying Service Heliport
    Service:
    Size:
    Ownership:
    Use:
    Elevation: Ground level
```

#### Juneau Juneau Municipal Helipad lat 58/21 long 134/35 Service: Size: Ownership: Public Use: Public Elevation:

#### Kenai

Wildwood Station lat 60/35 long 151/18 Service: Size: Ownership: Public Use: Public Elevation:

Ketchikan Ketchikan Coast Guard Helipad lat 55/19 long 131/38 Service: Size: Ownership: Public Use: Public Elevation:

Ketchikan Peninsula Point Five miles N. Tongess Highway Service: Gas - Hiller Service Size: 300' x 200' Cwnership: Private/State Use: Private/Commercial Elevation: Ground level

#### Petersburg Service: Fuel 100/130, magnaflux Petersburg Coast Guard Heliport lat 56/46 long 132/58 Service: Size: Ownership: Public Use: Public Elevation:

#### ALASKA - continued

Point Retreat Point Retreat Coast Guard Helipad lat 58/25 long 134/57 Service: Size: Ownership: Public Use: Public Elevation:

#### Tree Point

Tree Point Coast Guard Helipad lat 54/48 long 130/56 Service: Size: Owmership: Public Use: Public Elevation:

### Umiat

Umiat Heliport		
Service:	None	
Size:		
Ownership:	Public	
Use:	Public	
Elevation:	Ground	level

#### Yakutat

Yak	utat Helipor	t		
	Service:	None		
	Size:	5000'		
	Ownership:	Public		
	Use:	Public		
	Elevation:	Ground	level	

#### ARIZONA

Buckeye Buckeye Municipal Helipad lat 33/25 long 112/41 Service: Size: Ownership: Public Use: Public Elevation:

#### Carefree Carefree Heliport

Maricopa County lat 33/49 long 111/55 Service: Fuel 80/87, 100/130 Size: 95' diameter Ownership: Private Use: Private/Commercial Elevation: Ground level ARIZONA - continued Chandler Chandler Municipal Heliport Maintenance, fuel 100/13 Service: 30' x 60' Size: Ownership: Municipal Commercial Use: Ground level Elevation: Chandler San Tan Heliport Service: Fuel 50' diameter Size: Public Ownership: Private/Commercial Use: Elevation: Ground level Flagstaff Flagstaff Municipal Heliport Fuel & maintenance Service: Size: Ownership: Municipal Public Use: Elevation: Ground level Glendale Farm Ser-Air Private Heliport 1 mi. N of Glendale in area N of Northern Ave. & W of 59th Ave. Service: 240' Size: Ownership: Helicopters, Inc. Private Use: Elevation: Ground level Grand Canyon National Park Grand Canyon National Park Airport Fuel Service: Size: State Ownership: Commercial Use: Elevation: Ground level Grand Canyon National Park Grand Canyon National Park Helipad

Service: Size: Ownership: National Park Service Use: Elevation: Ground level

-4-

#### ARIZONA - continued

Mesa Mesa Falcon Heliport 2066 N. Country Club 6 miles due W from Falcon Field Service: Fuel 100/130 oct. Size: 50' x 150' Ownership: Private Commercial Use: Elevation: Ground level Page Glen Canyon Heliport Service: Fuel 100/130 Size: Ownership: Public Use: Public Elevation: Ground level Paradise Valley Rancho Lucero Doubletree Road Service: Size: 50' circle Ownership: Dr. Norman Parker Private Use: Elevation: Ground level Peoria Airhaven Airport Helipad 1at 33/34 long 112/01 Service: Fuel & maintenance Size: Ownership: Missionary Aviation Institute Private lise . Elevation: Phoenix AiResearch Heliport 1at 32/27 long 112/01 Service: 60' x 60' Size: Ownership: Private Private - closed to Use: public Elevation: Ground level Phoenix Biltmore Resort Hotel lat 33/31 long 112/01 Service: 150' x 150' pad Size: Ownership: Arizona Biltmore Use: Private Elevation: Ground level

#### ARIZONA - continued

Phoenix Deer Valley Heliport Service: Fuel 100/130 Size: Ownership: Private Use: Public Elevation: Ground level

Phoenix John C. Lincoln Hospital Service: Size: 72' x 72' asphalt Ownership: Hospital Use: Emergency Elevation: Ground level

Phoenix Barry Goldwater Private Heliport Squaw Peak Heliport 6250 Hogan Drive Service: Size: Ownership: Private Use: Private Elevation: Ground level

Phoenix Saguaro Heliport lat 33/27 long 112/01 Service: Size: Ownership: Private Use: Private Elevation:

Phoenix Sky Harbor Municipal Heliport Service: Fuel & maintenance Size: Ownership: Public Use: Public Elevation: Ground level Scottsdale

Mountain Shadows Resort 12 mi. NE Phoenix Services: Size: 100' x 100' Ownership: Mountain Shadows Use: Private Elevation: Ground level

-5-

#### ARIZONA - continued

Scottsdale Scottsdale Municipal Helipad lat 33/37 long 111/55 Service: Size: Ownership: Public Use: Public Elevation:

#### Tucson

Tucson Medical Center Heliport lat 32/15 long 110/53 Service: Size: 97' x 75' Ownership: Private Use: Public, Permission Elevation: Ground level

#### Tucson

Freeway Heliport lat 32/16 long 11/10 Service: Fuel & maintenance Size: Ownership: Private Use: Public Elevation: Ground level

#### Tucson

Ryan Field Heliport Service: Fuel 100/130 Size: Ownership: Public Use: Public Elevation: Ground level

#### Tusayan Tusayan Heliport lat 35/58 long 112/08 Service: Size:

Ownership: Private Use: Private Elevation:

#### Willcox

Cochise County Heliport Service: Fuel Size: Ownership: Public Use: Public Elevation: Ground level

#### ARKANSAS

Crossett Crossett Municipal Heliport lat 33/11 long 91/53 Service: Size: Ownership: Public Use: Public Elevation: Fayetteville Drake Field Helipad Service: Size: Ownership: Public Public Use: Ground level Elevation: Little Rock Adams Field Heliport Service: Size: Public Ownership: Use: Public Elevation: Ground level Stuttgart Municipal Heliport Service: Size: Public Ownership: Public Use: Grand level Elevation: West Memphis West Memphis Municipal Heliport Fuel 100/130 Service: Size: Public Ownership: Public Use: Elevation: Ground level

#### CALIFORNIA

Agoura Century Ranch Helistop lat 34/05 long 118/43 Service: Size: 125' x 125' Ownership: Private Use: Private/Commercial Elevation: Ground level

Anaheim Alhambra Los Angeles County Mission Road & Hidalgo Avenue Service: None Size: 100' x 200' Ownership: City of Alhambra Use: Los Angeles Airways, Inc. Elevation: Ground level Elevation: Ground level Anaheim Anaheim Anaheim Disneyland Heliport 2½ mi. SW of City Service: 400' x 180' asphalt Size: Ownership: Private Use: Closed to public, Los Angeles Airways use only Elevation: Ground level Elevation: Ground level Anaheim Autonetics Heliport Anaheim lat 33/51 long 117/51 Service: Size: 65' x 65' Ownership: North American Rockwell Use: Private Private Use: Elevation: Ground level and man lightraphen, stears Arcadia Anaheim Autonetics Heliport #2 4 mi. NE of City Service: 75' x 75' Size: Ownership: North American Rockwell Use: Private Elevation: Ground level Part Internet Anaheim Autonetics-Anaheim Division Heliport #3 Huntington Drive & Holly Avenue 13 mi. SE of City Service: 75' x 75' Size: Ownership: North American Rockwell Use: Emergency Use: Private Elevation: Ground leve Elevation: Ground level Arcadia Anaheim Nortronics Division Nortronics Division East Orangethorpe & Harbor Blvd. Service: 50' x 80' Ownership: Northrop Corp. Private Use: Elevation: Elevated

#### CALIFORNIA - continued

ICA Helistop Service: Size: Ownership: Private Use: Private

Rodeffer Heliport #2 lat 33/49 long 117/53 5 mi. SE of City Service: Size: 50' x 50' Ownership: Rodeffer Industries Use: Private

## Antioch Antioch Heliport lat 37/58 long 121/48 Service: Fuel 100/130 Size: Ownership: Private Elevation: di bat sali

Civic Center Heliport Service: Size: 25' x 25' asphalt Ownership: City of Arcadia Use: Private, permit & permission Elevation: Ground level

## Arcadia Methodist Hospital Heliport Service: Size: 50' x 50' Ownership: Hospital Elevation: Ground level

Rodeffer Industires Heliport #1 lat 34/06 long 118/01 5 mi. NE of El Monte Service: Size: 20' x 20' Ownership: Rodeffer Industries Use: Private Elevation: Ground level

-7-

Atwood Rodeffer Heliport #3 lat 33/52 long 117/43 Service: Size: 50' x 50' concrete Ownership: Rodeffer Industries Use: Private Elevation: Ground level Azusa 5th & Virginia Avenue Service: Size: 75' x 75' Ownership: Los Angeles Airways Use: Private Elevation: Ground level Bakersfield Bakersfield Air Park Helipad Service: Size: Ownership: Private Use: Private Elevation: Ground level Bakersfield Meadows Field Heliport lat 35/25 long 119/02 Service: 100/130 fuel Size: 150' x 150' Ownership: Public Use: Commercial Elevation: Ground level Baldwin Park McKnight Heliport 之 mi. E of City Service: Size: 60' diameter Ownership: Private Use: Private Elevation: Ground level Berkeley Berkeley Municipal Heliport University Avenue at Eastshore Freeway Service: Parking, phone, wind sock, extinguisher Size: 175' x 200' Ownership: Municipal Use: Private/Commercial Elevation: Ground level

#### CALIFORNIA - continued

Beverly Hills Beverly Hills Heliport South Beverly Drive Service: Size: Ownership: 20th Century Fox Use: Private Elevation: Elevated

#### Bijou

Surf & Sands Helipad lat 38/57 long 119/58 Service: Size: 65' x 65' Ownership: Private Use: Private/Commercial Elevation: Ground level

Bishop lat 37/22 long 118/22 Service: Fuel 100/130 Size: Ownership: Public Use: Public Elevation: Ground level

#### Blythe Blythe Heliport Service: Size: Ownership: Public Use: Public Elevation: Ground level

Bridgeport Mono Medical Center Service: Size: 100' x 200' Ownership: Hospital Use: Emergency Elevation: Ground level

Burbank Hollywood Burbank Heliport lat 34/12 long 118/21 Service: Size: Ownership: Private Use: Private Elevation:

Burbank C Naomi St. & Glenoaks Blvd., ½ blk. N A Service: 60 Size: 47' diameter, asphalt Ownership: Hydraulic Research & Mfg. Use: Private Elevation: Ground level

Burbank

Lockheed Airport 3000 N. Clyburn Street Service: Fuel 80/87, 100/130 Size: 475' x 1200' Ownership: PAC AERO Use: Public/Commercial Elevation: Ground level

#### Burbank

Photo-Sonics Heliport 820 S. Mariposa St. Service: Size: Ownership: Photo-Sonics Use: Private Elevation: Ground level

#### Burbank

Lyon Aircraft Services Heliport 2½ mi. NW of City Service: Size: 60' diameter, asphalt Ownership: Lyon Aircraft Services Use: Private Elevation: Ground level

#### Camarillo

Rancho Camarillo Helistop lat 34/13 long 119/00 Service: Size: Ownership: Private Use: Private Elevation:

Campbell Campbell Heliport 232 S. Dillon Ave. Service: All Size: 200' x 400' Ownership: Private Use: Charter, instruction

Elevation: Ground level

#### CALIFORNIA - continued

Canoga Park Atomics International Division 660' south of Nordhoff & DeSoto Sts. Service: 40' x 40' Size: Ownership: North American Rockwell Private IIse: Elevated Elevation: Canoga Park Roscoe Boulevard & Fallbrook Avenue Service: Size: Ownership: Thompson-Ramo-Wooldridge Use: Private Elevation: Ground level Canoga Park Rocketdyne Division 2,000' south of intersection of Van Owen and Canoga Avenue Service: 75' diameter Size: North American Rockwell Ownership: Use: Private Elevation: Ground level Carlsbad Hughes Tool Co., Aircraft Div. Heliport Palomar Airport Service: Size: Ownership: Hughes Tool Co. Use: Private Elevation: Ground level Carona Carona Heliport Service: None Size: 196' x 196' Ownership: Private Private Use: Elevation: Ground level Carpenteria Parson's Airpark, Inc. Service: Fuel 100/130 200' x 100' Size: Ownership: Private Private - Rotor-Aids Use: Elevation: Ground level

#### CALIFORNIA - continued Catalina Island Services: Size: Catalina Island Ownership: Use: Private Elevation: Ground level Chatsworth Rocketdyne Division Propulsion Field Laboratory Commerce 35 mi. NW Chatsworth Reservoir Service: Size: 40' x 40' Ownership: North American Rockwell Use: Private Elevation: Ground level Chula Vista Service: 100' x 100' Size: Ownership: Private Private Use: Elevation: Ground level City of Industry California & Nelson Avenue Services: Size: Ownership: Puente Redi-Mix, Inc. Private Use: Elevation: Ground level City of Industry Shepherd Heliport San Gabriel River Freeway at Rose Hill Fuel, oil, major repair Service: 200' x 260' Size: Private Ownership: Use: Commercial Elevation: Elevated Claremont Arrow Highway 4 mi. NW of City Service: Size: 100' x 50' gravel Ownership: Clarabiya Development Private Use: Elevation: Ground level

#### CALIFORNIA - continued

Clovis Rogers Helicopters, Inc. lat 36/49 long 119/40 Service: Fuel 100/130 Size: Ownership: Private Use: Private Elevation:

Great Western Exhibit Center Heliport Lat 34/00 long 118/09 Service: Size: 75' x 50' Ownership: Great Western Exhibit Center Use: Private Elevation: Ground level

#### Commerce

Pacific Abrasive Supply Co. Heliport lat 33/59 long 118/07 Service: Size: 60' diameter Ownership: Private Use: Private

Elevation: Ground level

Commerce S & ID Facility Heliport lat 34/00 long 118/09 Service: 50' x 50' Size: Ownership: North American Rockwell Use: Private Elevation: Ground level

Compton North American Rockwell Heliport 2 mi. S of City Service: Size: 40' x 40' Ownership: North American Rockwell Use: Private Elevation: Ground level

Concord Buchanan Field Helipad lat 37/59 long 122/03 Service: Size: Taxiway

County of Contra Costa Ownership: Use: Commercial Elevation: Ground level

ALIFORNIA - continued CALIFORNIA - continued orcoran 1 Rico Ranch Heliport Round Valley Heliport miles SW of City lat 39/47 long 123/15 Service: 80' x 70' Size: Ownership: El Rico Ranch Use: Private Elevation: Ground level orona 027 Quarry Street Centinela and Teal Streets at 33/52 long 117/32 Service: Service: Size: Size: Ownership Size:196' x 196'Ownership:Hughes Tool Company,Ownership:Industrial AsphaltAircraft DivisionUse:Private - Los AngelesUse:PrivateAirwaysElevation:Ground level Elevation: Ground level orona Heliport Culver City Service: 2001 x 12/00 at 33/53 long 117/33Size:200' x 200'mi. NE of CityOwnership:Hughes Tool Company, mi. NE of City Service: Use: Private Elevation: Ground level orona BUC Radio Station uster Road and East 64th Street Service: Size: Ownership: Los Angeles Airways Use: Private Danville Elevation: Ground level Filper Fie osta Mesa stro Power Laboratories Helistop at 33/40 long 117/52 Use: Private mi. NE of City Service: 40' x 40' Del Mar Size: Ownership: Astro Power Laboratories Service: Use: Private Elevation: Ground level osta Mesa ughes Aircraft Costa Mesa Plant mi. N Coast Highway Service: Size: Ownership: Hughes Aircraft Company Use: Private Elevation: Ground level

Covelo Service: Fuel 100/130 Size: Ownership: Public Use: Public Elevation:

Culver City Size: 40' x 40'

Service: Size: 196' x 196' Use: Private Ownership: Los Angeles Airways Elevation: Ground level

Culver City NE corner Overland Ave. & Jefferson Blvd. Service: Size: 5 acres Ownership: Metro Goldwyn Mayer Use: Private Elevation: Ground level

> Filper Field Service: Fuel 100/130 Size: 100' x 100' Ownership: Private Elevation: Ground level

> > Size: 100' x 100' Ownership: Private Use: Private Elevation: Ground level

Downey Autonetics Division 560' N of Imperial Highway 1,040 W of Bellflower Blvd. Service: Size: 75' x 75' Ownership: Private Use: Private Elevation: Grand level Downey Downey Heliport lat 33/55 long 118/07 Service: Size: 250' x 170' Ownership: Public. Use: Commercial Elevation: Ground level Downey \*North American Rockwell Helistop 400 feet west of Building 318 lat 33/56 long 118/07 Service: 78' x 78' Size: Ownership: North American Rockwell Douglas-El Segundo Heliport Private Use: Elevation: Ground level Downey Space & Information Systems Div. 2,340' N of Imperial Highway 763' W of Bellflower Blvd. Service: Size: 75' x 75' Ownership: North American Rockwell 1at 33/56 long 118/24 Use: Private Elevation: Ground level Doyle Meadow View Heliport Service: Fuel 100/130 Size: Ownership: Public Public Use: Elevation: Ground level Ellwood Holly Helistop

### Service: Size:

Ownership: Private Private Use: Elevation:

#### CALIFORNIA - continued

El Monte Los Angeles-El Monte Heliport Service: Size: Private Ownership: Public Use: Elevation: Ground level El Segundo Aerospace Center Heliport Service: 40' x 40' Size Private Ownership: Private Use: Elevation: Ground level El Segundo Airport Imperial Building Heliport Service: 40' x 40' Size: Ownership: Private Private Use: Elevation: Ground level El Segundo lat 33/55 long 118/23 Service: None 50' x 50' Size: Ownership: Douglas Aircraft Private Use: Elevation: Ground level El Segundo General Offices Building Heliport Service: 40' x 40' and 50' x 50 Size: Ownership: North American Rockwej Private Use: Elevation: Ground level El Segundo North American Rockwell lat 33/55 long 118/23 Service: 50' asphalt Size: Ownership: North American Rockwel Private Use: Elevation: Ground level

## ALIFORNIA - continued 1 Segundo orth American Rockwell Murray Field Heliport Service: None Size: 52' x 52' Ownership: Private Use: Private Elevation: Ground level 1 Segundo T L Building 60 Heliport Fontana Heliport Service: Size: 125' diameter Ownership: TRW Systems, Inc. Use: Private Elevation: Ground level 1 Toro American Rockwell Fresno at 33/39 long 117/43 Fresno Air Terminal Heliport 3 mi. NW of City Service: Size: 75' x 75' Elevation: Ground level El Toro Elevation: Ground level Fresno Etna 1<sup>1</sup>/<sub>2</sub> mi. N of Etna Service: FAA certified repair Size: 1 acre Ownership: Private Use: Private Use: Aetna Helicopters, Inc. Elevation: Ground level Elevation: Ground level Hughes Fullerton Plant Eureka Eureka General Hospital Gilbert & Malvern Drive Service:Service:Size:40' x 40'Size:Ownership:Eureka General HospitalOwnership:Use:EmergencyUse:Private Elevation: Elevated

CALIFORNIA - continued Eureka Service: Fuel 100/130 Size: Ownership: Public Use: Public Elevation: Ground level Fontana Beech & Malaga Sts., San Bernardino Cnty. Biameter Service: Stems, Inc. Size: 200' x 200' Ce Ownership: Private Use: Private Elevation: Ground level Service: Size: Ownership: Public 
 Ownership:
 North American Rockwell
 Use:
 Public

 Use:
 Private
 Elevation:
 Ground level
 Fresno Quinn Company Heliport Rossmoor-Laguna Hills HeliportQuinn Company Heliportlat 33/37 long 117/431645 H Street2 mi. SW of CityService:Service:Ownership:Size:75' diameterUse:Private Ownership:PrivateUse:PrivateUse:PrivateElevation:Ground level Sierra Sky Park 4232 W. Herndon Avenue Service: All Size: 200' x 200' Ownership: Private Fullerton

Elevation: Ground level

Fullerton Fullerton Municipal Heliport #2 Service: 200' x 75' Size: Ownership: Public Public - Commercial Use: Elevation: Ground level Fullerton Fullerton Municipal Heliport #1 Flower Street & Sonora Avenue lat 33/52 long 117/58 Service: 75' x 150' Size: Ownership: City of Fullerton Public Use: Elevation: Ground level Gaviota Gaviota Heliport lat 34/28 long 120/13 Service: Fuel 80/87 Size: 2 pads 50' x 50' Ownership: Use: Elevation: Ground level Gaviota Tidewater Marine Terminal lat 39/13 long 121/00 Service: None 200' x 150' Size: Ownership: Rotor-Aids, Inc. Use: Rotor-Aids, Inc. Elevation: Ground level Gaviota Santa Barbara Airport Sierra-Nevada Memorial Hospital Service: Gas, oil, mechanics Service: 4 acres Size: Ownership: Private Utility Helicopters, Inc. Use: Elevation: Ground level Glendale Colorado Blvd. & San Fernando Road, W. Hawthorne Service: Size: Ownership: Los Angeles Airways Use: Private Elevation: Ground level

#### CALIFORNIA - continued

Glendale Glendale Sanitarium Service: Size: Ownership: Private Use: Emergency Elevation: Ground level Glendale Service: Size: 11 Acres Ownership: Heliports, Inc. Use: Commercial Elevation: Ground level Grass Valley English Mountain Ranch Shaws Hill Heliport Service: Fuel 100/130 100' x 200' Size: Ownership: Litton Engineering La Use: Private Elevation: Ground level Grass Valley Loma Rico Heliport Service: Size: Ownership: Public Use: Public Elevation: Grass Valley

80' x 100' Size: Ownership: Sierra-Nevada Memoria Hospital Use: Emergency Elevation: Ground level

Hawthorne Municipal Heliport 328' x 230'1 mi. E of CityLos Angeles AirwaysService: Fuel, major repairs Size: Ownership: Public Use: Public Elevation: Ground level

Hawthorne Nor Air Division, Northrop Broadway & Prairie Avenues Hawthorne Municipal Airport Service: 100' x 200' Size: Ownership: Northrop Corporation Use: Private Elevation: Ground level Hayward Hayward Municipal Heliport lat 37/39 long 122/07 Service: Size: Ownership: Public Use: Public Elevation: Ground level Huntington Beach Douglas Missile & Space Systems 5301 Bolsa Service: Fuel 80/87 Size: 50' diameter Ownership: Douglas Aircraft Use: Private Elevation: Elevated Huntington Beach Meadowlark Helipad 5141 Warner Avenue Gas, oil, tie down, Service: charter, sales Size. Turner Welding, Inc. Ownership: Use: Ground level Elevation: Huntington Beach Signal "Emmy" Helistop 1at 33/40 long 118/03 Fuel, emergency Service: 40' x 40' Size: Ownership: Signal Oil Company Private Use: Elevation: 90' above sea on offshore drilling rig Huntington Beach

Signal "Huntington Beach" Heliport lat 33/41 long 118/02 Service: Fuel & repairs Size: 100' x 100' Ownership: Signal Oil Company Use: Private Elevation: Ground level

#### CALIFORNIA - continued

Huntington Beach Platform "Eva" Heliport lat 33/40 long 118/4 Service: Fuel Size: 28' x 28' Ownership: Private Use: Private Elevation: Ground level

Imperial Imperial County Heliport Service: Fuel 100/130 Size: Ownership: Public Use: Public Elevation: Ground level

\*Imperial Beach
Imperial Beach Heliport
Service:
Size: 100' x 100'
Ownership: Municipal
Use: Commercial
Elevation: Ground level

\*Indio
Indio Commercial Hospital
Service:
Size:
Ownership: Indio Commercial
Hospital
Use: Emergency
Elevation:

Turner Welding, Inc. Inglewood Private, prior approval Rodeffer Industries #6 Heliport necessary, Unicom 122.8 lat 33/58 long 118/22 Ground level Service: Size: 50' x 50' Ownership: Rodeffer Industries Histop Use: Private 18/03 Elevation: Ground level

> Lafayette Lafayette Heliport Mt. Diablo Boulevard Service:

Size: 150' x 140' Ownership: Private Use: Commercial - SFO Elevation: Ground level

-15-

Laguna Hills Rossmoor Leisure World Service: Fuel 80/87 Size: 40' diameter Ownership: Rossmoor Corporation Use: Private Elevation: Ground level

#### LaJolla

Daystrom Systems Heliport Service: Size: 100' x 100' Ownership: Private Use: Private Elevation: Ground level

Lakewood

Lakewood Station Sheriffs Helistop lat 33/51 long 118/08 Service: Size: 50' x 50' Ownership: Public Use: Commercial - restricted Elevation: Ground level

#### \*LeMesa

Lake Murray Heliport lat Service: Size: 100' x 100' Ownership: Private Use: Private, owner's use only Elevation: Ground level

#### Lake Tahoe Lake Tahoe Heliport

lat 38/54 long 120/00
Service:
Size:
Ownership: Public
Use: Public
Elevation:

#### Lancaster

General Wm. J. Fox Helipad Service: Fuel 100/130 Size: Ownership: Public Use: Public Elevation: Ground level

#### CALIFORNIA - continued

LaPuente Service: Size: 3 acres Ownership: Private Use: Private Elevation: Ground level

La Verne Brachett Field Helipad Service: Size: Ownership: Public Use: Public Elevation: Ground level

Little River Mendocino County Heliport lat 39/16 long 123/45 Service: Fuel 100/130 Size: Ownership: Public Use: Public Elevation:

Livermore Livermore Municipal Heliport lat 37/42 long 121/49 Service: Fuel 100/130 Size: Ownership: Public Y Use: Public Elevation:

Loma Linda Loma Linda University Hospital 1 mi. S of the Tri-City Airport 1at 34/03 long 117/15 Service: Size: 100' x 100' Ownership: Loma Linda University Use: Private, emergency Elevation: Ground level

\*Long Beach Breakers Int'l Hotel Heliport 210 East Ocean Blvd. Service: None Size: 40' x 40' Ownership: Breakers Int'l Hotel Use: Private Elevation: Elevated

#### CALIFORNIA - continued Long Beach Douglas-Long Beach Heliport 5 mi. NE of City Service: Size: 45' x 41' Ownership: Private Use: Private Elevation: Ground level Long Beach Long Beach Municipal Heliport lat 33/46 long 118/12 Service: Size: 205' x 150' City of Long Beach Ownership: Private/Commercial Use: Elevation: Ground level Long Beach Long Beach Memorial Hospital Service: Size: 125' x 90' Ownership: Long Beach Memorial Hospital Private/emergency Use: Elevation: Ground level Long Beach Port Heliport Service: 75' x 75' Size: Ownership: Private Private Use: Elevation: Ground level Long Beach North American Rockwell Helistop 1at 33/46 long 118/12 Service: Size: Private Ownership: Private Use: Elevation: Long Beach Pierpoint Heliport lat 33/45 long 118/13 Service: 75' x 40' Size: Fisherman's Wharf of Ownership: Long Beach Use: Private/Commercial Elevation: Ground level

#### CALIFORNIA - continued

Los Angeles ABC-TV Heliport lat 34/06 long 118/17 Service: Size: 210' x 160' Ownership: ABC-TV Use: Private Elevation: Ground level \*Los Angeles Airport Imperial Building Heliport lat 33/55 long 118/23 Service: 40' x 40' Size: Ownership: Kilroy Messenger Company Use: Private Elevation: Elevated Los Angeles Ambassador Hotel Wilshire Blvd. at Kenmore Service: 54' x 54' Size: Ownership: Private Use: Helicabs, Inc. Elevation: Ground level Los Angeles 1318 N. Eastern Avenue Service: Size: 40' x 60' Ownership: County Use: Private Elevation: Ground level Los Angeles Atomics International Div. Heliport lat 34/14 long 118/35 Service: Size: 40' x 40' Ownership: Private Use: Private Elevation: Ground level Los Angeles Avnet Corporation Heliport LaCienega & Rodeo Road Service: Size: Ownership: Avnet Corp - Tenva Realth Corp. Use: Private Elevation: Ground level

Los Angeles Biltmore Hotel 6th & Olive Sts. Service: Size: 43' x 51½' Ownership: Private Use: Commercial/restricted Elevation: Elevated

Los Angeles California Federal Plaza Helipark 5670 Wilshire Blvd. Service: Size: 80' x 60' Ownership: Private Use: Private/Commercial

Elevation: Elevated Los Angeles Century City Helistop

10100 Santa Monica Boulevard Service: Size: 100' x 50' Ownership: Private Use: Commercial Elevation: Rooftop

Los Angeles

City National Bank Building Heliport Service: Size: 60' x 60' Ownership: Private Use: Commercial/restricted Elevation: Elevated

#### Los Angeles

Wilshire Blvd. and Harbor Freeway Service: Size: 35' x 62' Ownership: Private Use: Private Elevation: Elevated

#### Los Angeles

Children's Hospital Heliport Service: Size: 50' x 50' Ownership: Private Use: Emergency Elevation: Rooftop

#### CALIFORNIA - continued

Los Angeles City Hall Heliport 200 N. Spring Street Service: 50' x 50' Size: Ownership: City of Los Angeles Private Use: Elevation: Rooftop Los Angeles Coldwater Signal Office Heliport lat 34/08 long 118/24 Service: 40' diameter Size: Private Ownership: Commercial/restricted Use: Elevation: Ground level Los Angeles Department of Water & Power Heliport lat 34/03 long 118/00 Service: 65' x 65' Size: Water & Power Dept. Ownership: Private Use: Elevation: Rooftop Los Angeles Ducommon Metals 48th & Alameda Service: None Size: Helicabs, Inc. Ownership: Private Use: Elevation: Elevated Los Angeles Figueroa Helistop lat 34/03 long 118/15 Service: 140' x 125' Size Ownership: Private Use: Private Elevation: Ground level Los Angeles Fox Hills Heliport N of Pico Blvd. & W of Avenue of Stars Service: Size: 75' x 75' 20th Century Fox Films Ownership: Use: Private Elevation: Ground level

Los Angeles Goodyear Airship Facility & Heliport Service: Fuel 80/87 Size: Ownership: Private Use: Commercial/restricted

Elevation: Ground level Los Angeles EDC 2 Heliport 3210 Bonnie Hill Drive Service: Size: 25' x 25' turf and 25' x 25' elevated Ownership: Joseph H. Leaming Use: Private Elevation: Ground level & elevated

Los Angeles Hollywood Park Heliport 5858 Wilshire Boulevard Service: None Size: 150' x 200' Ownership: Private Use: Private Elevation: Ground level

Los Angeles ITT-Industrial Heliport lat 34/18 long l18/28 Service: None Size: 125' x 125' Ownership: Private Use: Private Elevation: Ground level

Los Angeles Kirkeby Center Building 10889 Wilshire Blvd. Service: None Size: 36' x 46' Ownership: Kirkeby Center Use: Commercial/restricted Elevation: Elevated

#### Los Angeles

Lee Tower Building Heliport 1at 34/03 long 118/24 Service: Size: 70' x 60' Ownership: Lee Tower Building Use: Private Elevation: Rooftop

#### CALIFORNIA - continued

Los Angeles Litton Industries Heliport Woodland Hills, 22 mi. NW of City Service: 100' diameter Size: Ownership: Private Use: Private Elevation: Ground level Los Angeles Los Angeles County Men's Detention 3/4 mi. NE of City Service: 48' x 48' Size: Ownership: County of Los Angeles Commercial/restricted Use: Elevation: Rooftop Los Angeles Los Angeles International Airport-Heliport Service: Size: Ownership: Public Use: Public Elevation: Ground level Los Angeles Marquardt-Van Nuys Heliport lat 34/13 long 118/03 Service: 40' diameter Size: Ownership: Private Commercial/restricted Use: Elevation: Ground level Los Angeles Mountain Patrol Heliport #2 lat 34/07 long 118/29 Service: None 100' x 100' Size: Ownership: City Fire Department Use: Elevation: Elevated Los Angeles Occidental Helistop 12th & Olive Streets Service: 36' x 36' Size: Ownership: Occidental Life Insurance Company of Calif. Private Use: Elevation: Rooftop

-19-

Los Angeles Pacific Electric Building Heliport 6th and Main Streets Service: Size: 20' x 20' Ownership: Private Use: Commercial/restricted Elevation: Elevated \*Los Angeles

Playboy Hotel Heliport lat 34/05 long 118/22 Service: Size: Ownership: Use: Elevation: Rooftop

Los Angeles Post Office Terminal Platform lat 34/03 long 118/14 Service: Size: 405' x 118' Ownership: U.S. Post Office Dept. Use: Private Elevation: Ground level

Los Angeles Rexall Drug & Chemical Company 8408 Beverly Blvd. 7 mi. W of City Service: Size: 21' x 42' Ownership: Private Use: Commercial/restricted Elevation: Elevated

Los Angeles Ryker Helistop Northridge Service: None Size: 20' x 20' Ownership: Ryker Laboratory Use: Commercial/restricted Elevation: Ground level

#### Los Angeles

Rocketdyne Division Heliport #1 Service: Size: 75' diameter Ownership: Private Use: Private Elevation: Ground level

#### CALIFORNIA - continued

Los Angeles Rocketdyne Division Heliport #2 Service: Size: 50' x 50' Private Ownership: Private Use: Elevation: Ground level Los Angeles Rocketdyne Division Heliport #3 Service: 40' x 40' Size: Ownership: Private Private Use: Elevation: Ground level Los Angeles Sheriff's Headquarters Heliport h mi. NW of City Fuel 80/87, 100/130 Service: 50' x 50' Size: Ownership: Government Government, available Use: to general aviation helicopters in emerge Ground level Elevation: Los Angeles Shultz Heliport 3249 LaCienaga Blvd. Fuel 80/87, 100/115, Service: oil, repair 400' x 200' Size: Private Ownership: Use: Commercial/Public Elevation: Ground level Los Angeles Signal Oil and Gas Company Bldg. Service: Size: 62' x 35' Private Ownership: Commercial/Private Use: Elevation: Elevated Los Angeles Sunset Glendale Heliport Service: 100' x 70' Size: Ownership: Private Private/commercial Use: Elevation: Elevated

os Angeles ilshire Boulevard & Figueroa Street Size: 200 square feet Service: Size: 40' x 38' Ownership: Private Use: Commercial/restricted Elevation: Elevated Malibu os Angeles Inited California Bank Building Size: 40' x 150' at 34/04 long 118/17 Service: Size: 42' x 38' Elevation: Ground level Ownership: Private Use: Commercial/restricted Marineland Elevation: Elevated Service: Size: 300' x 100' Nuys Helipad Use: Trivate os Angeles Yan Nuys Helipad Use: Private .5 mi. SW of City Elevation: Ground level 

 Service:
 Size:
 75' x 75'
 Maywood

 Ownership:
 Public
 Eastern Avenue & Bandine Blvd.

 Use:
 Los Angeles Airways
 Service:

 Elevation:
 Ground level
 Size:

 Ownership:
 Private

 Los Angeles /iking Industries Heliport Elevation: Ground level Service: Size: 100' diameter Ownership:PrivateService:Use:PrivateSize:100' x 100' Elevation: Ground level Los Angeles Western Avenue Heliport Western Ave. between Sunset Blvd. Merced & DeLongpre Ave. Merced Municipal Heliport & DeLongpre Ave. Service:Service:Fuel 100Size:75' x 75'Size:Ownership:20th Century FoxOwnership:PublicPublic Use: Commercial/restricted Use: Public Elevation: Ground level Elevation: Ground level Los Angeles Mill Valley Whiteman Heliport Marin County Heliport Service: Size: Ownership: Private Use: Private Elevation: Ground level

### ALIFORNIA - continued CALIFORNIA - continued

Lynnwood Ownership: Private Elevation: Ground level

Use: Los Angeles Airways, Inc.

3011 Malibu Canyon Road Service: Ownership: Hughes Aircraft Co. Use: Private

Ownership: Private Use: Los Angeles Airways, Inc.

> Menlo Park Ownership: Lane Publishing Company Use: Private Elevation: Ground level

> > Service: Fuel 100/130

Service: Size: 100' x 150' Ownership: County Use: Private/commercial SFO Use: Elevation: Ground level

Monrovia Monrovia Heliport South of Huntington Drive between Falling Leaf Ave. and Sawpit Wash Service: Size: 220' x 100' Ownership: Los Angeles Airways Use: Commercial/restricted Elevation: Ground level

#### Monrovia

Hotel Americana Heliport Service: Size: Ownership: Hotel Americana Use: Private Elevation: Rooftop

#### Montebello

Arciero Brothers Heliport 1 mi. E of City Service: Size: 75' x 75' Ownership: Arciero Brothers Use: Commercial/restricted Elevation: Ground level

#### Monte Rio

Tri	County Copt	ers Heliport
	Service:	Fuel 80/87, 100/130
	Size:	100' x 100'
	Ownership:	Private
	Use:	Commercial - public
	Elevation:	Ground level

### Nevada City

Nevada County H	eliport
Jackson Lake	
Service:	Fuel 100 octane
Size:	150' x 200'
Ownership:	Private
Use:	Commercial/restricted
Elevation:	Ground level

Newport Beach Hoag Memorial Hospital Coast Highway & Newport Blvd. Service: Size: Ownership: Hoag Memorial Hospital Use: Elevation: Ground level

#### CALIFORNIA - continued

Newport Beach Newporter Heliport Service: 200' x 400' Size: Private Ownership: Commercial/restricted Use: Ground level Elevation: Newport Beach Newporter Inn Lower parking lot None Service: 100' x 100' Size: Private Ownership: Public usage by Use: prior request Ground level Elevation: Newport Beach Hughes-Newport Heliport 1 mi. N of City Service: Size: 100' x 100' Hughes Aircraft Company Ownership: Use: Private Ground level Elevation: North Hollywood Laurel Canyon and Victory Blvd. Service: Size: Ownership: Los Angeles Airways Private Use: Elevation: Ground level \*Norwalk Service: Size: Ownership: City of Norwalk Use: Elevation: Ground level Novato The Lodge z mi. N of Marin County Airport Fuel 80/87, 100/130 Service: 60' x 150' Size: Private Ownership: Use: Private Elevation: Ground level

#### CALIFORNIA - continued Oakland Oceano Alameda Co. Parking Garage Heliport lat 37/48 long 122/16 Service: Size: Size: 100' x 136' Ownership: Public Use: Public Use: Elevation: Elevated Oceanside Oakland Edgewater Inn Helistop Hegenberger Rd. & Nimitz Freeway Service: Size: 125' diameter Size: Ownership: Private Use: Private/Commercial SFO Use: Elevation: Ground level Ontario Oakland El Dorado Heliport Service: Size: 32' diameter Size: Ownership: Private Use: Use: Private Elevation: Ground level Orange Oakland Oakland Municipal Heliport Size: 13th & Madison - Alcoa Park Garage Phone, extinguisher, Service: Use: lighting Size: 140' x 108' Ownership: Municipal Orosi Commercial/SFO Use: T Elevation: Elevated Oakland Metropolitan Oakland Int'l Airport lat 37/42 long 122/12 Service: 200' x 400' Size: Oxnard Public Ownership: Use: Commercial Elevation: Ground level Size: Oakland Terminal Helistop Use: 7th Street Service: 100' x 60' Size: Ownership: Railway Express Agency Use: Commercial/restricted Elevation: Ground level

#### CALIFORNIA - continued

Oceano County Helipad Service: Public Ownership: Public Ground level Elevation:

Tri-City Hospital Heliport 4002 Vista Way None Service: 40' x 40' Tri-City Hospital Ownership: Emergency Elevation: Ground level

Ontario International Airport Service: Airport Private Ownership: Los Angeles Airways Ground level Elevation:

The City Helistop Service: Ownership: Private Private Elevation: Ground level

Dawson Heliport	
Service:	
Size:	100' x 120'
Ownership:	Private
Use:	Private
Elevation:	Ground leve

St. John's Hospital Heliport 333 N. "F" Street Service: 42' x 42' Ownership: Private Private/Emergency Elevation: Elevated

Oxnard Ventura County Helipad Adjacent to FAA tower Maintenance, fuel Service: Size: 100' x 100' Ownership: Private, Condor Helicopters, Inc. Use: Commercial Elevation: Ground level Pacific Palisades Santa Ynez Inn Heliport 17310 Sunset Blvd. Service: Size: 45' x 94' Ownership: Private/Santa Ynez Inn Use: Commercial/Private Elevation: Ground level

Palm Desert Palm Desert Heliport Service: Size: Ownership: Private Use: Private Elevation: Ground level Palm Springs

Palm Springs Heliport Service: Size: Ownership: Public Use: Public Elevation: Ground level

Palm Springs Sky Haven Heliport Service: Size: 150' x 150' Ownership: Private Use: Private Elevation: Ground level

Palo Alto

Palo Alto Airport Near Muni Golf Course Service: Size: 150' diameter Ownership: County of Santa Clara Use: Commercial Elevation: Ground level

#### CALIFORNIA - continued

Palo Alto Hilleraircraft Heliport 1350 Willow Road Service: Fuel 80/87,90/91, 100/1 10 acres Size: Ownership: Hiller Aircraft Co. Use: Private/Commercial Elevation: Ground level Palo Alto San Mateo County Heliport Service: Size: Ownership: Public Use: Public Elevation: Ground level Palos Verdes Estates Restaurant Lawn at Marineland Service: None Size: Ownership: Marineland Private Use: Elevation: Ground level Palos Verdes Nortronics Heliport Crest Road 1 mi. W of Hawthorne Blvd. Service: Size: 100' x 100' Ownership: Nortronics Div, Northr Use: Private Elevation: Ground level Paramount Paramount I.C.A. Helistop Service: 60' x 60' Size: Ownership: Private Commercial/Private Use: Elevation: Ground level Pasadena Carrier Building Helistop lat 34/07 long 118/09 Service: Size: Ownership: Private Use: Private Elevation:

sadena royo Seco Building Heliport Job Heliport 7 E. Colorado Blvd. Service: None 25' x 30' Size: Ownership: Private Use: Private/restricted Elevation: Elevated Isadena lifornia Institute of Technology et Propulsion Laboratory ak Grove Drive & Arroyo Seco Wash Service: Size: 100' x 100' Ownership: Federal Use: Private Elevation: Ground level aso Robles 5 Radial Service: Lighted Size: 110' x 60' Ownership: Private Use: Private Elevation: Ground level nryn cennan Heliport mi. SE of City Pomona Heliport Service: lat 34/04 long 117/47 Ownership:PrivateService:Use:PrivateSize: Elevation: Ground level Elevation: enryn ingmont Heliport mi. SE of City Size: 400' x 200' Ownership:PrivateOwnership:PublicUse:PrivateUse:PublicElevation:Ground levelElevation:Ground level Ownership: Private lacerville lacerville Heliport Service: Fuel 100/130 and lower Size: Ownership: Public Use: Public Elevation: Ground level

#### CALIFORNIA - continued

Pomona 1 Mi. W of City Service: Size: 180' x 180' Ownership: R. E. Job Cement Contractor Use: Private Elevation: Ground level

#### Pomona

NIROP Pomona Helistop lat 34/03 long 117/47 Service: Size: Ownership: Naval Industrial Reserve Ordinance Plant Use: Private Elevation:

### Pomona 1301 E. Lexington Avenue Service: None Size: 8,100 square feet Ownership: Pascoe Steel Corp. Use: Private Elevation: Ground level

Pomona Ownership: Private Use: Private

Porterville Municipal Heliport on Porterville Airport Service: Fuel 100/130 Size:

Redding Mercy Hospital of Redding, Inc. Service: Size: 120' x 60' Ownership: Hospital Use: Emergency Elevation: Ground level

#### CALIFORNIA - continued Redding Redding Municipal Helistop lat 40/30 long 122/17 Service: Size: Ownership: Public Use: Private Elevation: Ground level Redding Redding Sky Ranch Heliport Service: Size: Ownership: Private Use: Private Elevation: Ground level Redlands Redlands Heliport lat 34/05 long 117/08 Service: Size: Ownership: Private Use: Private Elevation: Ground level Redondo Beach Finger Pier Heliport lat 33/54 long 118/23 Service: Size: Ownership: Private Use: Private Elevation: Ground level Redondo Beach Space Tech. Lab. Heliport lat 33/54 long 118/22 Service: None 125' x 125' Size: TRW Space Technology Labs Ownership: Use: Private Elevation: Ground level Redondo Beach Plush Horse Inn Heliport Service: Size:

Size: Ownership: Plush Horse Inn Use: Private Elevation: Elevated

#### CALIFORNIA - continued

Redondo Beach Redondo Marina Helistop Service: Size: Private Ownership: Private Use: Elevation: Ground level Rialto Morrow Field Helipad Service: Size: Ownership: Private Use: Private Elevation: Ground level Rialto Municipal Heliport lat 34/08 long 117/24 Fuel 100/130, 80/87 Service: 200' x 200' Size: Ownership: Municipal Public Use: Elevation: Ground level Richmond University of California Heliport Service: 50' diameter Size: Ownership: Public Public/restricted Use: Elevation: Ground level Riverside Riverside Heliport Fairmont Park Service: 525' x 130' Size: Ownership: Public Commercial/restricted Use: Elevation: Ground level Riverside Auga Masa Rd. & Crestmore 3 mi. N of City Service: Size: 54' diameter Ownership: E. L. Yeager Construc Use: Private Elevation: Ground level

Daorenteo	
Crocker-Citizen	s National Bank
Capitol Mall	
Service:	
Size:	250' x 117'
Ownership:	Private
Use:	Commercial/restricted
Elevation:	Elevated

#### \*Sacramento

Sacramento

Sacramento Municipal Utility District Private Heliport N. of S Street, W. of 59th Street Service:

Size:	100' x 100'
Ownership:	Sacramento Municipal
	Utility District
Use:	Private
Elevation:	Ground level

#### Sacramento

Sacramento Inn Hiliport lat 38/36 long 121/25 Service: Size: 100' x 100' Ownership: Rotorcraft Industries Use: Private Elevation: Ground level

#### Sacramento

 Sacramento Municipal Airport Helipad
 Service:

 Service:
 Gas, oil, mechanical,
 Size:

 flight instruction, sales
 Ownership: Public

 Size:
 80' x 80'
 Use:

 Ownership:
 Municipal
 Elevation:

 Use:
 Commercial/Rotorcraft Ind.
 Elevation:

#### Salinas

Salinas Municipal Heliport lat 36/40 long 121/36 Service: Fuel 100/130 Size: Ownership: Public Use: Public Elevation: Ground level

#### San Bernardino

San	Bernardino	County Heliport
695	E. Third St	reet
	Service:	Fuel, maintenance
	Size:	100' x 100'
	Ownership:	San Bernardino County
	Use:	Commercial/restricted
	Elevation:	Ground level
		- /

#### CALIFORNIA - continued

San Bernardino Nat'l Orange Show Heliport lat 34/05 long 117/17 Service: 400' x 200' Size: Ownership: Private Use: Commercial/restricted Elevation: Ground level San Carlos San Carlos Heliport lat 37/31 long 122/15 Service: Fuel 100/130 Size: Ownership: Public Use: Public Elevation: San Diego Bahia Hotel Mission Beach Service: Size: 75' x 75' Ownership: Private Use: Coast Rotors Co. Elevation: Ground level San Diego Brown Field Municipal lat 32/34 long 116/59 Service: Size: Use: Public Elevation: San Diego Catamaran Hotel Pacific Beach Service: Size: 75' x 75' Ownership: Private Use: Coast Rotors Co. Elevation: \*San Diego College Grove Shopping Center Service: Size: 100' x 100' Ownership: Private Private Use: Elevation: Ground level

-27-

San Diego Convair Astronautics 5001 Kearney Villa Rd. Service: 100' x 100' Size: Private Ownership: Private Use: Elevatio: Ground level San Diego Coronado Hotel 3681 Legett Drive Service: Size: 75' x 75' Ownership: Private Use: Coast Rotors Co. Elevation: Ground level San Diego Dynaero Inc. Helistop #1 1at 32/46 long 117/14 Service: Size: 100' x 100'

Ownership: Dynaero, Inc. Use: Private Elevation: Ground level

San Diego Fleet Anti-Air Warfare Training Center Service: 120' x 120' Size: Ownership: Federal Use: Private Elevation: Ground level

San Diego Crossmont Hospital Service: Size: 100' x 100' Crossmont Hospital Ownership: Emergency Use: Elevation: Ground level

San Diego San Diego General Dynamics/Astronautics Helistop Rancho Presidio Service: 2270 W. Camino Del Rio Size: 75' x 75' Service: Private 100' x 100' Ownership: Size: Ownership: Private Use: Private Elevation: Ground level Private Use:

San Diego Mission Village Shopping Center Grammercy & Ruffin Rds. Service:

CALIFORNIA - continued

Lindbergh Heliport

Ownership:

875 W. Camino Del Rio

Ownership:

Service:

Size:

Use:

Size:

Use:

Service:

Size:

Use:

San Diego

San Diego

100' x 100' Ownership: Private Private Elevation: Ground level

Public Public

100' x 120'

Private

Private

Elevation: Ground level

Elevation: Ground level

Mission Valley Inn Heliport

San Diego Montgomery Field Heliport Fuel 100/130 Service: Size: Ownership: Public Public Use: Elevation: Ground level

San Diego Perez Cove Marina lat 32/46 long 117/14 Service: Size: Ownership: Private Private Use: Elevation: Ground level

Elevation: Ground level

```
San Diego
San Diego-Gillespie Field Heliport
lat 32/46 long 116/58
    Service:
    Size: 50' x 50'
   Ownership: Public/County
    Use: Public/Commercial
    Elevation: Ground level
San Diego
San Diego S
Scripps Hospital T
Service: 1
Size: 100' x 100'
   Ownership: Scripps Hospital
Use: Emergency
   Elevation: Ground level
San Diego
Stardust Hotel
1210 W. Camino Del Rio 5
   Service:
Size: 100' x 100'
   Ownership: Private
Use: Private
   Elevation: Ground level
San Diego
Union Tribune Helistop
                               F
   Service:
Size:
             26' x 26'
   Ownership: Private
   Use: Commercial/restricted
   Elevation: Elevated
                             *S
San Dimas
Archibald Helistop
San Dimas
                            W
lat 34/06 long 117/48 E
   Service:
   Size:
   Ownership: Public
   Use: Public
   Elevation:
San Fernando
ITT Industrieal Products Division
   Service:
            125' x 125'
                            S
   Size:
   Ownership: Private
                              H
   Use: Private
   Elevation: Ground level
```

#### CALIFORNIA - continued

	Fernando		
San	Fernando Heliport		
	Fernando Road & Bradley Ave.		
	Service:	701 701	
	Size:	70' x 70'	
	Ownership:	City of Los Angeles Los Angeles Airways	
	Elevation:	Ground level	
	Fernando		
TMC	Magic Mountain Heliport		
	34/23 long 118/19		
	Service:		
	Size:	70' x 70'	
	Ownership:		
	Use:	Private	
	Elevation:	Ground level	
San	Francisco		
	Market Street Heliport		
	Service:	Charles and the second second	
	Size:	57' x 94'	
	Ownership:		
		Private	
		Ground level	
San	Francisco		
	y Building P	arking Lot	
	Service:	- ALING DOL	
	Size:	65' x 65'	
	Ownership:		
	Use:	Public/commercial	
	Elevation	Ground level	
San	Francisco		
orl	d Trade Cent	er Heliport	
of	Embarcadero	Freeway between Pier	
ind	the Ferry Bu	ilding	
	Service:		
	Size:	65' x 200' floating	
	Ownershin	barge Public Utilities	
	ownersnip:	Commission	
	Use:	Public	
		Ground level/barge	
100			
	Francisco		
all	of Justice	Building	
	Service:		
	Size:	Pedeus 1	
	Ownership:	rederal	

Use: Private Elevation: Elevated 1

San Francisco Heliport "B" - San Francisco Int'1 Airport, N end Rick Helicopters 1at 37/22 long 121/56 Gas, oil, maintenance 150' x 300' Service: Size: Ownership: Use: Commercial/Public Elevation: Ground level

San Francisco U. S. Public Health Service Hospital 15th Avenue & Lake Street Service: Size: 75' x 100' Ownership: Federal Use: Private

Elevation: Ground level

San Francisco Waters Helicopter Heliport Service: None 75' diameter Size: Ownership: Private Private Use: Elevation: Elevated

San Joaquin Valley Hydro Power Comples Upper Reaches San Joaquin River "Big Creek" Service: 200' x 200' Size: Ownership: Private Use: Private, public welcome Elevation: Ground level

San Jose Crocker-Anglo Heliport lat 37/21 long 121/54 Service: 91' x 240' Size: Ownership: Private Use: Private Elevation: Ground level

San Jose Hyatt House Heliport 1st Street and Bay Shore Highway Service: Size: Ownership: Use: Elevation: Ground level

#### CALIFORNIA - continued

San Jose San Jose Municipal Airport Heliport Service: Size: Taxiway Ownership: City Public/commercial Use: Elevation: Ground level

San Jose Reid-Hillview Heliport lat 37/20 long 121/49 Service: Size: Ownership: Public Use: Public Elevation:

San Juan Rancho Los Cerritos Helistop lat 33/31 long 117/39 Service: Size: 60' x 60' Ownership: Private Private Use: Elevation:

San Juan Capistrano San Clemente Helistop Service: 60' x 60' Size: Private Ownership: Private Use: Elevation: Ground level

San Juan Capistrano Capistrano Helipad lat 33/29 long 117/40 Service: Size: Ownership: Private Private Use: Elevation: Ground level

San Leandro Peterson Helistop 1at 37/43 long 122/09 Service: 75' x 40' Size: Private Ownership: Commercial/restricte Use: Elevation: Ground level

,3

j

1:

2 :

San Pedro Hacienda Motor Hotel Service: None Size: Ownership: Private Use: Private Elevation: Ground level San Pedro Matson Navigation Company Pier 198 Service: None Size: Ownership: Private Use: Private Elevation: Ground level San Rafael Francisco & Vellam Blvd. Service: None Size: 150' x 200' Ownership: Private Use: Private Elevation: Ground level Santa Ana Autonetics Heliport 3000 W. Warner Service: None Size: 50' x 50' Ownership: North American Rockwell Ownership: United Calif. Bank Use: Private Elevation: Ground level Santa Ana Avco Heliport Hemlock Way between Bristol & Baker Sts. Service: Size: 35' x 35' Ownership: AVCO Development Co., Inc. Use: Military Use: Private Elevation: Elevated

Santa Ana

Orange County Heliport Service: Fuel 100/130 Size: 100' x 100' co xco Size: 100' x 100' on ramp Ownership: County Use: Public Elevation: Ground level

#### CALIFORNIA - continued

Santa Ana Rexall Heliport 420 W. Central Service: None Size: 100' x 150' Ownership: Rexall Drug Co. Use: Private Elevation: Ground level

Santa Ana Rodeffer Heliport #4 Service: 50' x 50' Size: Ownership: Private Use: Private Elevation: Ground level

Santa Ana Grand Avenue & McFadden Street Service: 150' x 185' Size: Ownership: Southern Calif. Edison Use: Private Elevation: Ground level

Santa Ana United California Bank 1018 N. Main St. Service: Size: 40' x 40' Use: Commercial/restricted Elevation: Elevated

> Santa Ana 1141 SE Valencia Service: Approx. 360 acres Size: Ownership: U. S. Navy Elevation: Ground level

Santa Barbara Santa Barbara Municipal Helipad Service: Size: Public Ownership: Public Use: Elevation:

- Santa Clara AIM Heliport lat 37/22 long 121/57 Service: Size: Ownership: Public Use: Public Elevation:
- Santa Clara Viking Air Park lat 37/23 long 121/56 Service: Size: Ownership: Private Use: Private Elevation:

Santa Clara 1040 DiGiulio Avenue Service: Size: 50' x 50' Ownership: Agricultural Aviation Engineering Co. Use: Private Elevation: Ground level

Santa Clara United Technology Service: Size: 100' x 100' Ownership: City of Sunnyvale Use: Private/Commercial Elevation: Ground level

Santa Cruz Mountains Missile Test Center Service: Size: 50' x 50' Ownership: Lockheed Aircraft Corp. Use: Public Use: Private Elevation: Ground level

Santa Fe Springs La Mirada ICA Helistop lat 33/53 long 118/02 Service: Size: Ownership: Private Use: Private Elevation:

#### CALIFORNIA - continued

Santa Fe Springs Strecker Helistop lat 33/55 long 118/04 Service: 40' x 40' Size: Ownership: Private Use: Commercial/restri Elevation: Ground level

Santa Monica Service: Size: Ownership: Deauville Club Use: Private

Elevation: Ground level

Santa Monica Magic Copters Helistop lat 33/59 long 118/29 Service: Size: Ownership: Private Use: Private Elevation:

Santa Monica Santa Monica Hospital 1250 - 16th Street Service: 25' x 25' Size: Ownership: Private Use: Emergency Elevation: Elevated

Santa Monica Santa Monica Municipal Airport Service: Fuel & Maintenanc 200' x 200' Size: Ownership: Municipal Elevation: Ground level

Santa Monica 3800 Ocean Park Boulevard Service: Size: Plant Grounds Ownership: McDonnell Douglas Use: Private Elevation: Ground level

CALIFORNIA - continued Santa Rosa Santa Rosa Coddington lat 38/28 long 122/44 Service: Size: Ownership: Private Use: Private Elevation: Santa Rosa Sonoma County Heliport 1at 38/31 long 122/49 Service: Fuel 100/130 Size: Ownership: Public Use: Public Elevation: Santa Susana Ventura County Rocketdyne Division 3 mi. SE of City Service: Size: 75' x 75' Ownership: North American Aviation Elevation: Ground level Use: Private Elevation: Ground level San Ysidro San Ysidro Heliport lat 32/33 long 117/02 Service: Size: 75' x 75' Ownership: Private Use: Private Elevation: Ground level San Ysidro at U. S/Mexican Border Service: Size: 100' x 100' Ownership: Private Use: Private Elevation: Ground level Sausalito Command Heliport lat 37/53 long 122/31 Major/minor repairs Service: 30' x 20' and 100' x 20' Size: Ownership: Private Private Use: Elevation: Ground level

#### CALIFORNIA - continued

Sausalito Marin County Heliport 2 mi. NW of City Service: Fuel 100/130 & lower Size: 100' x 100' Ownership: County of Marin Use: Public, SFO Elevation: Ground level Sausalito Commodore Aviation Service: All services 200' x 200' Size: Ownership: Private Commercial Use: Elevation: Ground level Seal Beach North American Heliport lat 33/45 long 118/05 Service: 50' x 50' Size: Ownership: Private Private Use: Seal Beach North American Rockwell Service: None 115' x 115' Size: Ownership: Private Use: Private Elevation: Ground level Seal Beach Rossmoor Leisure World lat 33/46 long 118/05 Service: None Size: 125' x 125' Ownership: Rossmoor Corporation Private Use: Elevation: Ground level Shafter Shafter Kern County Heliport #14 Fuel 100/130 & lower Service: Size: Ownership: Public Public Use: Elevation: Ground level

CALIFORNIA - continued Shafter Stockton A & K Helicopters, Inc. Service: None 130' x 210' Size: Service: Ownership: Private Size: Use: Private Elevation: Use: Sonoma Sonoma Valley Airport Sunnyvale Service: Fuel & maintenance Spruance Heliport 100' x 100' Size: Ownership: Private Service: Private Use: Size: Elevation: Ground level Sonora Use: Sierra Hospital Service: Size: 50' x 50' Sunset Beach Ownership: Sierra Hospital Use: Emergency Elevation: Ground level Size: South Pasadena Carrier Building Helistop Service: None 36' x 36' Size: Sylmar Ownership: Private Commercial/restricted Use: Service: Elevation: Elevated Size: Stockton Use: Stockton Metropolitan lat 37/53 long 121/14 Service: Thousand Oaks Size: Rancho Coneio Ownership: Public Use: Public Size: Elevation: Stockton Pacific Gas Electric Heliport lat 37/59 long 121/17 Thousand Oaks Service: Size: Ownership: Private Size: Private Use: Elevation:

CALIFORNIA - continued

Stockton Field Municipal Airport He lat 37/53 long 121/14 Ownership: Public Elevation: Ground level

lat 37/23 long 122/00 150' circle Ownership: Int'l Science Cent Foundation San Francisco-Oak Elevation: Ground level

Sunset Beach Heliport Service: Fuel 100/130 Ownership: Private Use: Public Elevation: Ground level

San Fernando Rd. & Bledsoe Ownership: IT&T Private Elevation: Ground level

Service: Fuel 100/130 Ownership: Private Use: Public Elevation: Ground level

Science Center Helistop Service: None 40' x 40' Ownership: Private Use: Private Elevation: Ground level

# CALIFORNIA - continued orrance ittle Company of Mary Hospital Vacaville Heliport Service: None lat 38/20 long 122/10 75' x 75' Size: Little Company of Ownership: Use: Emergency Elevation: Ground level orrance lughes Helistop Van Nuys Airport Service: Size: 75' x 75' Ownership: Private Private Use: Elevation: Ground level orrance orrance Municipal Heliport at 33/48 long 118/20 Service: Fuel 91/96 7646 Hayvenhurst Size: Ownership: Public Public Use: Elevation: Ground level racy racy Municipal Heliport at 37/42 long 121/26 Service: Fuel 100/130 Size: Ownership: Public Public Use: Elevation: Ikiah Ikiah Municipal Helipad at 39/08 long 123/12 Service: Size: Ownership: Public Use: Public Elevation: Ipland able Heliport at 34/07 long 117/41 Service: Fuel 100/130 Size: Ownership: Private Private Use: Elevation: Ground level

#### CALIFORNIA - continued

Vacaville Service: Size: Mary Hospital Ownership: Private Use: Private Elevation:

> Van Nuys Otsego Street Service: Ownership: Use: Private

Size: 100' x 100' Los Angeles Airways Elevation: Ground level

Van Nuys Van Nuys Airport Service: Size:

100' x 400' Ownership: City of Los Angeles Use: Commercial - restricted use

Elevation: Ground level

Van Nuys Van Nuys Airport 8000 block on Woodley Avenue Service: Size: Ownership: Northrop Corporation -Radioplane Division Use: Private - owners use only Elevation: Ground level

Van Nuys Van Nuys Boulevard Service: Size: Use: Elevation: Ground level

Ownership: Chevrolet Division Plant Private

#### CALIFORNIA - continued

Vernon 2600 block W side of Indiana St. between 26th Street & Bandini Blvd. Service: 40' x 40' Size: Ownership: Morris P. Kirk & Son, Inc. Ownership: Public Use: Private Elevation: Ground level

# Visalia

Municipal Heliport Service: Fuel 100/130 Size: Ownership: Public Public Use: Elevation: Ground level

# Watsonville

Alta Vista Heliport lat 36/58 long 121/52 Service: Fuel 100/130, 91/96 Center of downtown Boulder 100' x 100' Size: Ownership: Private Commercial/restricted Use: Elevation: Ground level

# Whittier

West Slauson Ave. at Soreson Avenue Service: 160' x 400' Size: Ownership: Public Los Angeles Airways Use: Elevation: Ground level

# Wilmington

Matson Dock Service: Size: Matson Dock Ownership: Commercial Use: Elevation: Ground level

#### COLORADO

Aspen Aspen Valley Hospital Service: 80' x 120' Size: Aspen Valley Hospital Ownership: Use: Emergency Elevation: Ground level

# COLORADO - continued Aurora Highway Department Heliport lat 39/44 long 104/46 Service: Size: Use: Public Elevation: Boulder

Boulder Municipal Heliport lat 40/02 long 105/14 Service: Size: Ownership: Public Use: Public Elevation: Ground level

#### Boulder

Colorado Insurance Group Bldg. Service: Size: 25' x 30' Ownership: Colorado Insurance Gr Use: Private Elevation: Elevated

Broomfield Jefferson County Heliport Service: Fuel 100/130 & lower Size: Ownership: Public Use: Public Elevation: Ground level

# Brush

Brush Heliport Service: Fuel 100/130 & lower 220' x 150' Size: Ownership: Private Use: Public Elevation: Ground level

#### Colorado Springs Colorado Springs Airport Service: Size: 1000' x 1500' Ownership: Municipal Use: Commercial Elevation: Ground level

# COLORADO - continued

Colorado Springs 
 Ramada Inn Heliport
 Giendale

 lat 38/53 long 104/50
 Cherry Creek Inn

 Service:
 lat 39/42 long 104/56

 Size:
 Service: None

 Ownership:
 Private
 Use: Elevation: Ground level Denver 
 Capri Heliport
 Glenwood Springs

 Lat 39/51 long 104/59
 Glenwood Springs Heliport

 Service:
 lat 39/53 long 107/20

 Size:
 Service: None

 Ownership:
 Private

 Use:
 Ownership:

 Elevation:
 Use:

 Commercial
 Denver Gates Rubber Company Heliport Grand Junction 

 Service:
 None
 Walker Field

 Size:
 40' x 40'
 Service:

 Ownership:
 Gates Rubber Company
 Size:

 Use:
 Private
 Ownership:

 Elevation:
 Ground level
 Use:

 Elevation:
 Ground level
 Use:

 Sky Ranch Helipad Parker lat 39/46 long 104/45 Half Pint Ranch Service: lat 39/33 long 104/44 Size: Service: Size: Ownership: Private Use: Private Elevation: Denver 
 Stapelton Heliport
 Rifle

 Service:
 Garfield County Airport

 Size:
 150' x 300'

 Service:
 Fuel &
 Ownership: Municipal Use: Commercial Elevation: Ground level

#### COLORADO - continued

Colorado SpringsDurangoService:2 mi. S of DurangoSize:30' x 200'Service:Fuel 100/130, repairsOwnership:PrivateSize:500' x 500' Ownership:PrivateSize:500' x 500'Use:CommercialOwnership:Sky Choppers, Inc.Elevation:Ground levelUse:Commercial Elevation: Ground level

> Glendale Ownership: Private Use: Private Elevation: Ground level

Elevation: Ground level

Service: Size: 120' diameter Ownership: Half Pint Ranch Use: Private Elevation: Ground level

Service: Fuel & shop Size: Helimat & surfaced runway Ownership: County/Municipal Use: Private/Commercial Elevation: Ground level

# CONNECTICUT

CONNECTICUT - continued

Bloomfield East Hartford Kaman Heliport Rentschler Heliport Old Windsor Road lat 41/45 long 72/37 Service: Fuel 100/130 Service: Size: 3000' x 1000' Size: Ownership: Kaman Aircraft Corporation Ownership: Private Private Use: Private/prior permission Use: Elevation: Ground level

# Bridgeport

Bridgeport Municipal Heliport lat 41/09 long 73/07 Service: 80' diameter Size: Ownership: Private lise · Private Elevation: Ground level

# Bridgeport

Sikorsky Heliport lat 41/10 long 73/12 Service: Fuel 91, 115/145 Size: 300' x 200' Ownership: Sikorsky Aircraft Div. Commercial Use: Elevation: Ground level

#### Bridgeport

Bridgeport Heliport-Airport lat 41/00 long 73/00 Service: Size: 80' Ownership: Private Private Use: Elevation: Ground level

#### Chester

Chester Airport Heliport Service: Fuel 80/100, storage 2200' x 50' Size: Ownership: Private Private/commercial Use: Elevation: Ground level

#### Derby

Beard's Heliport lat 41/19 long 73/05 Service: 150' x 150' Size: Ownership: B. N. Beard Company Private Use: Elevation: Ground level

Elevation: Ground level

Groton Trumbull Heliport-Airport lat 41/19 long 72/03 Service: Fuel 100/130 Size: Ownership: Public Use: Public Elevation: Ground level

#### Hamden Clark Heliport Service: Size: 168' x 250' W. J. Clark Co. Ownership: Private Use: Elevation: Ground level

Hamden Fairmont Heliport 7 mi. NE of New Haven Service: 74' x 100' Size: Ownership: Private Private Use: Elevation: Ground level

Hartford Brainard Field Heliport-Airport Fuel 100/130 & lowe Service: Size: Ownership: Public Use: Public Elevation: Ground level

Middlebury U. S. Time Corporation Heliport lat 41/33 long 73/05 Service: Size: 60' x 60' Ownership: U. S. Time Corp. Use: Private Elevation: Ground level

```
ONNECTICUT - continued
                                    CONNECTICUT - continued
                                    Norwalk
oosup
onnecticut Turnpike Heliport
                                    Norden Heliport
mi. W of City
                                         Service:
  Service:
                                         Size:
                                         Ownership: United Aircraft
  Size:
              1000' x 300'
                                         Use: Private
  Ownership:
              Private
  Use:
              Private
                                         Elevation: Ground level
  Elevation:
              Ground level
                                   *Norwich
                                    Norwich Heliport
ew Britain
                                     lat 41/33 long 72/06
omasso Heliport
                                         Service:
at 41/40 long 72/50
                                         Size:
  Service:
            Fuel 80
                                         Ownership: Norwich Community
  Size:
  Ownership:
              Private
                                         Use:
  Use:
              Private
                                         Elevation: Ground level
  Elevation:
                                     Old Saybrook
ew Haven
                                     Bond Heliport
weed/New Haven Heliport
                                     lat 41/18 long 72/22
  Service:
              All services
                                         Service: Fuel 100/130
  Size:
              300 acres, 200' x 200'
                                         Size:
              helipad
                                         Ownership: Bond Motors, Inc.
  Ownership:
              Tweed-New Haven Municipal
                                         Use: Private
              Airport
                                         Elevation: Ground level
  Use:
  Elevation: Ground level
                                     Southington
                                     Pratt & Whitney Heliport
ew London
                                     lat 41/35 long 72/54
tler Heliport
                                          Service: None
road & Colman Streets
                                          Size:
  Service:
                                          Ownership: United Aircraft
              40' x 40'
  Size:
  Ownership:
                                         Use:
              Butler Chevrolet Motors
                                         Elevation: Ground level
  Use:
              Private
  Elevation: Rooftop
                                     South Meriden
                                     Meriden Airport Heliport
orth Haven
                                          Service: Fuel 80 & 100, repair
ratt & Whitney Aircraft Heliport
                                          Size:
at 41/25 long 72/51
                                          Ownership: Municipal
  Service:
                                          Use:
  Size:
              80' x 80'
                                          Elevation: Ground level
  Ownership: United Aircraft
  Use:
              Private
                                     Stratford
  Elevation: Rooftop
                                     Sikorsky Helicopter Landing Area
                                     lat 41/15 long 73/06
orth Haven
                                          Service:
ackett Point Field Heliport
                                          Size:
at 41/23 long 72/52
  Service:
                                          Ownership: Sikorsky Aircraft Div.
  Size:
                                          Use: Commercial
  Ownership: Private
                                          Elevation: Ground level
  Use:
              Private
  Elevation:
                               -39-
```

60' x 60'

100' x 100'

Public

75' x 75'

125' diameter

Commercial

1500' x 105',

1350' x 105'

Fuel JP-4, JP-5, 115/145

Private

Development Corp.

# CONNECTICUT - continued

Wallingford Yale Motor Inn Heliport lat 41/30 long 72/48 Service: Size: 40' x 40' Ownership: Yale Motor Inn Use: Private/commercial Elevation: Ground level

Wethersfield State Highway Heliport 3 mi. S of Hartford Service: Size: 70' x 40' Ownership: State Use: Private

Windsor Locks Bradley Field Helipad-Airport Service: Size: 75' diameter Ownership: State Use: All Elevation: Ground level

Elevation: Ground level

Windsor Locks Hamilton Standard Heliport lat 41/55 long 71/45 Service: Size: 200' x 200' Ownership: Private Use: Private Elevation: Ground level

#### DELAWARE

Wilmington Greater Wilmington Heliport 12th and Washington Streets Service: 40' x 40' Size: Ownership: Municipal Commercial Use: Elevation: Ground level Wilmington S & C Wilmington Helistop Service: Size: Ownership: Strawbridge & Clothier Private Use: Elevation:

# DELAWARE - continued

\*Wilmington Wilmington Medical Center Service: Size: Ownership: Wilminton Medical Center Use: Emergency Elevation: Ground level Wilmington Foot of East 7th Street Service: 100' x 100' Size: Ownership: Private Use: Commercial

# Elevation: Groun DISTRICT OF COLUMBIA

Washington Hospital Center W. of 1st St. & Michigan Ave., N. Service: Size: 100' x 100' Ownership: Hospital Use: Emergency Elevation: Ground level

Ground level

D. C. General Hospital 19th & Massachusetts, S. E. Service: Size: 100' square turf Ownership: Municipal Use: Emergency Elevation: Ground level

Bolling Air Force Báse Service: Size: Ownership: Federal Use: Federal Elevation: Ground level

Curtis Heliport 2041 Nichols Avenue, S. W. Service: None Size: 28' x 28' Ownership: Curtis Brothers, In Use: Private Elevation: Elevated

# DISTRICT OF COLUMBIA - continued FLORIDA Freezer Food Corp. HeliportBoca Raton5455 3rd Street, N. E.Boca Raton Public Helipad Service: 100' x 100' Size: Ownership: Ron Freeman Private Use: Elevation: Ground level The White House 1600 Pennsylvania Avenue Broward County Holy Cross Hospital South lawn Service: Service: Size: Ownership: Federal Government Use: Government Elevation: Ground level Wilson Line Heliport Top deck of excursion boat at Pier 4, Cape Kennedy Wilson Line Dock on Washington Channel Cape Kennedy Heliport Service: Size: 35' x 45' Ownership: Wilson Line of Washington Size: Use: Commercial Elevation: Elevated 2000 "L" Street, N. W. lat 38/54 long 77/02 Clearwater Service: Size: 142' x 109' Clearwater Airpark Ownership:PrivateService:Fuel 100/130, repairsUse:PublicSize:3000' Public Elevation: Rooftop FAA Building, FOB 10-A 800 Independence Avenue, S. W. lat 38/53 long 77/01 Service: Size: 160' x 60' 1at 28/21 long 80/41 Ownership: Federal Use: Private Elevation: Rooftop Walter Reed Army Medical Center 16th Street, N. W. Service: Size: Ownership: Government Use: Military Elevation: Ground level

lat 26/23 long 80/06 Service: Size: Ownership: Public Use: Public Elevation: Service: Size: 100' x 75' Ownership: Holy Cross Hospital Use: Emergency Elevation: Ground level lat 28/25 long 80/37 Service: None Size: 100' x 100' Ownership: Cape Kennedy Heli-Use: copter Airways, Inc. Commercial Elevation: Ground level Ownership: Public Public Use: Elevation: Ground level Cocoa Central Brevard Heliport Service: Fuel 100/130 Size: Ownership: Public Use: Public Elevation: Daytona Beach Municipal Heliport lat 29/11 long 81/03 Service: Fuel 80 Size: Ownership: Public Public Use:

Elevation:

Dundee Waverly Growers Co-op Heliport lat 27/59 long 81/35 Fuel 80 Service: Size: Ownership: Waverly Growers Use: Private Elevation: Ft. Lauderdale Pioneer City Heliport lat 26/04 long 80/20 Service: Fuel 100/130 Size: Ownership: Private Private Use: Elevation: Ft. Lauderdale Ft. Lauderdale-Hollywood Int'1 lat 26/04 long 80/09 Service: Size: Ownership: Public Use: Public Elevation: Ft. Lauderdale 17th Street Causeway Heliport Service: 100' x 100' Size: Ownership: Private Use: Private Elevation: Ground level Ft. Myers Lehigh Acres West Helipad lat 26/38 long 81/43 Service: Fuel 100/130 Size: Ownership: Private Use: Private Elevation: Ft. Pierce Sunrise lat 27/25 long 80/23 Service: Fuel 100/130 Size: Ownership: Private Private Use: Elevation:

#### FLORIDA - continued

Hilliard Hilliard FAA Heliport lat 30/42 long 81/54 Service: Size: Ownership: Public Public Use: Elevation: Hollywood North Perry Helipad lat 26/00 long 80/15 Fuel 100/130 Service: Size: Ownership: Public Public Use: Elevation: Indiantown Circle T Ranch Heliport lat 27/03 long 80/28 Fuel 100/130 Service: Size: Ownership: Private Private Use: Elevation: Keystone Heights Keystone Heliport Airpark lat 29/50 long 82/03 Service: Size: Public Ownership: Use: Public Elevation: Kissimmee Kissimmee Municipal Heliport 2 mi. W of City Service: Fuel 100/130 & lower Size: Ownership: Public Public Use: Elevation: Ground level Lake City Flying T Ranch Airport On Highway 41, 9 mi. S of Lake City Service: Fuel 80/87, maintenan 200' x 2400' runway Size: Ownership: Thompson Helicopters Private/Commercial Use: Elevation: Ground level

Lake City Lake City Municipal Helipad Marathon Flight Strip Heliport Service: Size: Ownership: Public Use: Public Elevation: Ground level Lakeland Lakeland Downtown Heliport Service: 26' diameter Size: Ownership: Public Use: Public Elevation: Ground level Lakeland Lakeland Hospital Heliport Service: 40' x 40' Size: Ownership: Lakeland Hospital Use: Private/emergency Elevation: Ground level Lakeland Municipal Heliport lat 27/59 long 82/01 Service: Miami Size: Ownership: Public Use: Public Elevation: Lake Wales 2 mi. NE on State Rd. 17A lat 27/55 long 81/33 Miami Service: None D Size: 200' x 200' Ownership: Private Use: Agrotors, Inc. Elevation: Ground level Lake Wales Municipal Helipad lat 27/53 long 81/37 Service: Fuel 100/130 Size: 50' Ownership: Public Use: Public Elevation: Ground level

# FLORIDA - continued

Marathon lat 24/43 long 81/03 Service: Size: Ownership: Public Use: Public Elevation:

#### Miami

Baptist Hospital Heliport 8900 N. Kendal Drive Service: 100' x 100' Size: Ownership: Baptist Hospital Use: Emergency Elevation: Ground level

# Miami

City	of Miami He	liport
1050	McArthur Ca	useway
	Service:	Fuel 91/100
	Size:	250' x 250'
	Ownership:	Public
	Use:	Commercial
	Elevation:	Ground level

Crescent Airways	Heliport
Service:	
Size:	100' x 150'
Ownership:	Private
Use:	Private
Elevation:	Ground level

Doral Country Cl	ub
Service:	None
Size:	50' x 50'
Ownership:	Private
Use:	Private
Elevation:	Ground level

#### Miami

Gulf	American Bu	ilding
	Service:	None
	Size:	80' x 80'
	Ownership:	Private
	Use:	Private
	Elevation:	Ground level

Miami Jackson Memorial Hospital Heliport Doral Beach Hotel Heliport 1700 N.W. 10th Avenue Service: 75' x 100' Size: Ownership: Jackson Memorial Hospital Use: Use: Emergency Elevation: Ground level

#### Miami

Mercy Hospital Heliport 3663 S. Miami Avenue Service: 100' x 100' Size: Ownership: Mercy Hospital Use: Emergency Elevation: Ground level

# Miami

Miami International Airport Heliport 36 Street Terminal Service: All services 75' circle Size: Ownership: Federal Use: Commercial Elevation: Ground level

#### Miami

Miami Municipal Heliport lat 25/47 long 80/11 Service: Repair, charter 250' x 250' Size: Ownership: Use: Private/commercial Elevation: Ground level

# Miami

Opa Locka Airport Heliport Service: All services Size: Ownership: Federal Private Use: Elevation: Ground level

# Miami

Style Mart Building N.W. 17th Street & Miami Ct. Service: Size: Ownership: Private Commercial Use: Elevation: Rooftop

# FLORIDA - continued

Miami Beach Service: 21' x 28' Size: Ownership: Doral Beach Hotel Private Elevation: Ground level

Miami Beach Emergency Heliport lat 25/49 long 80/09 Service: Size: Ownership: Private Use: Private Elevation:

Miami Beach Mt. Sinai Hospital Service: None Size: 50' x 50' Ownership: Private Hospital/emergency Use: Elevation: Ground level

Miami Beach St. Francis Hospital Heliport 250 W. 63rd Street Service: 75' diameter Size: Ownership: St. Francis Hospit Hospital/emergency Use: Elevation: Ground level

North Miami Beach Motel Row Heliport lat 25/57 long 80/07 Service: Charter, sightseei 100' x 100' Size: Ownership: Use: Private Elevation: Ground level

North Miami Beach Osteopathic General Hospital 1786 N.E. 163rd Street Service: Size: 100' x 100' Ownership: Osteopathic Genera Use: Emergency Elevation: Ground level

Orlando Herndon Heliport lat 28/55 long 81/20 Service: Fuel 80/89, repairs Size: Ownership: Private Use: Commercial Elevation: Ground level

#### Pensacola

Municipal Hagler Heliport Service: Fuel 100/130 and the second s Size: Ownership: Public Use: Public Elevation: Ground level

St. Petersburg Albert Whitted Airport Heliport Service: Size: 100' x 100' Ownership: City Use: Commercial Elevation: Ground level

Service: Size: Ownership: Private Use: Private Elevation:

St. Petersburg St. Petersburg-Clearwater Int'1 lat 27/54 long 82/41 Service: Size: Ownership: Public Use: Public Elevation:

St. Petersburg Pinellas County Outrigger Inn 6800 34th St., South Service: Size: 100' x 100' Ownership: Private Use: Private Elevation: Ground level

# FLORIDA - continued FLORIDA - continued

St. Petersburg Beach at City Hall Service: Size: Ownership: Use: Private Elevation: Elevated Stuart 1170 E. Ocean Blvd. Services: Size: 100' x 100' Ownership: Private Use: Burn Brae, Inc. Elevation: Ground level Tallahassee Municipal Heliport lat 30/24 long 84/21 Service: Size: Ownership: Public Use: Public Elevation: St. PetersburgTampaSheraton Inn HeliportBusch Gardens Heliportlat 29/42 long 82/41lat 28/02 long 80/25 Service: Size: Ownership: Private Use: Elevation: Tampa Tampa International Heliport Service: Size: Ownership: Public Use: Public Elevation: Ground level Tampa Al Lopez Ball Park Service: None Size: 100' x 100' Ownership: Use: Commercial Elevation: Ground level

#### Tampa 2.6 mi. N of Peter O. Knight Airport Service: 200' x 400' Size: Hillsborough County Ownership: Aviation Authority Use: Public Elevation: Ground level

#### Waverly

Waverly Growers Cooperative Fuel 80 Service: 300' x 600', 20' x 20' Size: Ownership: Private Use: Elevation: Ground level

West Palm Beach Palm Beach County Park Helipad In front of Chamber of Commerce Bldg., shore of Lake Worth Service: Size: Ownership: Municipal Use:

Elevation: Ground level

# Zephyrhills

Municipal Heliport lat 28/14 long 82/10 Service: Fuel 100/130 Size: Public Ownership: Use: Public Elevation:

# GEORGIA

Atlanta Dekalb County Peachtree Airport Service: All services Size: Ownership: Public Public Use: Elevation: Ground level

# Atlanta

The Coca Cola Company North Avenue & marietta Street Service: Size: Ownership: Private Use: Private Elevation: Elevated

### GEORGIA - continued

Atlanta Citizens and Southern Nat'l Bank Mitchell Street Office Service: None 50' x 50' Size: Ownership: Citizens & Southern National Bank Private Use: Elevation: Elevated \*Atlanta Citizens & Southern Nat'l Bank North Avenue Branch Waverly Growers Co-op North Avenue & W. Peachtree Streets Service: None 50' diameter Size: Ownership: Citizens & Southern National Bank Use: Private Elevation: Elevated Austell The Austell Bank Service: None Size: 20' x 20' Ownership: The Austell Bank Private Use: Elevation: Elevated Columbus Muscogee County Heliport lat 32/31 long 84/56 Service: Size: Ownership: Public Public Use: Elevation: Cordele Georgia Helicopters Heliport Service: 0il, Fuel 100 Size: 1 acre Ownership: Private/commercial Use: Elevation: Ground level Decatur Citizens & Southern Nat'l Bank Emory Branch 1237 Clairmont Road Service: None 20' x 20' Size: Ownership: Citizens & Southern Private Use: Elevation: Elevated

#### EORGIA - continued

ast Point	
outh Fulton Ho	spital
leveland Avenu	e
Service:	
Size:	70' x 50'
Ownership:	Private
Use:	Emergency
Elevation:	Ground level

#### lacon

Peyton Anderson Heliport at 32/50 long 83/37 Service: None Size: 25' x 25' Ownership: Peyton Anderson Use: Private Elevation: Elevated

#### lacon

tacon Telegraph News Heliport
0 mi. from Macon Municipal Airport
Service:
Size:
Ownership: The Macon Telegraph
Use: Private
Elevation: Rooftop

# farietta

.ockheed Aircraft Corporation Service: All services Size: Ramp Ownership: Lockheed Aircraft Use: Private Elevation: Ground level

larietta

Parkair Helipad at 33/58 long 84/24 Service: Size: Ownership: Private Use: Private Elevation:

#### Sandy Springs

National Bank of Sandy Springs 5075 Roswell Road, N. E. Service: None Size: 20' x 20' Ownership: National Bank of Sandy Springs Use: Private Elevation: Elevated

# GEORGIA - continued

\*Savannah

Citizens & Southern Parking Garage Liberty at Whitaker Streets Service: None Size: 40' x 50' Ownership: Citizens & Southern National Bank Use: Private Elevation: Elevated

#### Savannah

Memorial Hospital Heliport Service: None Size: 30' x 30' Ownership: Public Use: Emergency Elevation: Ground level

#### Savannah

Rollings Heliport lat 32/04 long 81/06 Service: Size: Ownership: Private Use: Private Elevation:

# Savannah

Travis Field Heliport lat 32/07 long 81/11 Service: All services Size: Ownership: Public Use: Public Elevation: Ground level

Tifton Henry Meyers Heliport Service: Fuel, maintenance Size: Ownership: Public Use: Public Elevation: Ground level

# HAWAII

Honolulu Honolulu International Airport Heliport Service: Fuel 80 Size: 100' x 100' Ownership: State Use: Public Elevation: Ground level

-47-

# HAWAII - continued

\*Kauai, Haena Service: Size: Ownership: Private Commercial Use: Elevation: Ground level

\*Kauai, Kokee Service: Size: Ownership: Private IIse . Elevation:

Commercial

#### Maui

Kahului Airport Heliport Fuel 100/130, main-Service: tenance 100' x 100' Size: Ownership: Private Use: Commercial Elevation: Ground level

# IDAHO

Boise Boise Air Terminal Heliport lat 43/33 long 116/13 Service: Size: Ownership: Public Use: Elevation: Ground level

Boise Gem Airport Heliport Strawberry Glenn Road Fuel 80/87, 100/130, Service: maintenance 2500' x 200' Size: Ownership: Private Commercial Use: Elevation: Ground level

# Boise Stone Helipad lat 43/40 long 116/17 Service: Fuel 100/130 Size: Ownership: Private Use: Elevation:

# IDAHO - continued

Boise National Forest Service: Size: Ownership: Forest Service Use: Private Elevation: Note: 19 heliports & 81 helistops for Forest Service use - available for public use by permission only Burley Bureau of Land Management Heliport Service: None 50' diameter Size: Ownership: Bureau of Land Management Use: Private Elevation: Ground level Challis Challis Heliport lat 44/31 long 114/13 Service: Size: Ownership: Public Use: Public Elevation: Ground level Challis National Forest Six Helistops Service: None Size: 50' diameter Ownership: Forest Service Use: Private Elevation: Ground level Elk River Elk River Municipal Heliport lat 46/47 long 116/10 Service: Fuel 100/130 Size: Ownership: Public Use:

Grangeville P. O. Box 202 Service: Size:

Use:

Elevation:

All services Multiple operation: Ownership: Private Commercial Elevation: Ground level

```
DAHO - continued
daho Falls
anning Field Helipad
at 43/31 long 112/04
 Service: None
Size:
 Ownership: Public
 Use: Public
  Elevation:
daho Falls
DS Emergency Heliport
at 43/30 long 112/02
  Service:
  Size: 40' x 40'
  Ownership: Private
  Use: Private
  Elevation: Ground level
Lewiston
Lewiston Nez Perce County
  Service: Fuel 80/87, 100/130
  Size:
  Ownership: City-County
  Use: Public
  Elevation:
Payette National Forest
28 helistops
  Service: None
  Size: 2 are 20' x 20'
         26 are 16' x 16'
  Ownership: Forest Service
  Use:
         Private
  Elevation: Ground level
Note: Available for public use by
permission only
Salmon
Bureau of Land Management Heliport
lat 45/10 long 113/53
  Service:
  Size:
  Ownership:
  Use:
  Elevation:
```

# IDARO - continued

Salmon National Forest 7 heliports 83 helistops Service: 7 are 90' diameter Size: 39 are 30' diameter 44 16' x 16' unimproved Ownership: Forest Service Use: Private Elevation: Ground level Twin Falls Joslin Field Heliport lat 42/28 long 114/20 Service: Size:

Ownership: Public Use: Elevation: Ground level

# ILLINOIS

# Indicates State Certificated #Abingdon Abingdon Milling & Cattle Feeding Co. Service: Fuel 100/130 30' x 50' Size: Arthur T. Wolford Ownership: Use: Private Elevation: Ground level #Addison George C. Snyder Heliport R. R. #1, Army Trail Road Service: 100' x 100' Size: Ownership: Private Use: Private Elevation: Ground level #Argonne Argonne National Laboratory 9700 S. Cass Avenue Service: None Size: 20' x 20' Ownership: Private Use: Private Elevation: Ground level Astoria Stevens Publishing Company Heliport NW of Astoria Service: Size: Ownership: Private Private Use: Elevation: Ground level Aurora Copley Memorial Hospital Service: 80' x 80' Size: Ownership: Hospital Use: Emergency Elevation: Ground level #Barrington Jewel Tea - Site #1 Service: Size: Ownership: Private Use: Private Elevation: Ground level

# ILLINOIS - continued

#Barrington	
Jewel Tea Company - Site #2	
Service:	
Size: 40' x 40'	
Ownership: Private	
Use: Helicopter	Airlitt
Elevation: Elevated	
#Bellwood	
Sauerman Brothers, Inc.	
620 South 28th Avenue	
Service: None	
Size: 110' x 190'	
Ownership: Private	
Use: Private	
Elevation: Ground leve	1
Bloomington	
St. Joseph's Hospital	
Service:	
Size: 80' x 80'	
Ownership: Hospital	
Use: Emergency	-
Elevation: Ground leve	
Carbondale/Murphsboro	
Southern Illinois Airport	
lat 37/47 long 89/15	
Service:	
Size:	
Ownership: Public	
Use: Public	
Elevation:	
Champaign	
University of Illinois	
Willard Airport Heliport	
lat 40/02 long 88/17	
Service:	
Size:	
Ownership: Public	
Use: Public	
Elevation:	
#Chicago	
Bell & Howell 7100 McCormick Road	
Service:	
Size: 300' x 100'	
Ownership: Private	
Use: Helicopter A	irlift
Elevation: Ground level	

# ILLINOIS - continued Chicago Chicago Fire Academy W. Taylor and S. Jefferson Service:

Dervice.	
Size:	100' x 100'
Ownership:	Municipal
Use:	Private
Elevation:	Elevated

# Chicago

Cook	County Hos	spital
1835	W. Harriso	on Street
	Service:	None
	Size:	
	Ownership:	Hospital
	Use:	Emergency
	Elevation:	Ground level

# Chicago

International Amphitheatre 4200 South Halstead Street Service: 200' x 100' Size: Ownership: Private Use: Helicopter Airlift

# Elevation: Elevated

Chicago Michael Reese Hospital Service: In share have a set of Size: Ownership: Use: Elevation:

# Chicago

Pal Waukee Heliport lat 42/07 long 87/54 Service: Size: Ownership: Private Use: Private Elevation:

# Chicago

Rose Packing Heliport Service: Size: Ownership: Rose Packing Co. Use: Private Elevation:

# ILLINOIS - continued

#Chicago W.G.N., Inc. Heliport 2501 W. Bradley Place Service: None Size: 100' x 100' Ownership: Private Use: Private Elevation: Ground level

# Clifton

Central Hospital Service: Size: 80' x 80' Ownership: Hospital Use: Emergency Elevation: Ground level

# #Clinton Route 10, East Service: Size: Ownership:

Use:

20' x 20' Chas. Todd Uniform Rental Service Co. Private Elevation: Ground level

#### #Columbia Quint/King Heliport lat 38/29 long 90/14 Service: Size: Ownership: Private Use: Private Elevation:

#Danville RFD #5 Watcha McCollum Service: Fue1 300' x 150' Size: Ownership: Private Use: Commercial Elevation: Ground level

#DuOuoin DuQuoin State Fairgrounds Service: Size: Ownership: Commercial Use: Elevation: Ground level

#Elmhurst City of Elmhurst Heliport Service: Size: 150' diameter Ownership: Municipal Commercial Use: Elevation: Ground level Fairbury Faribury Hospital Service: Size: 80' x 80' Ownership: Hospital Emergency Use: Elevation: Ground level #Franklin Park Motorola, Inc. 9401 W. Grand Avenue Service: Size: Ownership: Private Use: Commercial Elevation: Elevated Galena Northwestern Illinois Community Hospital Service: Size: 80' x 80' Ownership: Hospital Use: Emergency Elevation: Ground level Geneva Wheeler Park Heliport North First Street Service: Size: 200' diameter Ownership: Municipal Use: Private Elevation: Ground level

#### Harvard

Harvard Community Hospital Service: Size: 80' x 80' Ownership: Hospital Use: Emergency Elevation: Ground level

#### ILLINOIS - continued

Harvey Brasco Manufacturing Co. Service: 150' diameter Size: Ownership: Private Commercial Use: Elevation: Ground level #Harvey Mosquito Abatement District 155th and Dixie Highway Service: Size: 40' x 40' Ownership: Municipal Use: Private Elevation: Ground level Herrin 321 North 14th Street Service: Size: 20' x 20' Ownership: Chas. Todd Unifor Rental Service Co Use: Private Elevation: Elevated #Highland Park Service: Size: 200' diameter Ownership: Municipal Use: Private Elevation: Ground level Highland Park Old Elm Country Club Service: Size: 100' diameter Ownership: Private Use: Elevation: Ground level #Highland Park Villa Moderne Motel Skokie Road & Eden Expressway Service: Size: 100' x 100' Ownership: Private Use: Commercial Elevation: Ground level

Hoopston Hoopston Hospital Service: 80' x 80' Size: Ownership: Hospital Use: Emergency Elevation: Ground level Huntley Thor Power Tool Company Service: 200' x 200' Size: Ownership: Private Use: Elevation: Ground level #Jacksonville Medical Center Heliport 1440 W. Walnut Street Service: Size: Ownership: Private Use: Private Elevation: Ground level #Jacob Earl Frischkorn Service: Size: Ownership: Private Use: Private Elevation: Ground level #Joliet Joliet Metallurgic Labs 305 Republic Avenue Service: None Size: 20' x 20' Ownership: Private Use: Private/Emergency Elevation: Rooftop Joliet Joliet Municipal Airport Helipad lat 41/31 long 88/11 Service: Size: Ownership: Public Use: Public Elevation:

# ILLINOIS - continued

#Joliet St. Joseph's Hospital Heliport		
333 Madison Avenue Service:		
	Size:	80' x 80'
	Ownership:	
	Use:	Emergency
	Elevation:	Ground level
#Joli		
Silv	ver Cross Ho	spital
600	Walnut Stree	et
	Service:	
	Size:	30' x 30'
	Ownership:	Private
	Use:	Private/Emergency
	Elevation:	Rooftop
	akee	and makers of the other
Rive	erside Hospi	tal
	Service:	
	Size:	80' x 80'
	Ownership:	Hospital
	Use:	Emergency
	Elevation:	Ground level
#Kanl	kakee	the analysis should
St.	Mary's Hosp	ital
150	S. 5th Aven	ue
	Service:	Contraction of the second
	Size:	20' x 20'
	Ownership:	Private
	Use:	Private/Emergency
	Elevation:	Elevated
	anee	ALC: NEWS
Kewa	anee Public	Hospital
	Service:	
	Size:	80' x 80'
	Ownership:	Hospital
	Use:	Emergency
	Elevation:	Ground level
	xville	
		icultural Board
& Fa	air Assoc.	
	Service:	
	Size:	
	Ownership:	
	Use:	Commercial
	Elevation:	Ground level

#Lake Forest City of Lake Forest Service: None Size: 200' diameter Ownership: Municipal Use: Commercial Elevation: Ground level

- #Lake Forest City of Lake Forest 830 N. Waukegan Road Service: Size: 75' x 75' Ownership: Private Use: Restricted Elevation: Ground level
- #Lake Forest George Swift 356 Green Bay Road Service: Size: 700' x 1200' Ownership: Private Use: Elevation: Ground level

# #Lake Forest

Robert H. Wilson's Home 61 Stonegate Road Service: Size: 80' x 350' Ownership: Private Use: Elevation: Ground level

# Lemont

Argonne Heliport Service: Size: 20' x 20' Ownership: Use: Private Elevation: Ground level

### #Lemont

Katherine Nova Heliport Service: Size: 150' diameter Ownership: Private Use: Private Elevation: Ground level

# ILLINOIS - continued

#Lexington Corn Belt Helicopters 2 mi. - 340° Lexington Service: Size: Ownership: Use: Commercial Elevation: Ground level Libertyville Hauthorpe Melody Farms

Hawthorne Melody Farms Service: Size: 400' x 400' Ownership: Private Use: Elevation: Ground level

Lockport Lewis Lockport Helipad lat 41/36 long 88/05 Service: Size: Ownership: Private Use: Private Elevation: Ground level

Lombard Mitchell Field lat 40/56 long 88/03 Service: Fuel 100/130 Size: Ownership: Private Use: Private Elevation:

McHenry McHenry County Hospital Service: Size: 80' x 80' Ownership: Hospital Use: Emergency Elevation: Ground level

Macomb McDonough County Hospital Service: Size: 80' x 80' Ownership: Hospital Use: Emergency Elevation: Ground level

\*Naperville Edward Hospital Service: Size: Ownership: Hospital Use: Emergency Elevation: Ground level

# #New Lenox

Brown & Lambrecht Earthmovers, Inc. Near Gear Airport Service: Size: Ownership: Private Use: Private Elevation: Ground level

#### #Niles

A.B. Dick Company 5700 W. Touhy Avenue Service: Size: 320' x 160' Ownership: Private Use: Helicopter Airlift Elevation: Ground level

## #Niles

Motorola, Inc. Touhy Avenue Service: Size: 100' x 100' Ownership: Private Use: Elevation: Ground level

# Northbrook

Sky Harbor Helipad lat 42/09 long 87/51 Service: Size: Ownership: Private Use: Private Elevation:

#### #Northbrook

Underwriters Laboratories Service: Size: 200' x 400' Ownership: Private Use: Elevation: Ground level

# ILLINOIS - continued

#Oakbrook Illinois State Toll Highway Commiss Service: Size: Ownership: Private Use: Private Elevation: Ground level #Palatine Sellstrom Manufacturing Co. Highway 53 at U.S. 14 Service: 20' x 20' Size: Ownership: Private Use: Elevation: Ground level #Pana Pana Animal Hospital Heliport N.W. edge of Pana Service: Size: Ownership: Private Use: Private Elevation: Ground level #Park Forest Holly Heliport 80 North Street Service: None Size: 80' x 80' Ownership: Hollymatic Corp., Aviation Div. Use: Private Elevation: Ground level #Park Forest Village of Park Forest Heliport Village Planning Board Service: None Size: 40' x 40' Ownership: Private Use: Commercial Elevation: Ground level Paxton Paxton Community Hospital Service: 80' x 80' Size: Ownership: Hospital Emergency Use: Elevation: Ground level

```
ILLINOIS - continued
Peoria
Exposition Gardens, Inc.
Northmoor Road
   Service:
   Size:
   Ownership:
   Use: Commercial
   Elevation: Ground level
Peoria
Greater Peoria Helipad
lat 40/40 long 89/42
   Service:
   Size:
   Ownership: Public
   Use: Public
   Elevation: Ground level
Peoria
Peoria Journal Star
War Memorial Drive
   Service:
   Size:
            40' x 60'
   Ownership: Peoria Journal Star
   Use: Private
   Elevation: Elevated
Peoria
St. Francis Hospital
530 N.E. Glen Oak Ave.
   Service:
   Size:
             80' x 80'
   Ownership: Hospital
   Use: Emergency
   Elevation: Ground level
Ridgefield
R. W. Metzger
   Service:
            40' x 40'
   Size:
   Ownership: Private
   Use:
   Elevation: Ground level
Rockford
Atwood Vacuum Machine Company
1400 Eddy Ave.
   Service:
   Size:
   Ownership: Private
   Use:
             Private
   Elevation: Ground level
```

#Rockford
St. Anthony's Hospital
6666 E. State Street
Service:
Size: 80' x 80'
Ownership: Hospital
Use: Emergency
Elevation: Ground level

#Rockford
Rockford Memorial Hospital
2400 N. Rockford Avenue
Service:
Size: 80' x 80'
Ownership: Hospital
Use: Emergency
Elevation: Ground level

# #Rosemont

Flying Carpet Motor Inn Heliport 6465 N. Mannheim Rd.

Service:	None
Size:	52' x 50'
Ownership:	Private
Use:	Private
Elevation:	Elevated

### Sandwich Sandwich Community Hospital Service:

Size:	80' x 80'
Ownership:	Hospital
Use:	Emergency
Elevation:	Ground level

#Skokie International Minerals and Chemicals 5401 Old Orchard Road Service: Size: 20' circle Ownership: Private Use: Private Elevation: Elevated #Skokie

Marshall Field and Company Gulf Rd. & Skokie Blvd. Service: Size: Ownership: Private Use: Helicopter Airlift Elevation: Ground level

#Skokie Rand McNally 8255 N. Central Park Avenue Service: 40' x 40' Size: Ownership: Private Use: Private Elevation: Ground level Spring Valley St. Margarets Hospital Service: 80' x 80' Size: Ownership: Hospital Use: Emergency Elevation: Ground level #Springfield Department of Agriculture Division of State Fairs Service: None Size: 40' x 40' Ownership: State Use: Commercial Elevation: Ground level Sterling Community General Hospital Service: 80' x 80' Size: Ownership: Hospital Use: Emergency Elevation: Ground level \*Watseka Iroquois Hospital Service: Size: Ownership: Hospital Use: Emergency Elevation: Ground level #Wheeling Asplundh Tree Expert Co. 402 N. Milwaukee Ave. Service: Size: Ownership: Private Use: Private

Elevation: Ground level

ILLINOIS - continued

#Wheeling	
Ekco Containers	, Inc. Heliport
Hintz and Wheel	ing Roads
Service:	
Size:	50' x 100'
Ownership:	
Use:	Private
	Ground level
#Wheeling	
Mykroy Heliport	
Wheeling Indust	rial Center
1909 E. Dandee	Road
Service:	None
Sizor	100' × 100'
Ownership: Use:	Private
Use:	Private
Elevation:	Ground level
#Wheeling	
Wheeling Indust	rial Center Helipo
1040 South Noel	Avenue
Service:	
Size:	40' x 40'
Ownership:	Private
Use:	Private
Elevation:	Ground level
#Winnetka	
Village of Winn	etka
1380 Willow Roa	d
Service:	
Size:	600' x 200'
Ownership:	Municipal
Use:	Commercial
Elevation:	Ground level
#Indicates State	Certificated
INDIANA	
Bloomington	
Service:	None
Size:	100' x 300'
Ownership:	Ralph Rogers & Co
Use:	Private

Elevation:

Ground level

NDIANA - continued Bloomington ionroe County lat 39/08 long 86/37 Service: Size: Ownership: Public Use: Public Elevation: Elkhart Midway Airport Helipad 5515 South Main Street Service: Size: Ownership: Aero Enterprises, Inc. Use: Private/Commercial Elevation: Ground level Elwood Elwood Airport Helipad lat 40/15 long 85/50 Service: Size: Private Ownership: Use: Private Elevation: Evansville Dress Memorial Heliport lat 38/02 long 87/32 Service: Size: Ownership: Public Public Use: Elevation: Fort Wayne Smith Field Heliport lat 41/08 long 85/09 Fuel 100/130 Service: Size: Ownership: Public Use: Public Elevation: Garrett Shenk Heliport lat 41/18 long 85/10 Service: Size: Ownership: Private Use: Private Elevation:

#### INDIANA - continued

Gary Virginia Avenue, junction of Michigan, Cen. & Ind. Harbor RR Service: 150' diameter Size: Ownership: Gary Land Company Use: Commercial Elevation: Ground level Goshen Goshen Municipal Service: Fuel 100/130 Size: Ownership: Public Public Use: Elevation: Ground level Hammond Meade Electric Co. 1825 Summer St. Service: Size: 75' diameter Ownership: Private Use: Elevation: Ground level Huntingburg Huntingburg Heliport lat 38/15 long 86/57 Service: Size: Ownership: Public Public Use: Elevation: Indianapolis 30th Street & Post Road Service: 450' x 600' Size: Ownership: Private Private Use: Elevation: Ground level Indianapolis Indiana University Medical Center 1100 W. Michigan Street Service: 60' diameter Size: Ownership: Indiana University Private/Emergency Use: Elevation: Ground level

# INDIANA - continued

Indianapolis 1302 E. Washington St. Service: 140' x 180' Size: P. R. Mallory & Co. Ownership: Private Use: Elevation: Ground level \*Indianapolis Methodist Hospital of Indiana, Inc. Service: Size: 62' x 45' Ownership: Hospital Use: Emergency Elevation: Rooftop Indianapolis Turbocraft Heliport Roosevelt & Dearborn Service: Size: 74' x 200' Ownership: Indiana Gear Works Use: Private Elevation: Ground level La Porte La Porte Municipal Heliport Service: Size: Ownership: Public Use: Public Elevation: Elevated Michigan City Michigan City Municipal Heliport Fuel 100/130 Service: Size: Ownership: Private Public Use: Elevation: Elevated Mishawaka Mishawaka Tower Helipad Service: Size: Ownership: Private Use: Public Elevation: Elevated

# INDIANA - continued

Whiting 2900 New York Avenue Service: Size: Ownership: Park Ridge Use: Private Elevation: Ground level

Whiting Standard Oil Co. of Indiana 2530 Indianapolis Street Service: Size: 80' x 200' Ownership: Private Use: Elevation: Ground level

Whiting Union Tank Car Company 1450 - 129th Street Service: Size: 40' x 80' Ownership: Private Use: Elevation: Ground level

# IOWA

Cedar Rapids Cedar Rapids Municipal Heliport Service: Size: Ownership: Public Use: Public Elevation: Ground level

Cedar Rapids Welty Way Heliport Service: Fuel 100/130 Size: 50' x 50' Ownership: Private Use: Commercial Elevation: Ground level

Cedar Rapids Hawkeye Helicopters lat 41/53 long 91/42 Service: Charter, instructi Size: Ownership: Private Use: Commercial Elevation: Ground level

# IOWA - continued

#### Davenport

Davenport Municipal Helipad lat 41/36 long 90/36 Service: Size: Ownership: Public Use: Public Elevation:

#### Davenport

Gas & Electric Heliport lat 41/31 long 90/35 Service: Size: Ownership: Private Use: Private Elevation:

# Harlan

Harlan Municipal Heliport lat 41/35 long 95/20 Service: Fuel 100/130 Size: Ownership: Public Use: Public Elevation:

# Spencer

Spencer Municipal lat 43/10 long 95/11 Service: Size: Ownership: Public Use: Public Elevation:

# KANSAS

Kansas City Fairfax Municipal lat 39/09 long 94/36 Service: Size: Ownership: Public Use: Public Elevation:

# KANSAS - continued

Liberal Liberal Municipal Heliport Service: Fuel 100/130 Size: Ownership: Public Public Use: Elevation: Elevated Topeka Phillip Billard Municipal Heliport Service: Size: Ownership: Public Public Use: Elevation: Ground level Ulysses Ulysses Heliport lat 37/36 long 101/22 Service: Size: Ownership: Public Public Use: Elevation: Wichita Rawdon Field Heliport lat 37/42 long 97/13 Service: Size: Ownership: Public Use: Public Elevation: Woodruff

Schwarck Heliport lat 39/59 long 99/28 Service: Fuel 100/130 Size: 150' x 150' Ownership: Private Use: Private Elevation: Ground level

# KENTUCKY

Danville Goodall Heliport lat 37/35 long 84/46 Service: Fuel 100/130 Size. Ownership: Public Use: Public Elevation: Frankfort Capital City Heliport lat 38/10 long 84/50 Service: Size: Ownership: Public Use: Public Elevation: Lexington Judy Short Memorial Heliport Bluegrass Field S.E. Taxiway and sod area W. of S.E. end Runway 15-33 Service: Size: Standard Markers Ownership: County/City Use: Private/Commercial/ Military Elevation: Ground level Lexington Tree Haven Farm Helistop lat 38/05 long 84/24 Service: Fuel 100/130 300' x 200' Size: Ownership: Private Use: Private, visitors welcome Elevation: Ground level Lexington University of Kentucky Medical Center Service: None Size: Ownership: Private Use: Elevation: Elevated Louisville Bowman Field Heliport lat 38/13 long 85/40 Service: Size: Ownership: Public Public Use: Elevation:

### KENTUCKY - continued

Louisville Oakmore Farm Heliport lat 38/08 long 85/47 Fuel 100/130 Service: Size: Private Ownership: Private Use: Elevation: Ground level

Mayfield	
210 Tice Road Service:	
Size: Ownership:	20' x 20' Chas. Todd Uniform Rental Service Co.
Use: Elevation:	Private Ground level

#### LOUISIANA

Amelia Bayou Boeuf Heliport 6 mi. E of Morgan City None Service: 100' x 200' Size: Chevron Oil Company Ownership: Private Use: Elevation: Ground level

#### Amelia The Offshore Company Heliport 2 mi. S.Sw of Amelia Fuel 80/87 Service: 20' x 20' Size: The Offshore Company Ownership: Private Use: Ground level Elevation:

Baton Rouge Ryan Helipad Service: Size: Public Ownership: Public Use: Elevated Elevation:

Bayou Boeuf None Service: 1 acre Size: Sinclair Oil Co. Ownership: Private Use: Ground level Elevation:

-62-

Bayou Boeuf	
Service:	None
Size:	100' x 200'
Ownership:	The California Co.
Use:	Private
Elevation:	Ground level

Braithwaite Braithwaite Park Heliport lat 29/51 long 89/55 Service: Size: Ownership: Private Private Use: Elevation:

#### Cameron

Service:	None
Size:	3 acres
Ownership:	Continental Oil Co.
Use:	Commercial
Elevation:	Ground level

#### Cameron

mi. SE of Cam	eron
Service:	None
Size:	40' x 40'
Ownership: Use:	Petroleum Helicopters
	Commercial
Elevation:	Ground level
	Service: Size: Ownership: Use:

# Centerville

Bayou Sale Portable Heliport Platform 10 mi. SW of Centerville Service: None Size: Ownership: Private Private Use:

# Elevation: Ground level

# Dulac

1

# LOUISIANA - continued

# Empire

Service: None Size: Ownership: Use: Elevation: Ground level

100' x 200' The California Co. Private

### Empire

Service: None 100' x 100' Size: Ownership: Chevron Oil Company Private Use: Elevation: Ground level

# Galliano

4 mi. W of Golden Meadow Service: None 50' x 50' Size: Ownership: Lady of the Sea General Hospital Use: Emergency Elevation: Ground level

Grand Chenier Service: Size: Ownership: Use:

None 100' x 200' The California Co. Private Elevation: Ground level

Grand Chenier None Service: 1 acre Size: Ownership: Use: Elevation:

Tennessee Gas Private Ground level

Grand Isle Humble Heliport 1 mi. NE of Grand Isle Fuel 80/87, 91/96, Service: 100/130, major/minor repairs 150' x 150' Size: Ownership: Humble Oil Company Rotor-Aids, Inc. Use: Elevation: Ground level

Grand Isle Service: None 6 acres Size: Ownership: Continental Oil Co. Ilse: Private Elevation: Ground level

Grand Isle Freeport Heliport 5 mi. NE of Grand Isle Service: 200' x 100' Size. Ownership: Freeport Sulphur Co. Ilse: Private Elevation: Ground level

#### Harvey

Humble-Harvey Heliport Service: Size: 70' x 70' Humble Oil & Refining Ownership: Company Use: Private Elevation: Ground level

Houma

Municipal Heliport lat 29/34 long 90/40 Service: Fuel 100/130 Size . Ownership: Public Use: Public Elevation:

Intercoastal City Service: None Size: 1 acre Ownership: British American Oil Use: Commercial Elevation: Ground level

Intercoastal City Service: None Size: 1 acre Ownership: Union Oil Co. Use: Private Elevation: Ground level

Intercoastal City Service: None Size: 1 acre Ownership: Superior Oil Co. Use: Petroleum Helicopters Elevation: Ground level

# LOUISIANA - continued

Kaplan	
Kaplan Memorial	Hospital
Service:	None
Size:	50' x 50'
Ownership:	Kaplan Memorial Hosp
Use:	Emergency
Elevation:	Ground level

Lafavette Lafayette Heliport Municipal Airport Service: Repair, fuel Size: 2 acres Ownership: Parish of Lafavette Use: Commercial Elevation: Ground level

Lake Charles Lake Charles Memorial Hospital S of Town near McNeese State College Service: 600' x 400' Size: Ownership: Hospital Use: Emergency Elevation: Ground level Leeville

Calco Leeville Heliport lat 29/13 long 90/13 Service: Size: Ownership: Private Use: Private Elevation:

Leeville Gulf Leeville Heliport Fuel 80/87 Service: 80' x 60' Size: Ownership: Gulf Oil Company Use: Private Elevation: Ground level

Leeville Leeville Heliport 2 mi. S of Golden Meadows Service: Fuel 80 oct. Size: 100' x 150' Ownership: Private Use: Private Elevation: Ground level

Leeville Leeville Chevron Service: None Size: 100' x 300' Ownership: Chevron Oil Company Use: Private Elevation: Ground level

Marrero, Jefferson Parish West Jefferson General Hospital 4500 - 11th Street Service: Size: Ownership: West Jefferson General Hospital Use: Emergency

Elevation: Ground level

forgan City

Petroleum Helicopters Heliport Service: None Size: 2 acres Ownership: Petroleum Helicopters Use: Commercial Elevation: Ground level

lorgan City

obil HeliportService:Fuel 80/87Size:30' x 30'Ownership:Socony Mobil 0il Co.Use:PrivateElevation:Ground level

organ City alco Bayou Boeuf at 29/41 long 91/06 Service: Size: Ownership: Private Use: Private Elevation:

organ City, St. Mary Parish akewood Hospital Service: Size: 75' square Ownership: Lakewcod Hospital Use: Emergency Elevation: Ground level

# LOUISIANA - continued

New Iberia New Iberia Heliport lat 30/03 long 91/54 Service: Fuel 100/130 Size: Ownership: Public Use: Public Elevation:

\*New Orleans
225 Baronne Street Heliport
Service:
Size: 100' x 70'
Ownership: Private
Use: Petroleum Helicopters
Elevation: Elevated

New Orleans Alton Ochsner Foundation Hospital 1514 Jefferson Highway Service: Size: Ownership: Alton Ochsner Foundation Hospital Use: Emergency Elevation: Ground level

New Orleans Petroleum Helicopters Heliport Service: Size: 50' x 50' Ownership: Petroleum Helicopter Use: Private Elevation: Ground level

\*New Orleans International Trade Mart Heliport Service: None Size: 328' x 120' Ownership: International Trade Mart Use: Private Elevation: Elevated

New Orleans Michoud Heliport lat 30/02 long 89/54 Service: Size: Ownership: Private Use: Private Elevation:

New Orleans New Orleans Lakefront Heliport Service: Size: Ownership: Public Use: Public Elevation: Ground level

\*New Orleans
Plaza Towers Heliport
510 O'Keefe Avenue
Service:
Size: 82' x 100'
Ownership: Plaza Towers, Inc.
Use: Private
Elevation: Elevated

New Orleans Southern Baptist Hospital 2700 Napoleon Avenue Service: Size: 54' x 42' Ownership: Southern Baptist Hospital Use: Emergency Elevation: Elevated

Pecan Island Service: None Size: 1 acre Ownership: Private Use: Petroleum Helicopters Elevation: Ground level

Port Sulphur Plaquamines Parish Hospital Service: None Size: 80' x 80' Ownership: County Use: Emergency Elevation: Ground level

# Shreveport

Alamo Plaza Motel N. Market Street Service: Size: 150' x 300' Ownership: Private Use: Commercial Elevation: Elevated

#### LOUISIANA - continued

Shreveport Downtown Heliport lat 32/32 long 93/45 Service: Fuel 100/130 Size: Ownership: Public Use: Public Elevation:

Venice Service:

> Size: 100' x 300' Ownership: Chevron Oil Co. Use: Private Elevation: Ground level

# Venice

Continental Oil Company Service: None Size: 200' x 200' Ownership: Continental Oil Co. Use: Commercial Elevation: Ground level

00/07

None

Venice

Service:	Fuel 00/07
Size:	
Ownership:	Humble Oil Co.
Use:	Private
Elevation:	Ground level

#### Venice

1 mi. S of Venice Service: Fuel 80/87, 100/130 Size: 80' x 80' Ownership: The California Co. Use: Private Elevation: Ground level

# Vivian

Vivian Airstrip Heliport <sup>2</sup> mi. SW of Vivian Service: Gas, oil, repair Size: 300' x 2400' Ownership: Use: Commercial Elevation: Ground level

# Welsh

Welsh Heliport lat 30/15 long 92/50 Service: Fuel 100/130 Size: Ownership: Public Use: Public Elevation:

#### West Monroe

Service: None Size: Ownership: B. W. Biedenhorn Private Use: Elevation: Ground level

Note: In addition, approximately 100 oil rigs in the Gulf of Mexico are equipped with helistops.

# MAINE

Augusta Augusta Heliport August State Airport Runway Size: Ownership: State Commercial Use: Elevation: Ground level

# Bingham

Moscow Forestry Storehouse 1 mi. W of City Service: Fuel 100/130 75' diameter Size: Ownership: State Use: - Private Elevation: Ground level

#### Brooklin

Freethy Field Heliport Service: Size: 590' x 543' Ownership: Private lise: Private Elevation: Ground level

#### Chesuncook

Forestry District Headquarters Service: Fuel 100/130 Size: 100' x 100' Ownership: State Private lise: Elevation: Ground level

#### MAINE - continued

Cumberland Hazeltons Heliport Service: 400' diameter Size: Ownership: Private Public Use: Elevation: Ground level

Cupsuptic Rangeley Forestry District Headquarters Service: 100' x 100' Size: Ownership: State Use: Private Elevation: Ground level

Eustis Dead River Forestry District Headquarters Service: 100' x 100' Size: State Ownership: Private Use: Elevation: Ground level

Greenville Service: Fuel, oil, maintenance Maine Forest Service Seaplane Base Service: 75' x 100' Size: State Ownership: Private Use: Elevation: Ground level

> Moose River Forestry Storehouse Heliport Service: Fuel 100/130 100' x 100' Size: Ownership: Maine Forestry Service Use: Private Elevation: Ground level

Pittston Farm Seboomook Forestry District Heliport Fuel 100/130 Service: 75' diameter Size: Ownership: State Private Use: Elevation: Ground level

Ground level

#### \*Portland Charter House Heliport None Service: 200' x 400' with 75' Size: circular pad Charter House Motel Ownership: Public lise:

Elevation:

-67-

# MAINE - continued

Presque Isle Presque Isle Municipal Heliport lat 46/41 long 68/03 Service: Size: Ownership: Public Use: Public Elevation:

# \*Sanford

Sprague Electric Heliport lat 43/24 long 70/42 Service: Size: 100' x 100' Ownership: Sprague Electric Co. Use: Private Elevation: Ground level

#### MARYLAND

Baltimore Baltimore City Hospital Service: Size: Ownership: Hospital Use: Emergency Elevation: Ground level

# Baltimore

Greater Ealtimore Medical Center Service: Size: 50' x 50' Ownership: Greater Baltimore Medical Center Use: Emergency Elevation: Ground level

#### Baltimore

Baltimore Municipal Heliport Pier 4, Pratt Street Service: None Size: 80'x 75' Ownership: Municipal Use: Commercial Elevation: Ground level

### Baltimore

Town House Motor Hotel Heliport lat 39/29 long 76/50 Service: Size: Ownership: Private Use: Private Elevation:

### MARYLAND - continued

Baltimore University of Maryland Hospital Service: Size: 82' x 82' Ownership: University of Maryland Hospital Use: Private Elevation: Elevated

Baltimore County Greenspring Inn Paris Road Service: None Size: 150' x 250' Ownership: Private Use: Commercial Elevation: Ground level

#### Bethesda

Bethesda Naval Hospital Heliport Service: None Size: 2500' diameter Ownership: Government Use: Military Elevation: Ground level

#### Bethesda

Del Ray Heliport lat 38/60 long 77/06

Service: Size: Ownership: Private Use: Private Elevation:

Cheverly Pepsi Cola Heliport Pepsi Place Service: None Size: 75' x 100' Ownership: Pepsi-Cola Bottling Co. of Washington, D. C. Use: Private Elevation: Ground level

College Park College Park Heliport lat 38/58 long 76/55 Service: Size: Ownership: Private Use: Private Elevation:

# MARYLAND - continued

Cumberland Sacred Heart Hospital Heliport Seton Drive Service: Size: 40' circle Ownership: Sacred Heart Hospital of the Sisters of Charity Use: Emergency Elevation: Ground level

Easton Easton Municipal Heliport Service: Size: Ownership: Private Use: Private Elevation: Ground level

Frederick Francis Scott Key Heliport Service: Size: Ownership: Private Use: Elevation:

Gaithersburg Montgomery County Heliport lat 39/09 long 77/09 Service: Size: Owmership: Public Use: Public Elevation:

Garrison Blumenthal-Kahn Corp. Reisertown Road Service: Size: 75' x 75' Ownership: Private Use: Private Elevation: Ground level

# \*Hagerstown

Hagerstown Municipal Airport Area #1, concrete apron adjacent to to U.S. Army Hangar Service: Size: 80' x 145' Ownership: U. S. Government Use: U. S. Army Elevation: Ground level

#### MARYLAND - continued

\*Hagerstown Hagerstown Municipal Airport Area #2, adjacent to and north of Airport wind tee Service: 150' x 150' Size: Ownership: U.S. Government U.S. Army Use: Elevation: Ground level Henderson Henderson Heliport Service: Size: 20' diameter Ownership: Private Use: Private Elevation: Ground level \*La Plata Physicians Memorial Hospital Service: Size: Ownership: Use: Elevation: Mitchellville Freeway Helipad lat 36/56 long 76/46 Service: Size: Ownership: Private Use: Private Elevation: Ocean City Ocean City Heliport Service: Fuel 100/130 Size: Ownership: Public Public Use: Ground level Elevation: Silver Spring Board of Trade Heliport Service: 15' x 15' Size: Ownership: Private Use: Private Elevation: Rooftop

# MARYLAND - continued

Silver Spring Gramax Heliport 8060 - 13th Street Service: None Size: 72' x 80' Ownership: Wm. Robinowitz Use: Commercial Elevation: Elevated Silver Spring WWDC Heliport lat 37/00 long 73/03 Service: Size: Ownership: Private Use: Private Elevation: \*Silver Spring Maddox and Hopkins Building 8510 Dixon Avenue Service: Size: Ownership: Ed Jacobsen Use: Private Elevation: Ground level Silver Spring Vitro Laboratories 14000 Georgia Avenue Service: None Size: 1 acre Ownership: Private Use: Contractual Elevation: Ground level Towson Green Spring Inn Falls Road & Valley Road Service: 100' x 300' Size: Ownership: Private Private Use: Elevation: Ground level Westernport Westernport Heliport Service: Fuel 91/96 Size: 100' diameter Ownership: Moran Coal Co. Private Use: Elevation: Ground level

# MASSACHUSETTS

	Acton	
(	Concordian Mot	-1
	Service:	None
	Size:	100' x 100'
		Concordian Motel
	Use:	Air General, Inc.
		Ground level
		Ground level
	Andover	
1	Sheraton-Rollin	ng Green Motel
	Service:	a orden norer
	Size:	110' x 110'
	Ownership:	Private
	Use:	Air General Inc
	Elevation:	Ground level
		oround rever
1	Arlington	
1	lassachusetts	D P W Helistop
1	touce #2 and A	ppleton Street
	Service:	and a second second
	Size:	100' x 100'
	Ownership:	Massachusetts D P W
	Use:	Commonwealth of Mass
	Elevation:	Ground level
	Bedford	
1	G&G Helistop	
-	Routes 3 and 62	2
	Service:	None
	Size:	100' x 100'
	Ownership: Use:	
		Air General, Inc.
	Elevation:	Ground level
1	Bedford	
1	lat 42/28 long	nscom Field Heliport
	Service:	/1/1/
	Size:	
	Ownership:	
	Use:	
	Elevation:	Public
	Bedford	
ŀ	fillipore Filte	r Heliston
1	al 42/29 long	71/1/
	Service:	None
	Size:	100' x 100'
	Ownership:	Millipore Filter Corp.
		Air Ceneral Tro
	Elevation:	Ground level

MASSAUCHUSTTS - continued Bedford Mitre Helistop Service: None Size: 100' x 50' Ownership: Mitre Corporation Use: Air General, Inc. Elevation: Ground level Bedford Raytheon Heliport lat 42/29 long 71/17 Service: Size: Ownership: Raytheon Use: Private Elevation: Bedford Systems Development Corp. Helistop lat 42/28 long 71/15 Service: Size: Ownership: Systems Development Corporation Use: Private Elevation: Beverly Beverly Municipal Heliport lat 42/00 long 70/55 Service: Size: Ownership: Public Use: Public Elevation: Billerica Ames Atomium Helistop Service: None Size: 75' x 100' Ownership: Ames Atomium Use: Air General, Inc. Elevation: Ground level Billerica Cabot Helistop Service: None Size: 100' x 100' Ownership: Cabot Corporation Use: Air General, Inc. Elevation: Ground level

#### MASSACHUSETTS - continued

Boston Boston Globe Heliport Atop Boston Globe Building Service: Size: 50' x 50' Ownership: Globe Newspaper Co. Use: Private Elevation: Rooftop

# Boston Mass. Department of Public Welfare 100 Nashua Street Service: None Size: 125' x 125' Ownership: Dept. of Public Welfare Use: Private Elevation: Ground level

Boston Int'l Gen. El. Logan lat 42/22 long 71/01 Service: Size: Ownership: Public Use: Public Elevation: Boston

```
North Station Helistop
lat 42/00 long 71/04
Service:
Size:
Ownership: Private
Use: Private
Elevation:
```

# Boston U. S. Public Health Service Hospital 77 Warren Street Service: Size: 116' x 120' Ownership: U. S. Public Health Service Use: Emergency Elevation: Ground level Burlington

High Voltage Helistop Service: None Size: 75' x 50' Ownership: High Voltage Engineering Use: Air General, Inc. Elevation: Ground level

# MASSACHUSETTS - continued

Burlington Can Nordbloom Helistop Ins Service: None lat Size: 100' x 225' Ownership: Northwest Industrial Park Use: Air General, Inc. Elevation: Ground level

Burlington Northwest Industrial Park Helistop lat 42/29 long 71/13 Service: Size: Owmership: Private Use: Private Elevation:

Burlington RCA Helistop Service: None Size: 100' x 200' Ownership: RCA Corporation Use: Air General, Inc. Elevation: Ground level

Cambridge Arthur D. Little Helistop D Service: None D Size: 100' x 100' R Ownership: Arthur D. Little Company Elevation: Ground level

Cambridge

MIT Heliport lat 42/21 long 71/05 Service: None Size: 200' x 200' Ownership: Massachusetts Institute of Technology Use: Private Elevation: Ground level

# Canton

Morse Shoe Helistop Service: None Size: 100' x 100' Ownership: Morse Shoe Company Use: Private Elevation: Ground level

#### MASSACHUSETTS - continued

Canton Instron Helistop lat 42/12 long 71/08 Service: None Size: 100' x 100' Ownership: Instron Engineering Air General, Inc. Use: Elevation: Ground level Chelmsford Howard Johnsons Helistop Service: 100' x 100' Size: Ownership: Private

Elevation: Ground level

Air General, Inc.

Concord Demis Heliport lat 42/30 long 71/23 Service: None Size: 400' x 70' Ownership: Private Use: Private Elevation: Ground level

Use:

Danvers Danvers Heliport Routes #1 & #62 'Service: Size: 100' x 100' Ownership: State, DPW use Use: Private Elevation: Ground level

Danvers King's Grant Motel Service: Size: 100' x 100' Ownership: Private Use: Air General, Inc. Elevation: Ground level

Dedham Jobs Island Helistop Service: Size: 100' diameter Ownership: Private Use: Private Elevation: Ground level

#### MASSACHUSETTS - continued

Dedham Motel 128 Heliport Adjacent to the Motel 128 Parking lot Service: Size: 100' x 125' x 75' x 100' Ownership: Motel 128 Use: Air General, Inc. Elevation: Ground level

# Dedham

Holiday Inn Helistop Service: None Size: 100' x 100' Ownership: Holiday Inn Use: Air General, Inc. Elevation: Ground level

# Dover

Tubwreck Heliport Service: Size: 60' x 60' Ownership: Private Use: Private Elevation: Ground level

# Fitchburg

Alp	ine Heliport	
601	River Road	
	Service:	Fuel 80/87, 100/130
	Size:	50' diameter
	Ownership:	Alpine Airways, Inc.
	Use:	Private
	Elevation:	Ground level

#### Fitchburg

Car	avella Helis	stop
lat	42/35 long	71/46
	Service:	None
	Size:	50' x 50'
	Ownership:	Caravella Brothers
		Realty, Inc.
	Use:	Private
	Elevation:	Ground level

#### Fitchburg

Fitchburg Municipal Heliport lat 42/33 long 71/45 Service: Fuel 100/130 Size: Ownership: Public Use: Public Elevation:

# MASSACHUSETTS - continued

Fitchburg Fitchburg Paper Helistop 601 River Road Service: None 20' x 40' Size: Ownership: Fitchburg Paper Co. Use: Private Elevation: Rooftop Framingham Framingham Motor Inn Service: 120' x 85' Size: Ownership: Private Use: Air General, Inc. Elevation: Ground level Haverhill Haverhill Riverside Heliport lat 42/46 long 71/02 Service: Fuel 80/87 Size: Ownership: Private Private Use: Elevation: Hingham South Shore Industrial Park Service: 100' x 150' Size: Ownership: Private Use: Air General, Inc. Elevation: Ground level Lexington Sheraton Lexington Motor Inn Helistop Service: Size: 100' x 100' Ownership: Lexington Motor Inn Use: Temporarily closed for construction Elevation: Ground level Lexington Itek Helistop Service: None 100' x 100' Size: Ownership: Itek Corporation Air General, Inc. Use: Elevation: Ground level

#### MASSACHUSETTS - continued MASSACHUSETTS - continued Lexington Needham Raytheon Executive Helistop Hotel 128 Needham Heliport Service: None Service: 100' x 150' Size: Size: Ownership: Raytheon Corporation Ownership: Private Use: Air General, Inc. Use: Private Elevation: Ground level Elevation: Lexington Newton Systems Development Helistop Holiday Inn Helistop lat 42/28 long 71/16 Service: None Service: None Size: 100' x 100' Size: 100' x 100' Holiday Inn Ownership: Ownership: Systems Development Labs Use: Air General, Inc. Use: Air General Inc. Elevation: Rooftop Elevation: Ground level North Adams \*Lowell North Adams Municipal Heliport Lowell-Tech Heliport lat 42/42 long 73/10 Service: Service: Size: 150' x 135' Size: Ownership: Lowell Technical Ownership: Public Institute Use: Public Use: Elevation: Private Elevation: Ground level North Adams Marshall Street Heliport Lynn General Electric Helistop Sprague Electric Co. Building #6 lat 42/27 long 70/58 Service: Service: None Size: Size: 100' x 100' Ownership: Sprague Electric Co. Ownership: Private General Electric Company Use: Use: Elevation: Rooftop Private Elevation: Ground level Norwood \*Maynard Norwood Memorial Heliport Deer Hedge Hill Heliport lat 42/11 long 71/10 lat 42/26 long 71/26 Service: Service: Size: Size: Ownership: 200' x 400' Public Ownership: B. J. Iannarelli Use: Public Use: Public Elevation: Elevation: Ground level Plymouth Montague Plymouth Municipal Heliport Turners Falls Heliport lat 41/54 long 70/43 lat 42/36 long 72/32 Fuel 100/130 Service: Service: Fuel 100/130 Size: Size: Ownership: Public Ownership: Public Use: Public Use: Public Elevation: Elevation:

#### MASSACHUSETTS - continued MASSACHUSETTS - continued Plymouth Wakefield Plymouth Copters, Inc. Lord Wakefield Helistop Service: Service: None Size: Size: 100' x 100' Ownership: Plymouth Copters, Inc. Ownership: Lord Wakefield Motel Use: Private Use: Air General, Inc. Elevation: Elevation: Ground level Salem Wakefield Salem Hospital Heliport Colonial-Statler Hilton, Inc. 42/30 long 70/54 Service: Service: 100' diameter None Size: Size: Ownership: Area in rear of hospital Private Ownership: Salem Hospital Use: Air General, Inc. Use: Emergency Elevation: Ground level Elevation: Ground level Waltham Southbridge Charterhouse-Waltham Heliport American Optical Service: None Service: Size: 100' x 100' Size: Ownership: Cabot, Cabot & Forbes Ownership: American Optical · Air General, Inc. Use: Use: Private Elevation: Ground level Elevation: Waltham Sudbury Waltham West Street Heliport Raytheon Company lat 42/24 long 71/16 Service: Service: Size: 100' x 100' Size: Ownership: Private Ownership: Private Use: Air General, Inc. Use: Private Elevation: Ground level Elevation: Taunton Waltham D P W Helistop Winter Street Association Route 24 and Hart Street Service: Service: 100' x 100' Size: Size: 50' x 50' Ownership: Private Ownership: State Use: Air General, Inc. Use: Ground level Private Elevation: Elevation: Ground level Webster Taunton Raymond E. Leo Taunton Municipal Airport Heliport Service: Service: Size: Fuel 80/100 Size: 50' x 50' Ownership: Raymond E. Leo Ownership: City of Taunton Private Use: Use: Public Elevation: Elevation: Ground level

#### MASSACHUSETTS - continued

\*Wellesley Lee Foreign Car Service: Size: 40' x 40' Ownership: Private Use: Air General, Inc. Elevation: Rooftop

Wellesley Wellesley Heliport Lat 42/19 long 71/14 Service: Size: 100' diameter Ownership: Public Use: Public Elevation:

Westminster Route 2A and Railroad Service: None Size: 20' x 20' Ownership: Private Use: Alpine Airways, Inc. Elevation: Elevated

white Cliffs-Manomet Manomet Heliport 12 mi. SE Plymouth Airport Service: Size: 100' x 100' Ownership: Private Use: Private, commercial Elevation: Ground level

Williamstown Robert S. Sprague, Jr. Service: Size: Ownership: Robert S. Sprague, Jr. Use: Elevation:

# Wilmington Smithcraft Corporation Service:

Size: 100' diameter Ownership: Private Use: Air General Inc. Elevation: Ground level

# MASSACHUSETTS - continued

Woburn Austin Hastings Co. Service: Size: 100' x 100' Ownership: Private Use: Air General, Inc. Elevation: Ground level

# Woburn Sylvania Helistop Service: None Size: 100' x 150' Ownership: Sylvania Corporation Use: Air General, Inc. Elevation: Ground level

\*Worcester Sprague/Worcester Heliport Sprague Electric Co. building Service: Size: 100' diameter Ownership: Sprague Electric Co. Use: Private Elevation: Ground level

# MICHIGAN

Ann Arbor University Hospital 1405 East Ann Street Service: Size: 90' x 90' Ownership: Hospital Use: Emergency Elevation:

Bay City James Clemens Municipal lat 44/33 long 83/54 Service: Size: Ownership: Public Use: Public Elevation:

Beulah Thrushwood Field N. Shore of Crystal Lake Service: Size: 200' x 200' Ownership: Private Use: Commercial Elevation: Ground level

# MICHIGAN - continued

Dearborn Dearborn Inn 20301 Oakwood Service: None Size: 100' x 100' Ownership: Private Use: Private Elevation: Ground level Detroit Dearborn Heliport lat 42/17 long 83/14 Service: Size: Ownership: Private Use: Private Elevation: Detroit Detroit Metropolitan Wayne County lat 42/13 long 83/21 Service: Size: Ownership: Public Use: Public Elevation: \*Detroit St. John's Hospital 22101 Moross Service: Size: Ownership: Hospital Use: Emergency Elevation: \*Detroit Cobo Hall at Civic Center Service: Size: Ownership: Municipal Use: Elevation: Elevated \*Detroit U. S. Post Office W. Jefferson Ave. at 4th St. Service: Size: Ownership: Federal Government Use:

Elevation: Ground level

# MICHIGAN - continued

Farmington Botsford Hospital Grand River Service: Size: Ownership: Hospital Use: Emergency Elevation: Farmington lat 42/28 long 83/26 Service: Size: 100' x 100' Ownership: Farmington Township Use: Industrial Park Elevation: Ground level Garden City Garden City Hospital Service: Size: Ownership: Hospital Use: Emergency Elevation: Ground level Hastings Hastings Municipal lat 42/39 long 85/21 Service: Size: Ownership: Public Use: Public Elevation: Jackson Reynolds Municipal Heliport Service: Size: Ownership: Public Use: Public Elevation: Ground level Lawton Marks Field lat 42/11 long 85/51 Service: Size: Ownership: Private Use: Private Elevation:

#### MICHIGAN - continued

\*Lincoln Park Outer Drive Hospital 26400 West Outer Drive Service: Size: Ownership: Hospital Emergency Use: Elevation: \*Lincoln Park Lynn Hospital West Outer Drive Service: Size: Ownership: Hospital Use: Emergency Elevation: Livonia St. Mary's Hospital West 5 Mile Service: Size: Ownership: Use: Elevation: Marquette Marquette County Helipad lat 46/32 long 87/34 Service: Size: Ownership: Public Use: Public Elevation: Muskegon Lumberman's Heliport First St. & Webster Service: None 35' x 35' Size: Ownership: Private Commercial Use: Elevation: Elevated Plymouth Mettatal Heliport lat 42/21 long 83/27 Service: Fuel 100/130 Size: Ownership: Private

Private

Use:

Elevation:

# MICHIGAN - continued

Plymouth National Airport lat 42/19 long 83/25 Service: Size: Ownership: Public Public Ilse: Elevation:

Pontiac Oakland-Pontiac lat 42/40 long 83/24 Service: Size: Ownership: Public Public Use: Elevation:

\*Pontiac Pontiac Osteopathic North Perry Service: Size: Ownership: Hospital Use: Elevation:

Emergency

Port Huron Service: Size: Ownership: Use: Elevation:

100' x 100' Private Commercial Ground level

\*Port Huron Mercy Hospital Service: Size: Ownership: Use: Elevation:

Hospital Emergency

Reed City Service: Size: Ownership: Use: Elevation:

200' x 200' Private Commercial Ground level

\*Saline Saline Hospital Service: Size: Ownership: Use: Elevation:

#### MICHIGAN - continued

Southfield Northland Shopping Center 8 Mile Road & Northwestern Highway Service: 75' x 75' Size: Ownership: Municipal Commercial Use: Elevation: 'Ground level St. John's Clinton Memorial Hospital Service: Size: Parking Area Ownership: Hospital Use: Emergency Elevation: Ground level Traverse City Parsons Corporation Service: Size: 100' x 100' Ownership: Private Use: Private Elevation: Ground level Union Timberline Village 1 mi. E of Union on N side of US 12 Service: None 30' x 30' pad Size: Ownership: Private Use: Private/open for visitors & guests Elevation: Ground level Wayne Annapolis Hospital Service: Size: Parking facility Ownership: Hospital Use: Emergency Elevation: Ground level \*Westland Wayne County General Hospital Service: Size: Ownership: Hospital Use: Emergency

Elevation:

#### MICHIGAN - continued

Wyandotte Wyandotte General Hospital Service: 100' x 100' Size: Ownership: City Use: Emergency Elevation: Ground level \*Ypsilanti Beyer Memorial Hospital Service: 40' x 40' Size: Ownership: Hospital Emergency Use: Elevation: Ground level \*Ypsilanti Ridgewood Osteopathic 10000 Geddes Road Service: Size: Ownership: Hospital Emergency Use: Elevation: MINNESOTA Mankato Fuel 100/130 Service: Size: Ownership: Public Public Use: Elevation: Ground level Minneapolis Alexander Private Heliport lat 44/55 long 93/13 Service: Fuel 91/96 Size: Ownership: Private Private Use: Elevation: Minneapolis Jones Field Helipad, Anoka Co. lat 45/08 long 93/12 Service: Size: Ownership: Public Use: Public Elevation:

# MINNESOTA - continued

Rosemount Southport Airport Service: Size: 300' x 300' Ownership: Private Use: Commercial Elevation: Ground level

# St. Paul

Capitol Square Helistop lat 44/57 long 93/05 Service: Size: Ownership: Private Use: Private Elevation:

South St. Paul Richard E. Fleming Field Heliport Service: Fuel 100/130 Size: Ownership: Public Use: Public Elevation: Ground level

#### MISSISSIPPI

Biloxi

Broadwater Beach Heliport Service: Size: 100' x 80' Ownership: Broadwater Beach Hotel Use: Private Elevation: Ground level

#### Corinth

TVA	SubStation	
	Service:	
	Size:	75' x 75'
	Ownership:	Federal
	Use:	Private
	Elevation:	Ground level

# Gulfport

Gulfport Municipal Helipad lat 30/24 long 89/04 Service: Size: Ownership: Public Use: Public Elevation:

# MISSISSIPPI - continued

Hattiesburg Municipal Helipad lat 31/16 long 89/15 Service: Size: Ownership: Public Use: Public Elevation:

Jackson Hawkins Field Heliport lat 32/20 long 19/13 Service: Size: Ownership: Public Use: Public Elevation:

Starkville George M. Bryan Helipad lat 33/26 long 88/50 Service: Size: Ownership: Public Use: Public Elevation:

Walls Twinkle Town Heliport-Airport lat 34/56 long 90/09 Service: Size: 3625' x 3516' Ownership: Jack Adams Aircraft Sales Use: Public Elevation: Ground level

#### MISSOURI

Creve Coeur lat 38/43 long 90/30 Service: Fuel 80/87, 100/130 Size: Ownership: Use: Commercial Elevation: Ground level

# MISSOURI - continued

Independence Independence Memorial Heliport lat 39/04 long 94/20 Service: Size: Ownership: Public Use: Public Elevation:

Jefferson City Jefferson City Memorial Heliport Service: Size: Owmership: Public Use: Public Elevation: Ground level

Joplin Municipal Heliport Service: Fuel 100/130 Size: Ownership: Public Use: Public Elevation: Ground level

Kansas City Kansas City Municipal Heliport lat 39/07 long 94/35 Service: Fuel 80 Size: Owmership: Public Use: Public Elevation:

Kansas City Kansas City Power & Light Heliport lat 39/08 long 94/35 Service: None Size: Ownership: Kansas City Power and Light Use: Private Elevation:

Kansas City State Line Heliport Service: Fuel 100/130 Size: Ownership: Private Use: Public Elevation: Ground level MISSOURI - continued

Lake Ozark Bengall Helipad Service: Size: 50' diameter Ownership: Private Use: Elevation: Ground level

Rolla Rolla National Heliport lat 38/07 long 91/46 Service: Size: Ownership: Public Use: Public Elevation:

St. Charles St. Charles Smartt Heliport Service: Fuel 100/130 Sizef Ownership: Public Use: Private Elevation: Ground level

St. Louis 18th Street Garage 18th and Market Streets Service: None Size: 200' x 125' Ownership: Private Use: Commercial Elevation: Elevated

St. Louis Highway Patrol Troop Headquarters 329 S. Kirkwood Road Service: None Size: 90' x 90' Ownership: Missouri Patrol Use: Private Elevation: Ground level

St. Louis Charles Todd Uniform Rental Co. 2736 South 9th Street Service: None Size: 20' x 20' Ownership: Private Use: Private Elevation: Elevated

#### MISSOURI - continued

St. Louis Lambert Field Hangar 5, north side Service: Fuel 80/100, JP-4, maintenance Size. Ownership: Municipal Commercial, Fostaire Use: Aviation, Ltd. Elevation: Ground level St. Louis Missouri Baptist Hospital 3015 North Ballas Road Service: 60' x 60' Size: Private, hospital Ownership: Use: Emergency Elevation: Ground level St. Louis St. Johns Mercy Hospital Ballas Road Service: Size: 70' diameter Ownership: St. John's Mercy Hospital Use: Emergency Elevation: Ground level St. Louis Spirit of St. Louis Airport Service: Full fuel, repairs Size: East end of aircraft ramp Fostaire Aviation, Ltd. Ownership: Use: Commercial Elevation: Ground level St. Louis Wharf Heliport 1000 Wharf Street Service: Fuel 100

Size:43' x 120'Ownership:Fostaire Harbor, Inc.Use:PrivateElevation:top deck of barge

#### Sedalia

Service:All services, fuel 80/89Service:Size:Multiple operationsSize:150' x 150'Ownership:PrivateOwnership:FederalUse:CommercialUse:Elevation:Ground level

#### MONTANA

Alzada Service: Size: 200' x 200' Ownership: Private Use: Elevation: Ground level Big Timber Huffmans Heliport Service: Fuel 80/87, 100/130 100' diameter Size: Ownership: Private Use: Private, commercial Elevation: Ground level Billings Logan Field Heliport Service: Size: Ownership: Use: Commercial Elevation: Ground level Bozeman Gallatin Field Helipad Service: Size: Ownership: Public Use: Public Elevation: Butte E. G. Heliport Inc. Service: Fuel 100/130 Size: 200' diameter Ownership: Private Use: Private Elevation: Ground level \*Columbia Falls Soldiers Home Hospital Heliport Service: Size: Ownership: Use: Elevation: Condon

#### MONTANA - continued Conrad Conrad Helipad lat 48/10 long 111/58 Service: Fuel 100/130 Size: Ownership: Public Use: Public Elevation: Cut Bank Cut Bank Memorial Hospital Service: Size: 125' x 94' Ownership: Hospital Use: Emergency Elevation: Ground level Deer Lodge Montana State Prison Hospital Service: Size: 140' x 65' Ownership: State Use: Emergency Elevation: Ground level Galen State Pulmonary Disease Hospital Service: Size: 135' x 65' Ownership: State Use: Emergency Elevation: Ground level \*Great Falls Deaconess Hospital Heliport Service: 150' x 110' Size: Ownership: Montana Deaconess Hospital Use: Emergency Elevation: Ground level Great Falls O'Haire Manor Heliport Service: Size: 60' x 45' Ownership: O'Haire Manor Motel Use: Public

Elevation: Ground level

MONTANA	-	continued

Helena Helena Airport Helipad Service: Fuel 100/130 Size: Ownership: Public Use: Public Elevation: Ground level Jackson Service: Size: 150' x 150' Ownership: Private Use: Elevation: Ground level Jordan Service: Size: 150' x 150' Ownership: Municipal Use: Elevation: Ground level Kalispell Kalispell General Hospital Service: Size: 96' x 65' Ownership: Hospital Use: Emergency Elevation: Ground level Laurel Laurel Animal Hospital Service: None 50' x 50' Size: Ownership: Dr. R. L. Turcotte Use: Emergency Elevation: Ground level Lewistown Lewistown Municipal Heliport lat 47/03 long 109/28 Fuel 100/130 Service: Size: Public Ownership: Public Use: Elevation:

#### MONTANA - continued

# Libby Service: Size: 150' x 150' Ownership: Municipal Use: Elevation: Ground level

# Livingston

Mission Field Helipad lat 45/42 long 110/27 Service: Size: Ownership: Public Use: Public Elevation:

# \*Missoula

Missoula County Hospital Service: Size: Ownership: Hospital Use: Emergency Elevation:

# Missoula Missoula County Airport U. S. Forest Service Aerial Fire Depot Service: Fuel 80/87, 100/130 Size: 100' x 100' Ownership: USFS, Region 1 Use: U. S. Fire Service Elevation: Ground level

# Plentywood

Service: Size: 150' x 150' Ownership: Municipal Use: Elevation: Ground level

# Scobey

Service:	
Size:	100' x 100'
Ownership:	Municipal
Use:	
Elevation:	Ground level

#### MONTANA - continued

Superior Service: Size: 125' x 125' Owmership: Municipal Use: Elevation: Ground level

West Yellowstone West Yellowstone Helipad Service: Size: 150' x 150' Ownership: County Use: Commercial Elevation: Ground level

\*Whitefish Whitefish Hospital Service: Size: Ownership: Hospital Use: Emergency Elevation:

# NEBRASKA

\*Alliance
Alliance National Bank Heliport
Service:
Size: 90' x 90'
Ownership: Alliance Nat'l Bank
Use: Private
Elevation: Ground level

# Alliance

Alliance Municipal Heliport lat 42/03 long 102/48 Service: Fuel 100/130 Size: Ownership: Public Use: Public Elevation:

#### Ashland

H. J. Paul Airfield Service: Size: 100' x 150' Ownership: National Guard Use: Military & Public Elevation: Ground level

```
NEBRASKA - continued
*Aurora
 Aurora Memorial Hospital
     Service:
     Size:
     Ownership:
                 Hospital
                 Emergency
     Use:
     Elevation:
*Reatrice
 Beatrice Hospital
     Service:
     Size:
     Ownership: Hospital
     Use .
                 Emergency
     Elevation:
 Columbus
 Columbus Municipal Heliport
 lat 41/27 long 97/20
     Service:
                Fuel 100/130
     Size:
     Ownership: Public
     Use:
                 Public
     Elevation:
 David City
 David City Municipal Helipad
 lat 41/14 long 97/07
     Service:
                None
     Size:
     Ownership: Public
     Use:
                 Public
     Elevation:
*Fremont
 Fremont Hospital
     Service:
     Size:
     Ownership: Hospital
     Use:
                  Emergency
     Elevation:
 Gordon
 Municipal Heliport
 1at 42/48 long 102/11
```

Service: Fuel 100/130 Size: Ownership: Public Use: Public Elevation:

#### NEBRASKA - continued

\*Grand Island Lutheran Hospital Service: Size: Ownership: Hospital Use: Emergency Elevation:

Hayes Center Fitzgerald Heliport Service: Size: 32' x 36' Ownership: Leigh Fitzgerald Use: Private Elevation: Ground level

Lakeside Pawlet Ranch Heliport

Service: 100 oct. fuel available in emergencies Size: Open meadow beside runway Ownership: Private Use: Private Elevation: Ground level Lincoln

12 Atlas Missle Sites USAF within 50 mi. radius of Lincoln Service: Size: 100' x 100' Ownership: Federal Use: USAF & Convair Elevation: Ground level

Lincoln Flying "L" Heliport Service: None Size: 150' x 150' Ownership: Lincoln Steel Corp. Use: Private Elevation: Ground level

\*Lincoln Veterans Hospital Service: Size: Ownership: Hospital Use: Emergency Elevation:

#### NEBRASKA - continued

Lincoln Lincoln Municipal Heliport Service: All fuels, service Size: 250' x 1000' Ownership: Public Use: Public, commercial Elevation: Ground level

#### Lincoln

State Fairgrounds Heliport Service: None Size: 200' x 200' Ownership: State Use: Commercial Elevation: Ground level

#### Merriman

Cole Memorial Helipad lat 42/56 long 101/42 Service: Fuel 80/87 Size: Owmership: Public Use: Public Elevation:

North Loup North Loup Heliport Service: None Size: 400' x 200', 16' x 16' concrete pad Ownership: Murray Markley Use: Private Elevation: Ground level

North Platte James E. Simon Service: Size: 100' x 100' Ownership: Private Use: Private Elevation: Ground level

## Ogallala

Searle Field Heliport 1at 41/07 long 101/46 Service: Fuel 100/130 Size: Ownership: Private Use: Private Elevation:

# NEBRASKA - continued

Omaha Crosstown Heliport Service: None Size: 100' x 150' Ownership: Monsky-Lewis Use: Private Elevation: Ground level

Omaha Douglas County Hospital 4102 Woolworth Avenue Service: Size: 100' x 300' Ownership: County Use: Emergency Elevation: Ground level

#### Omaha

Eppley Heliport Service: All services, fuel Size: Apron Ownership: Public, City Use: Public, commercial Elevation: Ground level

# Omaha

Flightland Heliport lat 41/25 long 96/07 Service: Size: Ownership: Private Use: Private Elevation:

# \*Omaha University of Nebraska College of Medicine

Service: Size: Ownership: University Use: Emergency, college Elevation:

# Omaha Veterans Hospital 4101 Woolworth Avenue Service: Size: 500' x 150'

Ownership: Government Use: Emergency Elevation: Ground level

#### NEBRASKA - continued

#### Omaha

Westroads Shopping Center Service: Size: 40' x 40' Ownership: Private Use: Private Elevation: Elevated

#### Roca

Schwarck Heliport Service: Size: 150' x 150' Ownership: Private Use: Private Elevation: Ground level

#### \*Seward

Seward Hospital Service: Size: Ownership: Hospital Use: Emergency Elevation:

# Wahoo

Service: All services Size: Multiple operations Ownership: Private Use: Commercial Elevation: Ground level

Weeping Water Schwarck Heliport 2½ mi. W of City Service: Size: 150' x 150' Ownership: Private Use: Private Elevation: Ground level

#### NEVADA

Battle Mountain Lander County Heliport lat 40/46 long 116/53 Service: None Size: Ownership: Public Use: Public Elevation:

# NEVADA - continued

Las Vegas Desert Inn Hotel Service: Size: 100' x 100' Ownership: Private Use: Commercial Elevation: Ground level Las Vegas

Dunes Hotel Service: Size: 75' x 75' Ownership: Private Use: Commercial Elevation: Ground level

Las Vegas El Rancho Vegas Hotel Service: Size: 100' x 100' Ownership: Private Use: Commercial Elevation: Ground level

Las Vegas Flamingo Hotel Service: Size: 75' x 100' Ownership: Private Use: Commercial Elevation: Ground level

Las Vegas Hacienda Hotel Service: Size: 100' x 100' Ownership: Private Use: Commercial Elevation: Ground level

Las Vegas McCarran Field Heliport Service: Size: Ownership: Public Use: Public Elevation: Ground level

### NEVADA - continued

Las Vegas Riviera Hotel Service: Size: 100' x 100' Ownership: Private Use: Commercial Elevation: Ground level Las Vegas Sands Hotel Service: Size: 100' x 100' Ownership: Private Use: Commercial Elevation: Ground level Las Vegas Stardust Hotel Service: Size: 500' x 300' Ownership: Private Use: Commercial Elevation: Ground level Las Vegas Thunderbird Field Heliport Service: Size: Ownership: Private Use: Public Elevation: Ground level Minden Douglas County Helipad 1at 38/59 long 119/45 Service: None Size: Ownership: Public Use: Public Elevation: Reno Reno Stead 1at 39/40 long 119/53 Service: None Size: Ownership: Public Ilse: Public Elevation:

# NEVADA - continued

Ren		
		Rockwell Heliport
lat	39/39 long	119/42
	Service:	
	Size:	
		North American
		Rockwell
	Use:	Private
	Elevation:	
NEW	HAMPSHIRE	
	rlestown	
Tob	in-Aiken He	liport
	Service:	Charter, instruction
		maintenance
	Size:	10 acres
	Ownership:	Paulhusair, Inc.
	Use:	Commercial
	Elevation:	Commercial Ground level
*Che	ster	
	eltons Heli	port
	Service:	
	Size:	1000' x 40'
		Private
	Use:	Public
		Ground level
Con	a a u d	
Spr	cord ague Electr:	
opr	Service:	16 60.
	Size:	100' x 100'
	Oumorchin.	100 x 100
	Use:	Sprague Electric Co. Private
		Ground level
		oround rever
	ksett	
Hoo	ksett Munic:	ipal Heliport
lat	43/31 long	71/27
	Service:	
	Size:	200' x 400'
	Ownership:	Private
		Private
	Elevation:	Ground level
*Man	chester	
The	odores Heli	port
	Service:	
	Size:	200' x 400'
	Ownership:	Private
	Use:	FUDITC
	Elevation:	Ground level

#### NEW HAMPSHIRE - continued \*Nashua Berkshire Country Inn Heliport lat 42/46 long 71/29 Service: 100' x 100' Size: Ownership: Berkshire Country Inn Use: Public Elevation: Nashua Corporate H. Q. Site Heliport lat 42/42 long 71/26 Service: Size: 100' x 100' Ownership: Sanders Associates Private Use: Elevation: Nashua Holiday Inn Heliport 1at 42/43 long 71/28 Service: 100' x 100' Size: Ownership: Holiday Inn, Inc. Use: Private Elevation: Nashua Howard Johnson Motel lat 42/44 long 71/29 Service: 100' x 100' Size: Ownership: Howard Johnson Use: Private Elevation: Nashua Sanders Canal Street Heliport lat 42/45 long 71/27 Service: Size: 100' x 100' Ownership: Sanders Associates, Inc. Use: Private Elevation: Rooftop Nashua Sanders Simon Street Heliport 1at 42/45 long 71/29 Service: 100' x 100' Size: Ownership: Sanders Associates Private Use: Elevation:

NEW HAMPSHIRE - continued

Nashua Sprague-Nashua Heliport lat 42/45 long 71/28 Service: Size: 100' x 100' Ownership: Sprague Electric Co. Use: Private Elevation: Pembroke Hilliard's Heliport Service: None 200' x 400' Size: Ownership: Private Use: Commercial Elevation: Ground level Peterborough Electropac Heliport lat 42/54 long 71/56 Service: None Size: Ownership: Private Use: Private Elevation: Plymouth Sprague Electric Co. Service: Size: 100' x 100' Ownership: Corporate Use: Private Elevation: Ground level Suncook Iconic Heliport lat 43/09 long 71/26 Service: Size: 400' x 300' Ownership: Private Use: Private Elevation: Ground level NEW JERSEY # Indicates State Licensed #Allentown Service: Size: 75' x 75' Ownership: Richard Switlik Use: Private Elevation: Ground level

#### NEW JERSEY - continued Andover Aeroflex Andover Helipad lat 41/00 long 74/44 Service: Size: Ownership: Private Use: Private Elevation: Atlantic City Captain Starn's Heliport Service: None Size: 75' x 75' Ownership: Atlantic Yachting Co. Use: Public Elevation: Ground level #Atsion Atsion Helistop lat 39/44 long 74/45 Service: Size: 85' x 85' Ownership: Dept. of Conservation & Economic Development Use: Private Elevation: Ground level Bayonne Bridge Port of New York Authority Service: 50' diameter Size: Ownership: Bi-State Agency Use: Private Elevation: Ground level #Bayonne Humble Oil & Refining Co. Heliport #1 Bayonne Refining Complex Service: Size: 100' x 100' Ownership: Private Use: Private Elevation: Ground level #Bayonne Humble Oil Heliport #2 Bayonne Refining Complex Service: 100' x 100' Size: Ownership: Humble Oil & Refining Private Ilse: Elevation: Ground level

# NEW JERSEY - continued

Bedminster Town	ship
Kean Helistop	
Service:	None
Size:	75' x 75'
Ownership:	John Kean
Use:	Private
Elevation:	Ground level

#Bellmawr Service: Size: 85' x 85' Ownership: Bellmawr Police Dept. Use: Public Elevation: Ground level

Belmar-Farmingdale Monmouth County Helipad lat 40/11 long 74/07 Service: None Size: 100' x 100' Ownership: Municipal Use: Commercial Elevation:

Berkeley Heights Bell Telephone Laboratory Heliport Service: None Size: 100' x 100' Ownership: Private Use: Private Elevation: Ground level

Blairstown Yards Creek Heliport Service: None Size: 200' x 200' Ownership: N. J. Power & Light Co Use: Public Elevation: Ground level

\*Bound Brook 1 River Road Service: Size: 50' di. Ownership: Union ( Use: Privat. Elevation: Ground

50' diameter Union Carbide Corp. Private Ground level

Bridgewater Ethicon, Inc. Service: None Size: 200' x 200' Ownership: Private Use: Private Elevation: Ground level Browns Mills Deborah Hospital Heliport Service: Size: 300' square Ownership: Deborah Hospital Use: Emergency Elevation: Ground level Burlington Hercules, Inc. Heliport Service: Size: 100' x 100' Ownership. Hercules, Inc. Use: Private Elevation: Ground level Burlington Burlington Helistop Tennessee Gas Transmission Co. Service: None Size: 100' x 100' Ownership: Private Use: Private Elevation: Ground level Burlington M. J. Doyle Heliport Route 130 Service: None Size: 75' x 75' Ownership: Private Use: Commercial Elevation: Ground level #Burlington Burlington Generating Station

Service: Size: 75' x 75' Ownership: Public Service Electric & Gas Co. Use: Private Elevation: Ground level

# NEW JERSEY - continued

Caldwell Caldwell Wright Heliport lat 40/52 long 74/16 Service: Size: Ownership: Private Use: Private Elevation: \*Califon Lebanon Helistop Service: 100' x 100' Size: Ownership: Lockheed Electronics Private/limited Use: Elevation: Ground level Carlstadt Reem Paper Corporation Heliport 600 South Commercial Ave. Service: Size: Ownership: Reem Paper Corp. Use: Private Elevation: Rooftop Carlstadt Sky Harbor Service: Fuel 100' x 100' Size: Ownership: Private Commercial Use: Elevation: Ground level #Carteret FMC Corporation Heliport Service: Size: 100' x 100' Ownership: FMC Corporation Use: Private Elevation: Ground level #Carteret U. S. Metals Refining Co. Heliport Service: 100' x 100' Size: Ownership: Private Private Use:

Elevation: Ground level

Chatham Township Ballymere Heliport Service: None Size: 200' x 300' Ownership: F. M. Kirby Use: Private Elevation: Ground level

#### Cherry Hill

RCA Cherry Hill Heliport Service: None Size: 255' x 165' Ownership: Radio Corp. of America Use: Private Elevation: Ground level

#### Cherry Hill

Cherry Hill Inn Heliport Rt. 38 & Haddonfield Rd. Service: Size: Ownership: Cherry Hill Inn Use: Private, commercial Elevation: Ground level

Cherry Hill Township

Cundiff Helistop 416 Browning Lane Service: None Size: 75' x 75' Ownership: Private Use: Private Elevation: Ground level

#### #Cologne

Clarence Hanselman Heliport Service: Size: 75' x 75' Ownership: Clarence Hanselman Use: Private Elevation: Ground level

#### Convent

McAlpin Heliport Treadwell Avenue Service: Size: 700' x 700' Ownership: Malcolm E. McAlpin Use: Private Elevation: Ground level

# NEW JERSEY - continued

Deepwater Deepwater Helistop Service: Size: Ownership: Private Use: Private Elevation:

Deptford RCA Parts & Accessories Service: None Size: 90' x 100' Ownership: Private Use: Private Elevation: Ground level

East Brunswick East Brunswick Helistop Tennessee Gas Transmission Co. Service: None Size: 75' x 75' Ownership: Private Use: Commercial Elevation: Ground level

Egg Harbor Pacemaker Service: None Size: 100' Ownership: Priva Use: Commu Elevation: Groun

None 100' x 300' Private Commercial Ground level

#Elizabeth
Liberty Hall
Service:
Size:
Ownership:
Use:

Service: None Size: 100' x 100' Ownership: Elizabethtown Consolidated Gas Co. Use: Private Elevation: Ground level

# #Elizabeth Green Lane Helistop 500 N. Broad Street Service: None Size: 75' x 75' Ownership: Private Use: Private Elevation: Ground level

\*Fairmont Constrad Helistop Service: Size: 75' x 75' Ownership: Constrad lise: Private Elevation: Ground level Far Hills Louis V. Aronson Service: None Size: 100' x 100' Ownership: Private Use: Private Elevation: Ground level Far Hills Burnt Mills Road Kean Service: None Size: 200' x 200' Ownership: Elizabethtown Consolidated Gas Co. Use: Private Elevation: Ground level Far Hills Claude V. Swank Service: None Size: 300' x 300' Ownership: Private Use: Private Elevation: Ground level Far Hills C. W. Engelhard 1at 40/42 long 74/37 Service: 90' x 90' Size: Ownership: C. W. Engelhard Use: Private Elevation: Flemington Flemington Helistop Tennessee Gas Transmission Co. Service: None Size: 75' x 75' Ownership: Private Use: Commercial Elevation: Ground level

#### NEW JERSEY - continued

Florham Park	and a second second
Esso Research &	Engineering
Center Helistop	
Service:	(00)
	600' x 600'
Ownership:	Esso Research
	Private/limited
Elevation:	Ground level
Fort Lee	
	on Bridge Heliport
N. J. side of b	ridge approach
Service:	
Size:	75' x 75'
Ownership:	Port of New York
	Authority
Use:	Private
Elevation:	Elevated
Freehold	
Freehold Raceway	y helistop
Service:	None
Size:	75' x 75'
Ownership:	Freehold Racing Ass'n
Use:	Private
Elevation:	Ground level
Garfield	
National Family	Stores
Service:	None
Size:	150' x 150'
Ownership:	
Use:	Private
Elevation:	Ground level
Hainesport	
Hilltop Inn	
Marne Highway	
Service:	None
Size:	200' x 200'
Ownership:	Stroback Heliport
Use:	Private
Elevation:	Ground level
#Hamilton	
Buckley's Taver	n Heliport
Service:	None
Size:	75' x 75'
	Buckley's Tavern
Use:	Public
	Ground level
	COLUMN TO A

Hamilton Township Mercer Generating Station Service: Size: 75' x 75' Public Service Ownership: Electric & Gas Co. Private Hee . Elevation: Ground level

Hamilton Township Congo Helistop lat 40/15 long 72/42 Service: 100' x 100' Size. Congoleum-Nairn, Inc. Ownership: Ilse · Private Elevation: Ground level

# Hampton

Northwest AAS Heliport lat 40/43 long 74/58 Service: None Size: Ownership: Private Use: Elevation:

#### Hightstown

RCA Astro Division Heliport Service: None 75' x 75' Size: Radio Corporation of Ownership: America Use: Private Elevation: Ground level

#### Holmdel

Bell Telephone Laboratory Heliport None Service: Size: 100' x 100' Ownership: Private Private Use: Elevation: Ground level

#### Iselin

Elizabethtown Gas Company Service: None 120' x 240' Size: Ownership: Private Use · Private Elevation: Ground level

#### NEW JERSEY - continued

#Jackson Service: 75' x 75' Size: Stanley Switlik Ownership: Private Use: Ground level Elevation: Jersey City Pepsi-Cola Bottling Co. Heliport None Service: 70' x 100' Size: Ownership: Butler Aviation -Helicopter Flight, Inc. Private, limited Ilse. Elevation: Ground level #Jersev City Public Service Electric & Gas Co. Hudson Generating Station Service: 75' x 75' Size: Ownership: Private Use: Private Elevation: Ground level

#Jersey City Service: 75' x 75' Size: Ownership:

Rayette-Faberge, Inc. Private Elevation: Ground level

#### #Kearny

Use:

Kearny Generating Station Service . 75' x 75' Size: Public Service Ownership: Electric & Gas Co. Private Use: Elevation: Ground level

#### #Kearny Koppers Co. Heliport Service: Size: 100' × 100'

100 X 100
Koppers Co.
Private
Ground level

NEW JERSEY - continued Kenilworth Union County Heliport Service: None Size 100' x 100' Ownership: Private Use: Private Elevation: Ground level #Linden Esso Humble Oil & Gas Co. Heliport #1 Bayway Refinery Complex Service. Size: 100' x 100' Ownership: Esso Research Center Use: Private/limited Elevation: Ground level #Linden Esso Humble Oil & Gas Co. Heliport #2 Bayway Refinery Complex Service: None Size: 100' x 100' Ownership: Esso Research Center Use: Public Elevation: Ground level #Linden Esso Humble Oil Refinery Heliport #3 Bayway Refinery Complex Service: Size: 100' x 100' Ownership: Esso Humble Oil Use: Private Elevation: Ground level #Linden Linden Generating Station Service: Size: 75' x 75' Ownership: Public Service Electric Inc. Heliport #2 & Gas Co. Use: Private Elevation: Ground level #Linden General Analine & Film Co. Heliport #1 Within Plant Grounds Service: Size: 100' x 100' Ownership: Private Use: Private Elevation: Ground level

#### NEW JERSEY - continued

#Linden General Analine & Film Co. Heliport #2 Within Plant Grounds Service. Size: 100' x 100' Ownership: Private Use: Private Elevation: Ground level Linwood Sanssouci Estate East Patcog Avenue & Bay Service: Limited Bell spares & maintenance 100' x 100' Size: Ownership: John J. Ryan Ilse: Private Elevation: Ground level Livingston St. Barnabas Medical Center Service: 2 acres Size: Ownership: Private Use: Emergency Elevation: Ground level #Lower Alloway's Creek United Engineers & Constructors, Inc. Heliport #1 Construction Site Service: Size: 100' x 100' Ownership: Private Use: Private Elevation: Ground level #Lower Alloway's Creek United Engineers & Constructors, Construction Site Service: 100' x 100' Size: Ownership: Private Use: Private Elevation: Ground level Lower Bank Pacemaker Heliport Service: Fuel 100/130 Size: Ownership: Private Private Use: Ground level Elevation:

Lumberton Flying W Ranch Service: Fuel 100/130 Size: Ownership: Private Use: Public Elevation: Ground level

#### #Mahway

Lester L. Skinner Heliport Service: 75' x 75' Size: Ownership: Lester L. Skinner Private Use: Elevation: Ground level

# #Maple Shade

Service: None 100' x 100' Size: Ownership: Caraban Motel Public Use: Elevation: Ground level

# Mays Landing

Mays Landing Helistop c/o N. J. Forest Fire Service None Service: 75' x 75' Size: Ownership: State Private IIse: Elevation: Ground level

# Mendham

Stone House Far	m Helistop
Service:	None
Size:	75' x 75'
Ownership:	Private
Use:	Private
Elevation:	Ground level

#### Metuchen

Westinghouse Plant Heliport Service: Size: Ownership: Private Private Use: Elevation: Ground level

# NEW JERSEY - continued

Milltown Route 1 North Brunswick Personal Products Corp. Heliport None Service: 200' x 200' Size: Ownership: Personal Products Cor Use: Private Elevation: Ground level

#### \*Milltown Boy Scouts of America Service: Size: 100' x 100' Ownership: National Council, Boy Scouts of America

Use: Private/limited Elevation: Ground level

#Monmouth Junction Ray Patterson Heliport Service:

> Size: Use:

100' x 100' Ownership: Ray Patterson Private Elevation: Ground level

#### #Moorestown

Service: None Size: 100' x 100' Ownership: Radio Corp. of Americ Use: Private Elevation: Ground level

Morristown Ballymere Heliport Service: None Size: Ownership: Use: Elevation:

Private Private

Morristown Morrison Heliport Van Beuren Road Service: None Size: Ownership: Barclay Morrison Use: Private Elevation: Ground level

NEW JERSEY - continued Mt. Laurel Township Near Exit 4, N. J. Turnpike Service: None Size: 100' x 100' Ownership: Cresco Builders, Inc. Use: Commercial Elevation: Ground level Neptune Jersey Shore Medical Center -Fitkin Hospital Service: None Size: 75' x 75' Ownership: Hospital Use: Emergency Elevation: Ground level #New Brunswick Johnson & Johnson Service: None Size: 100' x 100' Ownership: Private Use: Private Elevation: Ground level New Brunswick Pepsi-Cola Bottling Co. Heliport Service: None Size: 70' x 100' Ownership: Private Use: Private/limited Elevation: Ground level \*New Brunswick Squibb Helistop Georges Road Service: None Size: 330' x 200' Ownership: E. R. Squibb & Sons Use: Private/limited Elevation: Ground level #Newark Newark Helipad 1at 40/42 long 74/10 Service: Size: 85' x 85' Ownership: Public Use: Public Elevation:

#### NEW JERSEY - continued

Newark Port Newark Administration Building lat 40/42 long 74/09 Service: 40' x 45' Size: Ownership: Port of New York Authority Use: Private Elevation: Newark Newark Dock Heliport lat 40/44 long 74/10 Service: Size: Ownership: Public Public Use: Elevation: #Newark Essex Generating Station Service: 75' x 75' Size: Ownership: Public Service Electric & Gas Co. Use: Private Elevation: Ground level New Vernon Schneper Service: None Size: 100' x 100' Ownership: Private Private Use: Elevation: Ground level New Vernon Still Pond Heliport Younge Road Service: Size: 600' x 200' Private Ownership: Private Use: Elevation: Ground level North Plainfield Great Eastern Mills Store Service: None 75' x 75' Size: Ownership: Private Private

Use:

Elevation: Ground level

#01d Bridge
Perth Amboy Water Co. Heliport
Service:
Size: 100' x 100'
Ownership: Perth Amboy Water Co.
Use: Private
Elevation: Ground level

Oradel1

Bendelius Heliport 1 mi. N of Bergen County Hospital Service: None Size: 75' x 75' Ownership: Private Use: Private Elevation: Ground level

# Oyster Creek

Oyster Creek Helistop Service: None Size: 250' x 300' Ownership: Private Use: Private Elevation: Ground level

# Paramus

Great Eastern Mills Store Service: None Size: 100' x 100' Ownership: Private Use: Private Elevation: Ground level

# Paramus

ITT Data Processing Plant Heliport Route 17 & Garden State Parkway Service: None Size: 150' x 300' Ownership: Private Use: Commercial Elevation: Ground level

# #Parlin

E. I. DuPont DeNemours Heliport #1 Service: Size: 75' x 75' Ownership: Private Use: Private Elevation: Ground level

#### NEW JERSEY - continued

#Parlin
E. I. DuPont DeNemours Heliport #2
Service:
Size: 100' x 100'
Ownership: Private
Use: Private
Elevation: Ground level

Pennington Twin Pine lat 40/18 long 74/46 Service: Size: Ownership: Private Use: Private Elevation:

#Pennsville
 Service:
 Size: 100' x 100'
 Ownership: Jendel Corporation
 Use: Private
 Elevation: Ground level

Pennsville Winslow Farm Service: Wind sock Size: 100' x 100' Ownership: Winslow Farm Use: Private Elevation: Ground level

#Perth Amboy
Hess Oil Company Heliport
Service:
Size: 100' x 100'
Ownership: Hess Oil Co.
Use: Private
Elevation: Ground level

#Perth Amboy Chevron Oil Company Heliport #1 Perth Amboy Refinery Complex Service: Size: 100' x 100' Ownership: Chevron Oil Company Use: Private Elevation: Ground level

#Perth Amboy Chevron Oil Company Heliport #2 Perth Amboy Refinery Complex Service: Size: 100' x 100' Ownership: Chevron Oil Company Use: Private Elevation: Ground level

#Perth Amboy

Chevron Oil Company Heliport #3 Perth Amboy Refinery Complex Service: Size: 100' x 100' Ownership: Chevron Oil Company Use: Private Elevation: Ground level

# #Perth Amboy

Chevron Oil Company Heliport #4 Perth Amboy Refinery Complex Service: Size: 100' x 100' Ownership: Chevron Oil Company Use: Private Elevation: Ground level

#Perth Amboy

Chevron Oil Company Heliport #5 Perth Amboy Refinery Complex Service: Size: 100' x 100' Ownership: Chevron Oil Company Use: Private Elevation: Ground level

#Pine Valley
Pine Valley Golf Club
Service:
Size: 100' x 100'
Ownership: Pine Valley Golf Club
Use: Private
Elevation: Ground level

# #Point Pleasant

Point Pleasant Hospital Heliport Service: None Size: 75' x 75' Ownership: Private Use: Private/emergency Elevation: Ground level

#### NEW JERSEY - continued

#Pompton Lakes Service: Size: 100' x 100' Ownership: E. I. DuPont Nemours Use: Private Elevation: Ground level

#Port Reading
Hess Oil Company Heliport
Service:
Size: 100' x 100'
Ownership: Hess Oil Company
Use: Private
Elevation: Ground level

\*Port Republic

St. Johns' Landing Service: Size: 500' x 200' Ownership: Clarence C. Hanselman Use: Private/limited Elevation: Ground level

#### Princeton

Carnevale	
Service:	None
Size:	200' x 700'
Ownership:	Private
Use:	Private
Elevation:	Ground level

#### Princeton

Educational Testing Service Service: None Size: 75' x 75' Ownership: Private Use: Private Elevation: Ground level

Princeton

RCA Princeton Heliport Service: Fuel 80/87, 100/130 Size: 200' x 50' Ownership: RCA Use: Private Elevation: Ground level

# #Ramsey Skinner's Salted Nuts Service: Size: 75' x 75'

Ownership: Skinner's Salted Nuts Use: Private Elevation: Ground level

-99-

RamseyRidgefield ParkTennessee Gas Transmission Co. HelistopLambros HeliportService:NoneService:Size:75' x 75'Size:Ownership:PrivateOwnership:Use:PrivateUse:Elevation:Ground levelElevation:

Raritan

Ortho Pharmacutical Corp. Heliport Route 202 Service: None Size: 200' x 300' Ownership: Ortho Pharmacutical Co.

Use: Private Elevation: Ground level

Ridgefield

River Road Heliport

Service: Size: 75' x 75' Ownership: Lowe Paper Company Use: Commercial Elevation: Ground level

## Ridgefield

Pfister Chemical Works Helistop Service: None Size: 75' x 75' Ownership: Private Use: Private Elevation: Ground level

# #Ridgefield

Service: Size: 75' x 75' Ownership: Rayette-Faberge, Inc. Use: Private Elevation: Ground level

# #Ridgefield Boro

Bergen Generating Station Service: Size: 75' x 75' Ownership: Public Service Electric & Gas Co. Use: Private Elevation: Ground level

# NEW JERSEY - continued

Ridgefield Park Lambros Heliport Service: Size: 150' x 150' Ownership: Geo. Lambros, Jr. Use: Commercial Elevation: Ground level

# #Ringwood

Dept. of Conservation and Economic Development Service: Size: 100' x 100'

Ownership: Private Use: Public Elevation: Ground level

Rosedale Carnevale Helistop Service: None Size: 100' x 100' Ownership: Private Use: Private Elevation: Ground level

Rutherford Rutherford Heliport 176 Park Avenue Service: Size: 200' x 200' Ownership: Municipal Use: Commercial/limited Elevation: Ground level

#### #Salem

Cooper River Development Co. Heliport Service: Size: 75' x 75' Ownership: Cooper River Developm Use: Public Elevation: Ground level

# #Salem Salem County Memorial Hospital Service: Size:

Ownership: County Use: Emergency Elevation: Ground level



Kalispell General Hospital Heliport-the first designated, designed and approved by the Montana Aeronautics Commission under the Montana Hospital Heliport Program.



Michigan's Superior Ambulance Service, Inc. is the first land ambulance company to operate a helicopter. Equipped to handle cardiac arrest emergencies and coronary care transfers, the helicopter can replace four ground ambulances.

> SEINE Rese IMEDICAL CENTIER HELI-DAB

Patient arrives by Helicab on Santa Rosa's rooftop heliport-San Antonio, Texas. A typical minimum cost, ground level heliport-Sierra Hospital, Sonora, California.





An ambulance helicopter lands at DC General Hospital-one of two civilian hospital heliports in the Nation's Capital-the other heliport is at the Washington Hospital Center.



With an available exit-rooftops can become heliports-St. Mary's Hospital heliport--Kankakee, Illinois.

#### HOSPITAL HELIPORTS

#### ALASKA

Providence Hospital 3200 Providence Avenue Anchorage, 99504

PHS Alaska Native Hospital Dillingham, 99576

#### ARIZONA

John C. Lincoln Hospital 9211 North 2nd Street Phoenix, 85020

Tucson Medical Center 5301 East Grant Road Tucson, 85716

#### CALIFORNIA

Methodist Hospital of Southern California Huntington Drive & Holly Avenue Arcadia,

Mono Medical Center Bridgeport,

Eureka General Hospital H & Harris Street Eureka,

\*Glendale Sanitorium Glendale,

Sierra-Nevada Memorial Hospital P. O. Box 1029 Grass Valley,

\*Indio Commercial Hospital Indio,

Loma Linda University Hospital Loma Linda,

Memorial Hospital Long Beach,

Childrens Hospital of L. A. 4650 W. Sunset Los Angeles,

Hoag Memorial Hospital Coast Highway & Newport Blvd. Newport Beach, 92660

Tri-City Hospital 4002 Vista Way Oceanside, 92054

St. John's Hospital 333 N. F Street Oxnard,

Mercy Hospital of Redding, Inc. Clairmont Heights Redding, 96001 CALIFORNIA - continued Crossmont Hospital San Diego,

> Scripps Hospital San Diego,

U. S. Public Health Service Hospital 15th Avenue and Lake Street San Francisco,

Santa Monica Hospital 1250 - 16th Street Santa Monica,

Sierra Hospital 179 So. Fairview Lane Sonora, 95370

Little Company of Mary Hospital 4101 Torrance Blvd. Torrance,

COLORADO Aspen Valley Hospital Aspen,

DELAWARE \*Wilmington Medical Center P. O. Box 1668 Wilmington,

DISTRICT OF COLUMBIA \*Cafritz Memorial Hospital 1310 Southern Avenue, S. E.

> D. C. General Hospital 19th & Massachusetts Ave., S. E.

\*Hadley Memorial Hospital 4601 Nichols Avenue, S. W.

\*Providence Hospital 1150 Varnum, N. E.

Walter Reed General Hospital 6825 - 16th Street, N. W.

Washington Hospital Center W. of 1st St. & Michigan Ave., N. W.

#### FLORIDA

Holy Cross Hospital Broward County,

Lakeland Hospital Lakeland,

Baptist Hospital 8900 N. Kendall Drive Miami,

Jackson Memorial Hospital 1700 N. W. 10th Avenue Miami,

#### HOSPITAL HELIPORTS - continued

#### FLORIDA - continued Mercy Hospital 3663 S. Miami Avenue Miami.

Mt. Sinai Hospital 4300 Alton Road Miami Beach,

St. Francis Hospital 250 W. 63rd Street Miami Beach,

Osteopathic General Hospital 1786 NE 163rd Street North Miami Beach,

GEORGIA South Fulton Hospital Cleveland Avenue East Point,

> Memorial Hospital Savannah,

#### IDAHO

Latter-Day Saints Hospital 900 Memorial Drive Idaho Falls,

ILLINOIS Copley Memorial Hospital Aurora,

St. Joseph's Hospital Bloomington,

Carthage Hospital Carthage,

\*Michael Reese Hospital 2929 S. Ellis Chicago,

Cook County Hospital 1835 W. Harrison Street Chicago,

Central Hospital Clifton,

Fairbury Hospital Fairbury,

Northwestern Illinois Community Hospital Galena,

Geneseo Hospital Geneseo,

Harvard Community Hospital Harvard,

ILLINOIS - continued Hoopston Hospital Hoopston,

St. Joseph's Hospital Joliet,

Silver Cross Hospital 600 Walnut Street Joliet,

Riverside Hospital Kankakee,

St. Mary's Hospital 150 S. 5th Avenue Kankakee,

Kewanee Public Hospital Kewanee,

McHenry County Hospital McHenry,

McDonough County Hospital Macomb,

\*Mendota Hospital Mendota,

Morris Hospital Morris,

Morrison Community Hospital Morrison,

\*Edward Hospital Naperville,

Evangical Hospital Association of Chicago Oaklawn,

Paxton Community Hospital Paxton,

Proctor Hospital 5409 N. Knoxville Ave. Peoria,

St. Francis Hospital Peoria,

Rockford Memorial Hospital Rockford,

St. Anthony's Hospital Rockford,

Sandwich Community Hospital Sandwich,

St. Margarets Hospital Spring Valley,

#### HOSPITAL HELIPORTS - continued

ILLINOIS - continued Community General Hospital Sterling,

\*Iroquois Hospital Watseka,

#### INDIANA

Indiana University Medical Center 1100 W. Michigan Street Indianapolis,

\*Methodist Hospital of Indiana, Inc. 1604 North Capital Avenue Indianapolis,

## KENTUCKY

Univ. of Kentucky Medical Center Lexington,

#### LOUISIANA

Lady of the Sea General Hospital P. O. Box 68 Galliano,

Kaplan Memorial Hospital Kaplan,

Lake Charles Memorial Hospital Lake Charles,

West Jefferson General Hospital 4500 - 11th Street Marrero, Jefferson Parish,

Lakewood Hospital, St. Mary Parish P. O. Box 2308 Morgan City, 70380

Alton Ochsner Foundation Hospital 1514 Jefferson Highway New Orleans,

Southern Baptist Hospital 2700 Napoleon Avenue New Orleans.

Plaquamine Parish Hospital Port Sulphur,

#### MARYLAND

Baltimore City Hospital 4940 Eastern Avenue Baltimore, 21224

Greater Baltimore Medical Center 6701 North Charles Street Baltimore, 21204

Bethesda Naval Medical Rockville Pike Bethesda, MARYLAND - continued Sacred Heart Hospital 900 Seton Drive Cumberland, 21502 \*Physicians Memorial Hospital La Plata, MASSACHUSETTS U. S. Public Health Service Hospital 77 Warren Street Boston, Salem Hospital Salem, MICHIGAN University Hospital Ann Arbor, \*St. John's Hospital 22101 Moross Detroit, Botsford Hospital 28050 Grand River Farmington, Garden City Hospital 6245 Inkster Road Garden City, 48135 \*Lynn Hospital 25750 West Outer Drive Lincoln Park, \*Outer Drive Hospital 26400 West Outer Drive Lincoln Park, St. Mary's Hospital 36475 West 5 Mile Livonia, \*Pontiac Osteopathic 50 No. Perry Pontiac, \*Mercy Hospital Port Huron, Clinton Memorial Hospital 805 South Oakland St. St. John's, 48879 \*Saline Hospital Saline, Seeway Hospital 5450 Fort Street Trenton,

Annapolis Hospital 33155 Annapolis Wayne,

#### HOSPITAL HELIPORTS - continued

MICHIGAN - continued Wayne County General Hospital Westland,

Wyandotte General Hospital 2331 Van Alstyne Blvd. Wyandotte,

\*Beyer Memorial Hospital 28 South Prospect Street Ypsilanti, 48197

\*Ridgewood Osteopahtic 10000 Geddes Road Ypsilanti,

#### MISSOURI

Missouri Baptist Hospital 3015 North Ballas Road St. Louis,

St. John's Mercy Hospital 615 South New Ballas Road St. Louis,

#### MONTANA

\*Soldier's Home P. O. Box 250 Columbia Falls,

Cut Bank Memorial Hospital Cut Bank,

State Prison Infirmary Deer Lodge,

State Pulmonary Disease Hospital Galen,

\*Montana Deaconess Hospital 1101 26th Street South Great Falls, 59401

Kalispell General Hospital 723 5th Avenue E. Kalispell, 59901

Laurel Animal Hospital Laurel,

\*Saint Patrick Hospital 500 West Broadway Missoula, 59801

\*Whitefish Hospital Whitefish,

NEBRASKA \*Aurora Memorial Hospital Aurora,

\*Beatrice Hospital Beatrice, NEBRASKA - continued \*Fremont Hospital Fremont,

> \*Lutheran Hospital Grand Island,

> \*Veterans Hospital Lincoln,

Douglas County Hospital 4102 Woolworth Avenue Omaha,

\*University of Nebraska College of Medicine 42nd Street and Dewey Avenue Omaha, 68105

\*Veterans Hospital 4101 Woolworth Avenue Omaha,

\*Seward Hospital Seward,

NEW JERSEY Deborah Hospital Browns Mills,

> St. Barnabas Medical Center Livingston,

Fitkin Hospital Neptune,

Point Pleasant Hospital Point Pleasant,

Salem County Memorial Hospital Salem and Woodstown Salem, 08079

#### NEW YORK Albany Medical Center

New Scotland Avenue Albany,

Peninsula General Hospital 51-15 Beach Channel Drive Edgemere,

\*Mid Island Hospital Long Island,

Meadowbrook Hospital P. O. Box 175 Long Island, East Meadow,

U. S. Public Health Service Hospital Bay Street & Vanderbilt Avenue Staten Island,

#### HOSPITAL HELIPORTS - continued

NORTH CAROLINA Cape Fedr Memorial Hospital Wilmington,

NORTH DAKOTA Trinity Hospital Minot,

#### OHIO

Bedford Municipal Hospital 44 Blain Street Bedford,

Good Samaritan Hospital 1425 W. Fairview Dayton, 45406

St. Elizabeth Hospital 601 Miami Blvd., West Dayton, 45408

Memorial Hospital Linden & Mobel Lima,

Lodi Community Hospital 225 Elyria Street Lodi,

Shelby General Hospital 1006 Collegiate Drive Marietta,

Medina Community Hospital Akron Road Medina,

<u>OHIO - continued</u> Fisher-Titus Memorial Hospital Benedict Avenue Norwalk,

Allen Memorial Hospital 200 W. Lorain Street Oberlin,

Wadsworth Municipal Hospital 147 Garfield Street Wadsworth,

Southern Lorain County Hospital Dickson Street Wellington,

Willard Municipal Hospital 801 Woodbine Street Willard,

#### OKLAHOMA

\*St. Anthony Hospital NW 10th and Lee Oklahoma City, OREGON Pendleton Community Memorial Hospital Pendleton, \*Providence Hospital Portland, Woodland Park Hospital 10300 N. E. Hancock Street Portland, Salem General Hospital 665 Winter Street, S. E. Salem, 97301 PENNSYLVANIA Lower Bucks County Hospital Bristol, Holy Spirit Hospital Camp Hill, Chester County Hospital Chester, Coatesville Hospital 300 Strode Avenue Coatesville, 19320 Riddle Memorial Hospital Rt. 1, Baltimore Pike Media, 19063 Lankenau Hospital Lower Marion Township Montgomery County, Nazareth Hospital North Philadelphia, \*St. Agnes Hospital Philadelphia, Woman's Medical College of Pennsylvania 3300 Henry Avenue Philadelphia, 19129 Phoenixville Hospital Phoenixville, Pottstown Medical Center

Pottstown,

Valley Forge General Hospital Valley Forge,

#### TEXAS

Physicians Hospital 711 West Randol Mill Road Arlington,

Parkview General Hospital Corpus Christi,

#### HOSPITAL HELIPORTS - continued

TEXAS - continued Glenview Hospital 7501 Glenview Drive Fort Worth,

Great Southwest General Hospital 44 Duncan Perry Road Grand Prairie,

\*Hospital in the Pines P. O. Box 357 Lone Star,

Baptist Memorial Hospital 111 Dallas Street San Antonio, 78205

Brooke Army Medical Center San Antonio,

Methodist Hospital Louis Pasture & Wm. Mayo Drives San Antonio,

Santa Rosa Medical Center P. O. Box 7330, Station A San Antonio, 78207 VIRGINIA Wytheville Hospital U. S. Highway #11 Wytheville,

WASHINGTON Island Hospital Anacortes,

> Olympic Memorial Hospital 939 Caroline Street Port Angeles, 98362

Northwest Hospital 1551 N. 120th Street Seattle,


\*Virginia Mason Hospital 1111 Terry Avenue Seattle, 98101

United General Hospital Rt. 4, Box 552A Sedro-Woolley, 98284

Twisp Medical Center Twisp, 98856

\* Indicates proposed

The modern Missouri Baptist Hospital heliport-St. Louis, Missouri.





U.S. Public Health Service Hospital heliport-Staten Island, New York.



Cumberland, Maryland's Sacred Heart Hospital heliport serves accident cases from the surrounding Blue Ridge Mountain area.



Nearing completionthe rooftop heliport at Baptist Memorial Hospital, San Antonio, Texas.



In a Joliet, Illinois residential, this 50' by 50' heliport is located near the emergency entrance at St. Joseph Hospital.



A helicopter brings a burn victim to the St. Barnabas Medical Center's Hyperbaric Chamber, Livingston, N. J.-one of the 12 hospital burn centers in the country.



In an emergency, the hospital lawn becomes an "instant" heliport.

#### NEW JERSEY - continued Sayreville Hercules Parlin Helistops A & B Service: Size: 2 75' circular pads Ownership: Private Use: Private/limited Elevation: Ground level Sayreville National Lead Helistop Service: None Size: 75' x 75' Ownership: Private Use: Private Elevation: Ground level #Sewaren Shell Oil Company Heliport Service: Size: 75' x 75' Ownership: Shell Oil Company Use: Private Elevation: Ground level Smithville Smithville Inn Heliport Service: None Size: 100' x 150' Ownership: Private Use: Private Elevation: Ground level Somerville Duke Farms Heliport R. D. #1 Service: None Size: 110' x 120' Ownership: Port of N. Y. Authority Use: Private Elevation: Elevated #Somerville Mack Helistop 1at 40/35 long 74/40 Service: Size: 100' x 100' Ownership: Mack Trucks, Inc. Use: Private Elevation: Ground level

### NEW JERSEY - continued

Somerville Somerset Helipad lat 40/37 long 74/40 Service: Size: Ownership: Private Use: Private Elevation: South Amboy National Lead Helistop Service: None 75' x 75' Size: Ownership: Private Use: Private Elevation: Ground level Spring Lake

Engle Heliport Service: Size: Ownership: Use: Elevation: Ground level

None 100' x 100' Private Private

#Stafford Service: Size: 75' x 75' Ownership: Richard Switlik Use: Private Elevation: Ground level

Stanton Bartsch Helistop Service: None 75' x 75' Size: Ownership: James R. Bartsch Use: Private Elevation: Ground level

Sussex Sussex Heliport lat 41/12 long 74/37 Service: Size: Ownership: Private Use: Private Elevation:

### NEW JERSEY - continued

### Teterboro

#### Pepsi-Cola Bottling Co. Heliport Service: None Size: 70' x 100' Ownership: Private Use: Private/limited Elevation: Ground level

### Teterboro

Teterboro Airport Heliport Service: Size: Ownership: Public Use: Public Elevation: Ground level

### Trenton

Briehler Heliport Service: None Size: 350' x 100' Ownership: Private Use: Commercial Elevation: Ground level

### #Trenton

Congoleum-Nairn, Inc. Heliport Service: Size: 85' x 85' Ownership: Congoleum-Nairn, Inc. Use: Private Elevation: Ground level

## Trenton

Congo Helistop lat 40/15 long 72/42 Service: Size: Ownership: Private Use: Private Elevation:

### Trenton

Hopatcong Helistop Box 1889 Service: None Size: 75' x 75' Ownership: Private Use: Private Elevation: Ground level

### NEW JERSEY - continued

Trenton Mercer County Heliport Service: Size: Ownership: Public Use: Elevation: Ground level Trenton New Jersey State Fair Heliport P. O. Box 669 Service: None Size:

Ownership: Use: Elevation: Ground level

Trenton Trenton City Service: Size: Ownership: State Use:

None 100' x 100' Commercial Elevation: Ground level

Union Green Lane Service: None Size: Use:

120' x 240' Ownership: Elizabethtown Consolidated Gas Co. Private Elevation: Ground level

#### Union Union County Heliport lat 40/42 long 74/18 Service: 125' x 125' Size: Ownership: Jacobson Manufacturin Company, Inc. Use: Private

Elevation: Ground level

### #Union

Service:		
Size:	100' x 100'	
Ownership:	Coach & Paddock,	Inc.
Use:	Public	
Elevation:	Ground level	

EW JERSEY - continued

arren County iberty Township g-Rotors Helistop Service: None Size: 75' x 75' Ownership: Ag-Rotors Use: Private Elevation: Ground level ayne Township ayne Office Helistop Service: None Size: 100' x 100' Ownership: American Cyanamid Co. Use: Private Elevation: Ground level Weehawken Lincoln Tunnel Heliport 500 Boulevard East Service: Size: 100' x 120' Ownership: Port of N. Y. Authority Rowe International, Inc. Heliport Use: Private Elevation: Elevated West Berlin Standard Electric Mfg. Co. Heliport Service: None Size: 75' x 75' Ownership: Private Use: Private Elevation: Ground level West Orange NJARNG Heliport Service: Size: 100' x 100' Ownership: NJARNG Use: Military Elevation: Ground level West Orange Pleasantdale Farm Heliport Service: None Size: 75' x 75' Ownership: Private Private Use: Elevation: Ground level

### NEW JERSEY - continued

#West Windsor Service: 75' x 75' Size: Ownership: Alfred L. Perrine Private Use: Elevation: Ground level #West Windsor Service: 75' x 75' Size: Ownership: AgRotors, Inc. Private Use: Elevation: Ground level #Westville None Service: 85' x 85' Size: Ownership: Texaco, Inc. Private Use: Elevation: Ground level #Whippany Service: None Size: 100' x 100' Ownership: Rowe International, Inc. Private Use: Elevation: Ground level Whippany Landing Strip Route 10 Service: Size: 150' x 150' Ownership: Suburban Propane Gas Co. Private Use: Elevation: Ground level Whitehouse Ryland Inn Heliport Route 22 Service: Size: 400' x 170' Ownership: Private Use: Commercial Elevation: Ground level #Willingboro Service: 75' x 75' Size: Ownership: Levitt & Sons Use: Public Elevation: Ground level

#### NEW JERSEY - continued NEW MEXICO - continued #Woodbridge Albuquerque Tenneco Chemical Heliport Helispot Rancho de Albuquerque Service: 5 mi. N of Albuquerque 100' x 100' None Size: Service: Tenneco Chemical, Inc. 100' x 100' Ownership: Size: Ownership: William P. Cutter Use: Private Elevation: Ground level Private Use: Elevation: Ground level Woodbridge Ronson Heliport Albuquerque Albuquerque Municipal Airport-Helipor Service: None Fuel, major/minor Size: 75' x 75' Service: Ownership: Private repairs Use: Public Size: Elevation: Ground level Municipal Ownership: Use: Commercial Elevation: Ground level #Woodbridge Township Sewaren Generating Station Service: Albuquerque 75' x 75' Size: Albuquerque Sunport Ownership: Public Service lat 35/03 long 106/36 Electric & Gas Co. Service: Private Size: Use: Elevation: Ground level Ownership: Public Use: Public #Yardville Elevation: Katex Manufacturing Company Service: None Las Cruces 150' x 300' Size: Las Cruces Heliport Ownership: Private lat 32/18 long 106/45 Use: Private Service: Size: Elevation: Ground level 75' x 75' Ownership: City of Las Cruces Yardville Use: Public Elevation: Ground level Service: Size: 75' x 75' Stauffer Chemical Co. Ruidoso Ownership: Use: Private Ruidoso Municipal Heliport Elevation: Elevated lat 33/21 long 105/39 Service: Size: NEW MEXICO Ownership: Public Albuquerque Use: Public Elevation: Coronado Heliport 3 mi. N of City Santa Fe Service: Santa Fe County Municipal Helipad Size: lat 35/37 long 106/05 Ownership: Service: Use:

Elevation:

-104-

Size: Ownership:

Use: Elevation: Public Public NEW MEXICO - continued Silver City Me-Own Heliport lat 33/14 long 108/02 Service: Fuel 80 Size: Ownership: Public Use: Public Elevation: NEW YORK Albany Albany Medical Center New Scotland Avenue Service: Size: Ownership: Private Use: Emergency Elevation: Albany Mall Heliport So. Museum Building, Governor's Drive Service: Size: 170' x 214' Ownership: N. Y. State Office of General Services Use · Private Elevation: Rooftop Amityville Zahns Airport Heliport 2.5 mi. NE of Amityville Service: Fuel 80, 100, repairs Size: Ownership: Zahns Airport, Inc. Use: Public Elevation: Batavia Genesee County Heliport Service: Size: Ownership: Public Use: Public Elevation: Bay Park Bay Park Marina Helipad Service: Size: Ownership: Public Use: Public Elevation:

# NEW YORK - continued

Bohemia Dayton T. Brown, Inc. Heliport Service: Size: Ownership: Private Use: Private Elevation: Ground level Buffalo Butler Volkeswagen, Inc. Heliport 1200 Main Street Service: 30' diameter Size: Butler Volkswagen, Inc. Ownership: Use: Private Elevation: Rooftop Buffalo Robert D. Beach Heliport Grand Island Service: 75' diameter Size: Ownership: R. D. Beach Use: Public Elevation: Ground level Buffalo Fantasy Island Heliport Grand Island Service: None 100' x 100' Size: Ownership: Private Use: Elevation: Buffalo Hunts Helipad Grand Island Service: Size: Ownership: Private Use: Private Elevation: Buffalo Greater Buffalo International Heliport Service: Size: Ownership: Public Public Use: Elevation: Ground level

Buffalo C Heussler Heliport T 3559 Lake Shore Road 1 by Bethlehem Steel Corp. offices Service: Fuel 80/87, maintenance hangar, storage, Bell & FAA authorized repair Size: 200' x 200' Ownership: Heussler Helicopter Corp. Use: Private C Elevation: Ground level J

### \*Buffalo

Higgins-Buffalo Heliport Service: Size: 50' x 50' Ownership: William Higgins & Sons Use: Private Elevation: Ground level

### Buffalo

Niagara Frontier Division P. O. Box 1 Service: Size: Ramp Ownership: Bell Aerospace Corp. Use: Private Elevation: Ground level

### Buffalo

Niagara Frontier Port Authority Service: Size: Ownership: Public Use: Public Elevation: Ground level

#### Buffalo

Sattler's Heliport lat 42/57 long 78/52 Service: Fuel 100/130, repairs Size: Area behind garage Owmership: Private Use: Private Elevation: Ground level

### Calverton

Grumman Peconic RV Paint Service: Size: Ownership: Public Use: Public Elevation:

#### NEW YORK - continued

Canandaigua Troop E Heliport lat 42/58 long 77/20 Service: Size: Ownership: Public Use: Public Elevation: Cheektowaga Joseph Lumber Company Heliport #2 1 mi. N of City Service: Size: Joseph Lumber Co. Ownership: Use: Private Elevation: Ground level College Point, Queens Traulsen-College Point Helistop Service: 60' x 60' Size: Ownership: Private Use: Private Elevation: Rooftop Depew Depew/Lancaster Helicopter Plaza Service: Size: Ownership: Private Use: Private Elevation: Depew Joseph Lumber Company Heliport #1 4 mi. SE of Buffalo Airport Service: Size: 150' x 100' Joseph Lumber Co. Ownership: Private Use: Elevation: Ground level East Amherst Amherst Heliport Service: Size: Ownership: Use: Elevation:

East Meadow Meadowbrook Hospital Helipad Service: None Size: Ownership: Meadowbrook Hospital Use: Emergency Elevation: East Rockaway, Nassau County Bay Park Marina Helipad Service:

Size: 80' x 60' Ownership: Nassau County Police Use: Private Elevation: Ground level

East Syracuse Timbello Heliport

2.0 mi. S of E. Syracuse Service: Fuel 80, 100, FAA & Bell approved shop Size: 100' x 100' Ownership: Joseph W. Timbello Use: Timbello Helicopter Service Elevation: Ground level

Edgemere

Peninsula General Hospital Heliport 51-15 Beach Channel Drive Service: Size: 50' x 50' Ownership: Peninsula General Hospital Ownership: Lever Company Use: Emergency Elevation: Ground level

Elmont, L. I. Belmont Park Helistop Service: Size: 75' x 40' Ownership: New York Racing Assn. Use: Private Elevation:

Farmingdale

Republic Aviation Div. Heliport Service: Size: Ownership: Fairchild Hiller Corp. Use: Private Elevation: Ground level

NEW YORK - continued

Fulton Fulton Municipal lat 43/21 long 76/23 Service: Size: Public Ownership: Use: Public Elevation:

Hamburg Heussler Heliport lat 42/47 long 78/50 Service: Size: -70' circle Ownership: Heussler Helicopter Corp. Use: Private Elevation: Ground level

Hamburg Leisureland Heliport lat 42/44 long 78/51 Service: Size: 50' x 50' Ownership: Airways Leisureland Inn Use: Private Elevation: Ground level

Hempstead Hempstead Plaza Heliport Near Clinton St. & Fulton Avenue Service: Size: 85' x 156' Use: Public Elevation: Rooftop

Hopewell Junction IBM Helipad Service: Size: 100' x 100' Ownership: IBM Corp. Use: Private/limited Elevation: Ground level

Islip MacArthur Heliport Service: Size: Ownership: Public Public Use: Elevation: Ground level

Jamestown Macadam Company Heliport lat 42/06 long 79/15 Service: Size: 60' x 70' Ownership: Jamestown Macadam Co. Use: Private Elevation:

### Jericho

Bomar, Inc. Helistop lat 40/46 long 73/32 Service: Size: 40' x 60' Ownership: Bond-Margolis Projects Use: Private Elevation: Ground level

### Kingston

IBM Helipad Service: Size: 100' x 100' Ownership: IBM Corp. Use: Private/limited Elevation: Ground level

### Lakewood

Lakewood Motel Heliport lat 42/06 long 79/19 Service: Size: Ownership: Private Use: Private Elevation:

### Lakewood

Yorktown Industries Inc. Helipad lat 42/06 long 79/19 Service: Size: Ownership: Private Use: Private Elevation:

#### Liverpool

Cross Roads Heliport 1at 43/08 long 76/12 Service: Size: Ownership: Private Use: Private Elevation:

### NEW YORK - continued

Liverpool Franklin Engine Heliport Service: Size: 50' x 50' Ownership: Franklin Engine Co. Use: Franklin & Omega Aircraft Corp. Elevation: Ground level

Long Island Bethpage Grumman Aircraft Engineering Corp. Service: Size: Airport Ownership: Grumman Aircraft Use: Private/commercial Elevation: Ground level

\*Long Island Capri Beach Club Service: Size: 100' x 100' Ownership: Private Use: Public Elevation: Ground level

\*Long Island Kings Grant Manor Service: Size: 100' x 100' Ownership: Private Use: Public Elevation: Ground level

\*Long Island Mid Island Hospital Service: Size: 100' x 100' Ownership: Private Use: Public Elevation: Ground level

\*Long Island Sunnyside Industrial Park Service: Size: 100' x 100' Ownership: Private Use: Public Elevation: Ground level

#### NEW YORK - continued NEW YORK - continued \*Long Island City New York City Pepsi-Cola Bottling Company Heliport Freedomland Heliport Service: None Service: None Size: 70' x 100' Size: 121' x 113' Ownership: Butler Aviation Ownership: Private Use: Limited/private Private Use: Elevation: Ground level Elevation: Ground level \*Middletown New York City New York State Division of State Police Police Headquarters Building Service: Lighting Service: Size: 100' x 75' Size: Ownership: New York State Police Ownership: N. Y. C. Police Dept. Use: Private Private Use: Elevation: Ground level Elevation: Rooftop Mineola New York City Roosevelt Field Heliport East 61st Street Heliport Service: Service: Size: 100' Size: Ownership: Roosevelt Field, Inc. Ownership: City of N. Y., Dept. of Use: Marine and Aviation Public Elevation: Ground level Public Use: Elevation: Mount Vernon Pepsi-Cola Bottling Co. Heliport New York City Service: None Evers Heliport Size: 70' x 100' 12 mi. NE of Empire State Bldg. Ownership: Butler Aviation Fuel 80, repairs Service: Use: Private/limited 100' x 100' Size: Elevation: Ground level Carl Evers Ownership: Private/commercial Use: \*New York City Elevation: Ground level Aeroflex Corporation 560-566 W. 42nd Street New York City Service: Governors Island Army Heliport Size: 60' x 80' 5 mi. SSW of Empire State Bldg. Ownership: Aeroflex Corporation Service: None Use: 50' x 250' Private Size: Elevation: Ownership: Federal Elevated Use: U. S. Army New York City Elevation: Ground level Bayonne Bridge Heliport Service: New York City Size: New York City Heliport (Municipal) 100' Ownership: Public J.F.K. Int'l Airport, Vicinity Gate Use: Private 1D, Taxiway A, Inner Perimeter Elevation: Ground level Service: Size: Ownership: New York City Porth of N. Y. Authority Use:

Elevation: Ground level

New York City Niagara Falls Bell Aerosystems Company Heliport New York City Heliport (Municipal) LaGuardia Airport Transient helicopters land N of Airport bullseye of Marine Air Terminal Service: FT, 2-way radio required Size: Service: Size: Use: Ownership: New York City Port of N. Y. Authority Use: Elevation: Ground level Niagara Falls New York City Service: Mid Town Heliport Size: West 30th Street & 12th Ownership: Service: Fuel 100, 80 Use: 2 80' x 80' pads Size: Ownership: Port of N. Y. Authority Use: Commercial Niagara Falls Elevation: Ground level Burke Heliport 6915 Buffalo Avenue New York City Service: Port Authority Downtown Manhattan Size: Heliport 111 8th Avenue Use: Service: Size: 80' x 82' Ownership: Port of N. Y. Authority Niagara Falls Use: Private Heussler Heliport Elevation: Elevated 454 Main Street New York City Size: Pan Am Building Just North of Grand Central Terminal Use: Service: None Size: 121' x 113' Ownership: Port of N. Y. Authority Niagara Falls Use: New York Airways Elevation: Elevated Service: Size: New York City Wall Street Heliport Use: Service: Size: 83' x 380' Ownership: Port of N. Y. Authority Niagara Falls Use: Private/Commercial Treadway Terrace Heliport Elevation: Ground level Service: Size: Ownership: Jack B. Johnson

NEW YORK - continued

SE Corner of Niagara Falls Municipal Fuel 80, 100, 115, 145 200' x 800' ramp Ownership: Bell Aerosystems Co. Private Elevation: Ground level Goat Island Heliport Elevation: Ground level 75' x 150' Ownership: Paul A. Burke Private Elevation: Ground level Service: Fuel 80/87 55' x 76' Ownership: Heussler Helicopters Commercial Elevation: Elevated Niagara Falls Heliport Fuel 80/87 130' Ownership: Public Public Elevation: Ground level Only open in June, July and August 75' x 150'

Private

Elevation: Ground level

Use:

L

#### Oneida

100

-

 State Police Troop "D" Heliport
 IE

 Service:
 Bo

 Size:
 100' x 75'

 Ownership:
 New York State

 Division of State Police
 Use:

 Vse:
 Private

 Elevation:
 Item Police

# \*Plainview

Kings Grant Motor Inn Helistop Service: Size: 90' x 40' Ownership: Kings Grant Motor Inn Use: Private Elevation: Ground level

### \*Plainview

Pickwick Motor Inn Helistop Exit 48, Long Island Expressway Service: Size: 80' x 80' Ownership: Pickwick Motor Inn Use: Private/Commercial Elevation: Ground level

### Plainview

Plainview Heliport Service: Size: 50' square Ownership: Private Use: Private Elevation: Ground level

### Port Jervis

7

Service: Size: Ownership: Private Use: Public Elevation: Ground level

### NEW YORK - continued

Port Washington Thomson Industries Inc. Heliport Service: Fuel 80 Size: Ownership: Thomson Industries Inc. Use: Elevation:

### Poughkeepsie IBM Boardman Road Helistop Boardman Road Laboratory Service: Size: 100' x 100' Ownership: IBM Use: Private Elevation: Ground level

Rensselaer 500 South Street Service: None Size: Ownership: John V. Warren, Inc. Use: Private Elevation: Ground level

# \*Rochester

Caley Heliport	
Service:	
Size:	140' x 150'
Ownership:	John T. Caley
Use:	Private
Elevation:	Ground level

### St. James

Gyrodyne Heliport

1.7 mi. NE of St. James Service: Size: 150' x 150' Ownership: Gyrodyne Co. Use: Private Elevation: Ground level

Schenectady Schenectady County Heliport lat 42/51 long 73/56 Service: Size: Ownership: Public Use: Public Elevation: NEW YORK - continued NEW YORK - continued Spring Valley Syracuse Clarence E. Hancock Heliport Prentice-Hall Helistop lat 41/05 long 73/58 Service: Service: Size: Size: 100' x 25' Ownership: Public Ownership: Prentice-Hall Use: Public Elevation: Ground level Private Use . Elevation: Syracuse Timbello Heliport Spring Valley Ramapo Valley Heliport 1at 43/03 long 76/04 Service: Flight School, repair 1 mi. E of Spring Valley Size: 200' x 245' Service: Fuel 100, 80 Ramapo Valley Airport Ownership: Timbello Helicopter Size: runways, 800' left-Service hand traffic when landing Use: Public active runway & grass area Elevation: Ground level S of NE/SW runway Ownership: Hangar Properties, Inc. Syracuse Use: Ramapo Valley Airport Tree Preservation Heliport Elevation: Ground level Service: Size: 125' x 125' Ownership: Tree Preservation Co. Shirley Brookhaven Helipad Use: Service: Elevation: Ground level Size: Ownership: \*Tonawanda Use: Terminal of Commerce Helipad Elevation: lat 42/59 long 78/53 Service: Staten Tsland Size: 50' x 50' U. S. Public Health Service Hospital Ownership: Wm. Higgins & Sons Bay Street & Vanderbilt Ave. Use: Private Service: Elevation: Ground level Size: 150' x 190' Ownership: Federal Jhite Plains Use: Private/emergency white Plains Heliport (Municipal) Elevation: Ground level Westchester County Airport Fuel 80, 100, 115 Service: Suffern & turbine fuel Motel on the Mountain Heliport 500' x 200' ramp area Size: lat 41/05 long 74/10 to J of Terminal Bldg. Service: County of Westchester Ownership: Size: 42' x 57' County Airport Corp. Use: Ownership: Butler Aviation Elevation: Ground level Use: Private Elevation:

### NORTH CAROLINA

Burlington Municipal Heliport lat 36/03 long 79/29 Service: Fuel 100/130 Size: Ownership: Public Use: Public Elevation:

Charlotte 1901 South Tryon Service: Fuel 100 Size: 50' x 50' Ownership: Private Use: Private Elevation: Ground level

## Charlotte

1

2

Douglas Municipal Heliport Service: Size: Ownership: Public Use: Public Elevation: Ground level

### Charlotte

Radio & TV Station WSOC Heliport Service: Size: Ownership: Carolina Broadcasting Company Use: Carolina Helicopter Company Elevation: Elevated

# Durham

Downtowner Motor Inn Service: Size: 40' x 40' Ownership: Private Use: Private Elevation: Elevated

# Hickory

A

ð

Hickory lat 35/44 long 81/23 Service: Size: Ownership: Public Use: Public Elevation:

### NORTH CAROLINA - continued

She1by Municipal Heliport lat 35/15 long 81/36 Service: Fuel 100/130 Size: Ownership: Public Use: Public Elevation: Wilmington Cape Fear Memorial Hospital Heliport Five miles east of Wilmington Service: None Size: 150' diameter Ownership: Cape Fear Memorial Hospital Emergency Use: Elevation: Ground level NORTH DAKOTA Arthur Turner Field Service: Size: 100' x 80' Ownership: Turner Helicopter Service Use: Commercial Elevation: Ground level Bismarck Bismarck Municipal lat 46/46 long 100/45 Service: Size: Ownership: Public

## Hunter

Service:	
Size:	80' x 80'
Ownership:	Turner Helico
	Service
Use:	Commercial
Elevation:	Ground level

Public

icopter

#### Minot Trinity Hospital Service: Size: Ownership: Hospital Use: Emergency Elevation:

Use:

Elevation:

```
-113-
```

### NORTH DAKOTA - continued

Tioga	
Tioga Municipal	Airport
Service:	Gas & oil
Size:	60' x 80'
Ownership:	Municipal
Use:	Private/commercial
Elevation:	Ground level

### Williston

Chandler Airpor	E.
Service:	
Size:	60' x 80'
Ownership:	Private
Use:	Private/commercial
Elevation:	Ground level

### OHIO

Akron Akron Canton Heliport Service: Size: Ownership: Public Public Use: Elevation: Ground level Akron Akron Municipal Helipad Service: Size: Ownership: Municipal Use: Public Elevation: Ground level Akron 1570 Akron-Peninsula Road Service: 100' Size: Ownership: Private Commercial Use: Elevation: Ground level \*Akron Goodyear Tire & Rubber 1144 E. Market St. Service: 70' x 53' Size: Ownership: Private

Private

Elevation: Rooftop

Use:

### OHIO - continued

Arlington Kingsdale Shopping Center Center of Upper Arlington, N. W. of downtown Columbus Service: 100' x 200' Size: Ownership: Private lise . Commercial Elevation: Ground level \*Barberton lat 41/01 long 81/36 Service: Size: 100' x 100' Ownership: Public Use: Public Elevation: Ground level Barberton Jack A. Deuber Heliport Rear of 193 Wooster Rd., N. Service: 100' x 100' Size: Ownership: Commercial Use: Commercial Elevation: Ground level Barberton Yoder Heliport 135 Snyder Avenue Service: Size: 1500' x 475' Ownership: Private Use: Private Elevation: Ground level Bedford Bedford Municipal Hospital 44 Blain Street Service: Size: Ownership: Private Use: Emergency Elevation: Ground level Bedford Heights Fisher Foods, Inc. Heliport 2323 Lakeside Avenue Service: 200' x 200' Size: Ownership: Fisher Foods, Inc. Private Use: Elevation: Ground level

21

8

Birmingham Ortner Helipad Service: Size: Ownership: Use: Elevation: Ground level

Canton Stark County Sheriff's Heliport 4500 Atlantic Blvd., N. E. Service: Size: 80' x 125' Ownership: Stark County Sheriff Use: Public Elevation: Ground level

Chagrin Falls Windsor Hospital 115 East Summit Street Service: Size: Ownership: Private Use: Emergency Elevation: Ground level

Cincinnati Amberley Village Police Station N. W. Ridge and Section Roads Service: Size: 150' x 500' Ownership: Municipal Use: Commercial Elevation: Ground level

Cincinnati Christ Hospital Mt. Auburn Avenue Service: 24 hr. operation Size: 50' x 50' Ownership: Hospital Use: Emergency Elevation: Ground level

Cincinnati City Owned Parking Lot Heliport Shearman and Dalton Streets Service: Size: 200' x 600' Ownership: Municipal Parking Lot Use: Commercial Elevation: Ground level

#### OHIO - continued

Cincinnati Heidelberg Heliport 500 Central Avenue Service: Size: Ownership: Heidelberg Distributing Co. Private Use: Elevation: Ground level Cincinnati Ival Goodman Golf Driving Range 9176 Winton Road Service: 90' x 600' Size: Ownership: Private Commercial Use: Elevation: Ground level Cincinnati 109 Eastern Avenue Service: 200' x 200' Size: Ownership: Private Commercial Use: Elevation: Ground level Cincinnati Cincinnati Municipal Airport Lunken Field Service: Size: Ownership: Use: Elevation: Ground level Cincinnati Railway Express Building Service: 10' x 10' Size: Private Ownership: Private Use: Elevation: Rooftop Cincinnati See-More Bowling Lanes Reading and Seymour Avenues Service: 300' x 300' Size: Ownership: Private Commercial Use: Elevation: Ground level

Cincinnati WCPO TV Newsport Heliport 500 Central Avenue Service: Size: Ownership: Private Use: Private Elevation: Ground level Cincinnati Western Southern Heliport Service: Lighted Size: Ownership: Private Use: Ohio Valley Airways Elevation: Ground level Cincinnati Evendale Service: Size: 300' x 500' Ownership: Avco Electronics Use: Private Elevation: Ground level Cincinnati Evendale General Electric Plant Service: Size: 300' x 400' Ownership: General Electric Co. Use: Private Elevation: Ground level Cincinnati Evendale Howard Johnson Motor Lodge Service: 200' x 150' Size: Ownership: Private Use: Commercial Elevation: Ground level leveland Jurke Lake Front Airport Heliport Service: All services Size: 100' square Ownership: City of Cleveland Use: Public Elevation: Ground level

### OHIO - continued

Cleveland Cleveland Air Service Heliport 17877 St. Clair Street Fuel, maintenance, hangar Service: 800' x 300' Size: Ownership: Private Private/public Use: Elevation: Ground level \*Cleveland Cleveland Police Department Heliport E. 152nd Street and St. Clair Service: Size: Ownership: Cleveland Police Use: under construction Elevation: Elevated Cleveland Cleveland Hopkins Helipad Cleveland Hopkins Airport Gate 9 Service: All services Size: Ownership: City Public Use: Elevation: Ground level Cleveland Cuyahoga County Airport/Heliport Service: Size: Ownership: Public Use: Public Elevation: Ground level Cleveland Meyer Heliport 18513 Euclid Avenue (160th & Euclid) Service: Size: 40' x 40' Ownership: Meyer Products, Inc. Use: Private Elevation: Rooftop Cleveland 90th Artillery Group Helipad Warrensville Station Service: Size: 90' x 90' Ownership: U. S. Army 90th Artillery Group Use: Government Elevation: Ground level

1

-

Cleveland Orange Village Richmond Road Service: None Size: 25' x 25' Ownership: Federal Use: Elevation: Ground level Columbus 3136 Trabue Road Service: Fuel 80/87, mechanics Size: 50' x 50' Ownership: Helicopter Minit-Men Use: Commercial Elevation: Ground level Columbus Columbus City Heliport Service: Size: 4 are 22' x 135' 13 are 31' x 131' Ownership: City of Columbus Use: Private Elevation: Ground level Columbus Downtown Heliport E of River, SW of downtown area Service: Size: 100' x 100' Ownership: City Use: Commercial Elevation: Ground level Columbus Nationwide Inn W side of Columbus, S of Broad St. Service: Size: 50' x 200' Ownership: Private Use: Commercial Elevation: Ground level Columbus Ohio State University Service: Fuel 100/130 Size: Ownership: Private Use: Public Elevation: Ground level

#### OHIO - continued

Columbus Ohio State University Hospital Heliport Neil Avenue Service: Size: Ownership: Hospital Use: Emergency Elevation: Ground level Columbus Fort Columbus Int'l Airport/Heliport Service: Size: Ownership: Use: Public Elevation: Ground level Dayton James M. Cox Dayton Municipal Airport Service: Size: Ownership: Municipal Use: Public Elevation: Ground level Dayton Coca Cola 901 S. Ludlow St. Service: Fuel 80, 100, 130 Size: 36' x 36' Ownership: Company Use: Commercial Elevation: Rooftop Dayton Dayton Heliport Service: Fuel 80 Size: Ownership: Private Private Use: Elevation: Dayton Good Samaritan Hospital Service: 76' x 64' Size: Ownership: Good Samaritan Hospital Emergency Use: Elevation: Rooftop

Dayton St. Elizabeth Hospital Heliport 49 Hopeland Street Service: Size: 76' x 65' Ownership: St. Elizabeth Hospital Use: Emergency Elevation: Elevated

### Elyria

Eastgate Medical Bldg. 860 East Broad Street Size: Ownership: Private Use: Private Elevation: Ground level

### Euclid

Holiday Inn - East 27981 Euclid Avenue Service: Size: 100' x 100' Ownership: Private - ITT Use: Public Elevation: Ground level

### Grafton

Residence of R. G. Thomas, M. D. 216 Robson Road Service: Size: Ownership: Private Use: Private Elevation: Ground level

#### \*Kenton

Hardin Memorial Hospital 320 N. Wayne Service: Size: Ownership: Hospital Use: Elevation:

### Lakewood

12700 Lake Avenue At lake edge Service: None Size: 44' x 40' Ownership: Private Use: Private Elevation: Elevated

#### OHIO - continued

Lima Lima Heliport lat 40/46 long 84/11 Service: Size: Ownership: Private Use: Private Elevation: (.ima Memorial Hospital Linden & Mobet Streets Service: Size: Ownership: Hospital Emergency, Ohio Use: National Guard Elevation: Lodi Lodi Community Hospital 225 Elyria Street Service: Size: Ownership: Private Use: Emergency Elevation: Ground level Marietta Shelby General Hospital

ŝ

1006 Collegiate Drive Service: Size: 100' x 120' Ownership: Hospital Use: Emergency Elevation: Ground level

Massillon Massillon Municipal Heliport 428 Erie Street Service: Size: 100' x 100' Ownership: City Use: Public Elevation: Ground level

Medina Medina Community Hospital Akron Road Service: Size: Ownership: Private Use: Emergency Elevation: Ground level

Medina Medina Medical Arts Laboratory 750 E. Washington Street Service: Size: Ownership: Private Use: Private Elevation: Ground level Norwalk Fisher-Titus Memorial Hospital Benedict Avenue Service: Size: Ownership: Private Use: Emergency Elevation: Ground level Oberlin Allen Memorial Hospital 200 W. Lorain Street Service: Size: Ownership: Private, Hospital Use: Emergency Elevation: Ground level Orville Orville Heliport 18513 Euclid Avenue Service: Size: 320' x 410' Ownership: Orville Products, Inc. Use: Private Elevation: Ground level Painesville Midway Heliport Service: Fuel 100/130 Size: 200' x 100' Ownership: Private Use: Public Elevation: Ground level Painesville lat 41/43 long 81/10 Service: Fuel 100/130 Size: 700' x 1400' Ownership: Wm. Murray Construction Champlain Street Plant Use: Private Elevation: Ground level

#### OHIO - continued

Piqua Piqua Helipad lat 40/09 long 84/18 Service: Size: Ownership: Public Use: Public Elevation: Sandusky Sandusky Heliport lat 41/27 long 82/42 Service: 170' x 100' Size: Ownership: Private Use: Elevation: Ground level Springfield Springfield Municipal Helipad lat 39/50 long 83/50 Service: Size: Ownership: Public Use: Public Elevation: Strongsville Strongsville Airpark Southeast Corner, Route 237 Gas, oil, food, phone Service: 150' x 150' Size: Ownership: Scheutzow Helicopter Corporation Use: Private/commercial Elevation: Ground level Toledo National Helipad lat 41/43 long 83/32 Service: Size: Ownership: Private Use: Private Elevation: Toledo Electric Autolite Company Service: 75' x 75' Size: Ownership: Private Use: Commercial Elevation: Rooftop

\*Toledo Spartan Corporation Heliport 320 Winthrop Street Service: Size: Ownership: Use: Elevation:

# Wadsworth Wadsworth Municipal Hospital 147 Garfield Street Size: Ownership: Private Use: Emergency Elevation: Ground level

Wellington Southern Lorain County Hospital Association Dickson Street Size: Ownership: Private Use: Private Elevation: Ground level

Whitehall Foster A. Lane W side of Big Walnut River 900 Fairway Boulevard Service: Size: 75' circle Owmership: Private Use: Private Elevation: Ground level

### Willard

Willard Municipal Hospital 801 Woodbine Street Service: Size: Ownership: Private Use: Emergency Elevation: Ground level

Youngstown Youngstown Executive Service: Size: Ownership: Private Use: Private Elevation:

#### OHIO - continued

Zanesville Holiday Inn Route 40 Service: Size: Ownership: Private Use: Private Elevation: Ground level

### OKLAHOMA

Alva Municipal Helipad Service: Size: Ownership: Public Public Use: Elevation: Ground level Bartlesville Hi Way Heliport lat 36/47 long 95/57 Service: Size: Ownership: Private Use: Private Elevation: Frederick Municipal Helipad Fuel 100/130 Service: Size: Ownership: Public Public Use: Elevation: Ground level Hobart Municipal Heliport Service: Fuel 100/130 Size: Ownership: Public Public Use:

Elevation: Ground level

Public

Holdenville

Size:

Use:

Municipal Helipad lat 35/05 long 96/26 Service:

Elevation:

Ownership: Public

-120-

### OKLAHOMA - continued

Oklahoma City Daily Oklahoma Building 4th and Broadway Service: Size: Ownership: Private Use: Private Elevation: Elevated \*Oklahoma City Fairgrounds Heliport Service: Size: Ownership: Oklahoma City Dept. of Airports Use: Public Elevation: Ground level \*Oklahoma City First Nat'l Building Heliport Atop 1st Nat'l Bank & Trust Co. Riverside Heliport Service: Size: 48' x 48' Ownership: First Nat'l Bank & Trust Co. Use: Elevation: Elevated Oklahoma City Opubco Heliport Service: Size: 97' x 97' Ownership: Oklahoma Publishing Co. Size: Use: Private Elevation: Ground level \*Oklahoma City St. Anthony Hospital Helistop NW 10th and Lee Service: Lighting Size: 55' circular pad Ownership: St. Anthony Hospital Use: Emergency Elevation: Elevated Oklahoma City Wiley Post Helipad lat 35/32 long 97/39 Service: Size: Ownership: Public Use: Public Elevation:

#### OKLAHOMA - continued

Tulsa Hudson Heliport 3820 Charles Page Blvd. Service: 125' x 95' Size: Ownership: Hudson Oil Company Private Use: Elevation: Ground level

#### Tulsa North Airport RFD 8, Box 399-A FAA & Bell approved Service: repair 60' x 260' Size: Ownership: Allied Helicopter Service Private/commercial Use: Elevation: Ground level

Tulsa lat 36/02 long 95/59 Service: Size: Ownership: Private Private Use: Elevation:

### Tulsa Tulsa Int'l Airport lat 36/12 long 95/53 Service: Ownership: Public Public Use: Elevation:

\*Tulsa Tulsa 2-Way Heliport Service: 30' x 35' Size: Ownership: Tulsa 2-Way Radio Service Company Private Use: Elevation: Rooftop

Yukon Cimarron Field Heliport Training Platform SE corner of Cimarron Field, 4 mi. W, SW of Yukon Service: 200' x 200' Size: Ownership: City of Oklahoma City Private Use: Elevation: Ground level

OKLAHOMA - continued

\*Yukon Surrey Hills Heliport 5 mi. N, NE of Yukon Service: Size: 75' x 75' Ownership: Surrey Hills Golf Club Use: Public Elevation: Ground level

### OREGON

Astoria Clatsop County Heliport lat 46/10 long 123/53 Service: Size: Ownership: Public Use: Public Elevation:

Beaverton Bernard Helipad lat 45/30 long 122/49 Service: Size: Owmership: Public Use: Public Elevation:

Culp Creek North end of Office Bldgs. on River Bank Service: Fuel 80/87, lights Size: 40' x 40' Ownership: Bohemia Lumber Co. Use: Private Elevation: Elevated

#### Dorena

North end of drying sheds Service: Fuel 80/87 Size: 50' x 50' Ownership: Bohemia Lumber Co. Use: Private Elevation: Ground level

### Eugene

Shadow Hills Country Club 5 mi. N of Eugene Service: Size: 25' x 60' Ownership: Bohemia Lumber Co. Use: Private Elevation: Ground level

### OREGON - continued

Eugene Willamette Helicopter Service Heliport 188 Maynard Avenue Service: None Size: 20' x 50' Willamette Helicopter Ownership: Service Use: Commercial Elevation: Ground level Grants Pass Sexton Mountain Heliport lat 42/36 long 123/22 Service: Size: Ownership: Public Use: Public Elevation: Hillsboro Hillsboro Heliport Service: Fuel 100/130 Size: Ownership: Public Use: Public Elevation: Ground level Joseph Municipal Heliport lat 45/21 long 117/15 Service: Fuel 100/130 Size: Ownership: Public Use: Public Elevation: LaGrande La Grande Municipal Heliport Service: Fuel 100/130 Size: Ownership: Public Public Use: Ground level Elevation: Lakeside East side of Elkside Lumber Co. truck shop, 100' Service: Fuel 80/87 20' x 20' Size: Bohemia Lumber Co. Ownership: Use: Private Elevation: Ground level

-122-

#### OREGON - continued

Lyon	ns			
Mt.	Jefferson	Lumber	Co	<b>.</b>
	Service:	None		
	Size:	100'	x	2000'
	Ownership	: Priva	ate	2
	Use:	Publ	ic	
	Elevation	: Grou	nd	level

## McMinnville

service:	Major overhaul
Size:	300' square
Ownership:	Municipal
Use:	Commercial, Evergreen
	Helicopters, Inc.
Elevation:	Ground level

#### Medford

ledford-Jackson	County Helipad
Service:	Fuel 100/130
Size:	2202 0012000
Ownership:	Public
Use:	Public
Elevation:	Ground level

# Newberg

Sportsman Airpark Heliport lat 45/18 long 122/57 Service: Size: Ownership: Private Use: Private Elevation:

# Pendleton

endleton Munic	ipal Heliport
Service:	None
Size:	100' diameter
Ownership:	City of Pendleton
Use:	Public
Elevation:	Ground level

### Pendleton

Pendleton Community Memorial Hospital Service: None Size: 100' diameter Ownership: Oregon State Board of Aeronautics Use: Emergency Elevation: Ground level

### OREGON - continued

Portland Flamingo Motel Heliport lat 45/33 long 122/34 Service: Fuel 80 Size: Ownership: Private Use: Private Elevation: \*Portland Providence Hospital

> Service: Size: Ownership: Hospital Use: Emergency Elevation: Ground level

#### Portland

Swan Island Hel:	iport
4747 N. Channel	Avenue
Service:	Fuel 80/87 100/130
	repair, parts, charter
Size:	200' x 350'
Ownership:	Municipal
Use:	Columbia Helicopters
Elevation:	Ground level

### Portland Woodland Park Hospital Service: Size: 60' x 60' Ownership: Hospital Use: Emergency Elevation: Ground level

Redmond Roberts Heliport Service: Size: Ownership: Private Use: Public Elevation: Ground level

Roseburg Roseburg Municipal Heliport lat 43/14 long 123/21 Service: Size: Ownership: Public Use: Public Elevation:

### OREGON - continued

Saginaw South of Office Bldg. of Rickini Lumber Co., 100' Service: Size: 50' x 50' Ownership: Bohemia Lumber Co. Use: Private Elevation: Ground level Salem McNary Field Heliport lat 44/55 long 123/00 Service: Size: Ownership: Public Use: Public Elevation: Salem Salem General Hospital 2561 Center Street Service: Size: 20' square Ownership: Hospital Use: Emergency Elevation: Ground level

#### Salem

Salem Memorial Hospital 665 Winter Street, S. E. Service: Size: 44' x 44' Ownership: Salem Memorial Hospital Use: Emergency Elevation: Rooftop

#### Salem

Capitol Mall Heliport Service: Size: 100' x 100' Ownership: State of Oregon Use: Permission Elevation: Ground level

# Springfield

Springfield Heliport Service: Fuel 100/130 Size: Ownership: Public Use: Private Elevation: Ground level

### OREGON - continued

Stayton Mt. Jefferson Lumber Co. Service: None Size: 50' x 50' Ownership: Private Use: Private Elevation: Ground level

Troutdale Troutdale Heliport Service: Fuel 100/130 Size: Ownership: Public Use: Public Elevation: Ground level

### PENNSYLVANIA

Allentown Holiday Inn W of Rt. 22 & 309 Service: Size: 200' x 200' Ownership: Private Use: Commercial Elevation: Ground level

Allentown George Washington Motor Lodge 7th Street Service: Size: 200' x 200' Ownership: Private Use: Commercial Elevation: Ground level

\*Bala Cynwyd King Heliport 230 North Broad Street Service: Size: 200' x 200' Ownership: Warren King Use: Private Elevation: Ground level

Bethlehem Holiday Inn E of Rt. 22 & 512 Service: Size: 200' x 200' Ownership: Private Use: Commercial Elevation: Ground level

Bethlehem Lehigh Valley Industrial Park Heliport 3/4 Miles SE of Allentown-Bethlehem Easton Airport Service: Size: 180' x 310' Ownership: Go Helicopter Airways Use: Private/commercial Elevation: Ground level

Blairsville 250 Newport Road Service: None Size: 600' x 200' Ownership: Mid American Supply Co. Use: Private Elevation: Ground level

# Blairsville

Shearwood Terrace Heliport Service: Size: Ownership: Use: Elevation:

### Bristol

Lower Bucks County Hospital Service: Size: Ownership: Hospital Use: Emergency Elevation:

# \*Bristol

Copter-PNB Bristol Service: Size: 200' x 200' Ownership: Philadelphia Nat'l Bank Use: Private Elevation: Ground level

## Camp Hill

Holy Spirit Hospital Heliport Service: Size: 100' diameter Ownership: Holy Spirit Hospital Use: Elevation: Ground level Bethel Heliport Service: Size: Ownership: Use: Elevation:

# PENNSYLVANIA - continued

\*Cherry Hill Cherry Hill Heliport lat 39/56 long 75/01 Service: Size: 60' x 60' Ownership: Strawbridge & Clothier Use: Private Elevation: Rooftop

### Chester Chester County Hospital Service: Size: Ownership: Hospital Use: Emergency Elevation:

### Churchill Westinghouse-Churchill Heliport Service: Size: 60' x 60' Ownership: Private Use: Private Elevation: Ground level

#### Clearfield

B & R Heliport 5 mi. NE of City Service: Fuel 80/87, weather Size: 120' x 100' Ownership: Shawville Coal Co. Use: Private Elevation: Ground level

Coatesville Coatesville Hospital Service: Size: 80' x 80' Ownership: Hospital Use: Emergency Elevation: Ground level

Elevation: Ground level \*Coverdale Bethel Heliport Service: Size: 100' x 100' Ownership: Use: Commercial

Use: Commercial Elevation: Ground level

#### Doylestown Ro

oute 313	
Service:	
Size:	75' x 75'
Ownership:	Private
Use:	Private
Elevation:	Ground level

#### Dravosburg

Miller Aviation		
Allegheny Count	y Airport	
Service:		
Size:	100'	
Ownership:	County	
Use:	Commercial	
Elevation:	Ground level	

East Pittsburgh Westinghouse Electric Corp. 700 Braddock Avenue Service: Size: 210' square Ownership: Private Use: Private Elevation: Elevated

#### \*Exton

Keystone Heliport Service: Size: 700' x 500' Keystone Helicopter Ownership: Corporation Private Use: Elevation: Ground level

Gettysburg Battlefield Heliport R.D. #1 Service: Size:

Fuel 100/130 200' x 200' Ownership: Ag Rotors, Inc. Commercial Elevation: Ground level

### Gettysburg

Use:

Doersons Heliport Service: Size: Ownership: Private Public Use: Elevation: Ground level

### PENNSYLVANIA - continued

Harrisburg Harrisburg York State Helipad lat 40/13 long 76/51 Service: Size: Public Ownership: Public Use: Elevation:

Hilltown Township Service: Repairs 200' x 200' Size: Carson Helicopters, Inc. Ownership: Use: Private Elevation: Ground level

Homer City Old Home Manor lat 40/33 long 79/06 Service: Size: Private Ownership: Use: Private Elevation:

Honesdale Cherry Ridge Helipad lat 41/31 long 75/15 Fuel 100/130 Service: Size: Private Ownership: Use: Private Elevation:

Huntingdon Valley Davis Heliport Service: 200' x 250' Size: Ownership: Davis Realty Private Use: Elevation: Ground level

Jenkintown S & C Jenkintown Helistop lat 40/06 long 75/07 Service: Size: Ownership: Strawbridge & Clothier Private Use: Elevation:

Kimberton Davis Helio-Courierport lat 40/08 long 75/35 Service: None Size · Ownership: T. Raymond Davis Use: Private Elevation: Ground level King of Prussia General Electric Company Heliport Service: Size: Ownership: Private Use: Private Elevation: Ground level King of Prussia Go Patrol Heliport lat 40/05 long 75/23 Service: Size: 250' circular pad Ownership: Copter, Inc. Use · Commercial Elevation: Ground level King of Prussia, Montgomery County Morrison Heliport lat 40/04 long 75/23 Service: Size: 200' x 100' Ownership: Main Line Helicopters Use: Private Elevation: Ground level \*Lancaster WGAL-TV Heliport Service: Size: 200' x 200' Ownership: WGAL-TV, Inc. Use: Private Elevation: Ground level Lancaster Garden Spot Heliport Service: Size: Ownership:

Use:

Elevation:

### PENNSYLVANIA - continued

Lansdale Wilson Heliport Bethel Road, R. D. #2 Service: None Size: 200' x 400' Ownership: Mr. & Mrs. A. James Wilson Use: Private Elevation: Ground level

Malvern Haig K Airport lat 40/30 long 73/31 Service: Fuel 100/130 Size: 400' x 200' Ownership: Private Use: Private Elevation: Ground level

Matamoras Dervend Helipad lat 41/22 long 74/42 Service: Size: Ownership: Private Use: Private Elevation:

Media Vertol Heliport Service: Size: Ownership: Vertol Div., The Boeing Company Use: Private Elevation: Ground level

### Media

Riddle Memorial Hospital Rt. 1, Baltimore Pike Service: Size: Ownership: Hospital Use: Emergency Elevation:

Montgomery County, Lower Marion Township Lankenau Hospital Lancaster Pike at City Line Ave. Service: Size: 100' x 100' Ownership: Hospital Use: Emergency Elevation: Ground level

#### PENNSYLVANIA - continued Morristown S & C Plymouth Helistop lat 40/07 long 75/31 Service: Fuel 80 Size: Ownership: Private Use: Private Elevation: Morton PNB Morton Heliport lat 39/55 long 75/20 Service: Size: Ownership: Philadelphia Nat'l Bank Use: Private Elevation: Morton S & C Springfield Helistop Service: Size: Ownership: Strawbridge & Clothier Use: Private Elevation: Mt. Pleasant Mt. Pleasant-Scottdale lat 40/06 long 79/32 Service: Size: Ownership: Private Use: Private Elevation: New London New London Heliport Service: Fuel 100/130 Size: Ownership: Private Use: Public Elevation: Ground level Norristown lat 40/07 long 75/17 Service: Size: Ownership: Strawbridge & Clothier Use: Private Elevation:

### PENNSYLVANIA - continued

North Philadelphia lat 40/05 long 75/00 Service: Size: Ownership: Public Use: Public Elevation:

North Philadelphia Nazareth Hospital Service: Size: Ownership: Hospital Use: Emergency Elevation:

Orson (Forest City) Watson Heliport Service: Fuel 100/130 Size: 400' x 100' Ownership: Dr. James P. Watson Use: Private Elevation: Ground level

### \*Penndel Neshaminy Heliport lat 40/07 long 74/57 Service: Size: 60' x 60 Ownership: Strawbri Use: Private

Elevation:

60' x 60' Strawbridge & Clothier Private Rooftop

### Perkasie Service: None Size: 150' x 150' Ownership: Private Use: Private Elevation: Ground level

#### Perkasie

Carson Helicopt	ters Heliport	
Service:	Repairs	
Size:	200' x 200'	
Ownership:	Carson Helicopters,	Inc.
Use:	Private	
Elevation:	Ground level	

\*Philadelphia Bermuda Heliport 2060 Bennett Road Service: Size: 250' x 240' with 32' macadem circle Ownership: Bermuda Tool & Die Co. Use: Private Elevation: Ground level Philadelphia

Copter Liberty Bell Heliport Service: Size: Ownership: Copters, Inc. Use: Private Elevation: Ground level

Philadelphia 3020 Market Street Service: Size: 50' x 50' Ownership: 1st Pennsylvania Banking & Trust Co. Use: Private Elevation: Rooftop

National Bank

Private

Elevated

Philadelphia Gimbel Building 9th & Chestnut Streets Service: Size: Roof 120' x 150', pad 65' x 65' Ownership: The Philadelphia

Use: Elevation:

Philadelphia

Keystone Helicopters Philadelphia Int'l Airport Service: Size: 100' Ownership: Municipal Use: Commercial Elevation: Ground level

Philadelphia

S & C 8th & Market Helistop Service: Size: Ownership: Use: Private Elevation:

#### PENNSYLVANIA - continued

\*Philadelphia U. S. Naval Air Engineering Center Service: Size: Ownership: United States Navy Use: Military Elevation: Ground level \*Philadelphia St. Agnes Hospital Service: Size: Ownership: Use: Elevation: Elevated Phoenixville Phoenixville Hospital Service: Size: Ownership: Use: Elevation: Pittsburgh Allegheny County lat 40/21 long 79/56 Service: Size: Ownership: Public Public Use: Elevation: Pittsburgh Rockwell Heliport 3½ mi. E of City Courthouse Service: 150' x 150' Size: Ownership: Rockwell Mfg. Co. Private Use: Elevation: Ground level Pottstown Pottstown Heliport Service: Size: Ownership: Use: Elevation: Ground level Pottstown Strawbridge & Clothier Pottstown Medical Center Service: Size: Ownership: Hospital Emergency Use: Elevation:

-129-

Reading General Carl A. Spaatz Heliport lat 40/23 long 75/58 Service: Size: Ownership: Public Use: Public Elevation:

Ridley Park Vertol Center Heliport #3 Darby Creek & Industrial Highway Service: Size: 75' diameter Ownership: Boeing-Vertol Use: Private Elevation: Ground level

### Scottdale

Penn Line Service Heliport 300 Scottdale Avenue Service: None Size: 300' x 300' Ownership: Private Use: Private Elevation: Ground level

Shawville

Shawville Heliport Service: Fuel 80/87 Size: 100' x 100' Ownership: Shawville Coal Co. Use: Private Elevation: Ground level

Springfield Boeing Vertol Heliport Service: Size: 540' Ownership: Private Use: Private Elevation: Ground level

### \*Southampton

Copter-PNB Southampton Service: Size: 200' x 200' Ownership: Philadelphia Nat'l Bank Use: Private Elevation: Ground level

### PENNSYLVANIA - continued

Tatamy Ardco Heliport Fuel 80/87 Service: 230' x 220' Size: Ownership: Aeronautical Research & Development Co. of Pa. Private Use: Ground level Elevation: Trexlertown Heliport Service: Size: Ownership: Use: Elevation: Valley Forge Valley Forge General Hospital Service: Baseball Field Size: U. S. Army Ownership: Emergency Use: Elevation: Ground level Warrington Copter Barness Heliport lat 40/14 long 75/09 Service: None Size: Ownership: Private Use . Elevation: Wharton Five Points Helistop lat 41/31 long 77/58 Service: Size: Ownership: Public Public Use: Elevation: Wormleysburg Harrisburg Heliport & Seaplane Base Service: Size: Ownership: Public Use: Elevation: Ground level

### RHODE ISLAND

Coventry PR-69 Heliport lat 41/41 long 71/38 Service: Size: Ownership: Public Use: Public Elevation:

### Kingston

University of Rhode Island Campus Service: None Size: 200' x 200' Ownership: State Use: Limited, permission Elevation: Ground level

# Providence

Theodore Francis Green State Heliport lat 41/43 long 71/25 Service: Size: Ownership: Public Use: Public Elevation:

## SOUTH CAROLINA

Cheraw

1 mi. NW of City Service: Fuel 100 Size: 50' x 50' Ownership: Becker County Sand & Gravel Co. Use: Private Elevation: Ground level

# Clemson

Clemson Oconee County Heliport lat 34/40 long 82/53 Fuel 100/130 Service: Size: Ownership: Public Use: Public Elevation:

Greenville Municipal Downtown Service: Size: Public Ownership: Use: Public Elevation:

#### SOUTH CAROLINA - continued

Myrtle Beach 1 mi. NW of Highway 501 Service: 100' x 100' sod Size: 20' x 40' concrete Inland Airlines, Inc. Ownership: Commercial Use: Elevation: Ground level

North Myrtle Beach Service: Size: Ownership: Use: Elevation: Ground level

#### Saluda

Service: Size: Ownership: Use:

Charter, maintenance, fuel, instruction 75' x 758' Private Commercial Elevation: Ground level

#### Spartanburg

Spartanburg Memorial Heliport Service: Size: Public Ownership: Public Use: Elevation: Ground level

### SOUTH DAKOTA

Huron W. W. Howes Helipad Service: Fuel 80/87, 91/96, 100/130

> Size: Public Ownership: Private/commercial Use: Elevation: Ground level

Keystone Service: None 125' x 125' Size: Private Ownership: Private Use: Ground level Elevation:

## SOUTH DAKOTA - continued

Keystone Service: None Size: 200' x 800' Ownership: Use: Private/commercial Elevation: Ground level

Rapid City Holiday Inn Heliport lat 44/06 long 40/40 Service: Size: Circular crushed rock Ownership: Private Use: Private Elevation: Ground level

## White River

Massingale Field Service: A&E on duty Size: 400' x 400' Ownership: Private Use: Ross Flying Service Elevation: Ground level

#### TENNESSEE

Bristol Tri City Helipad lat 36/29 long 82/24 Service: Size: 6600' x 5486' Ownership: Public Use: Public Elevation: Ground level

#### Camden

Benton County Helipad lat 36/01 long 88/07 Service: Size: Ownership: Public Use: Public Elevation:

Cookeville Putnam County Helipad Service: Size: Ownership: Public Use: Public Elevation:

### TENNESSEE - continued

Gatlinburg ½ mi. NNW of City on Highway 441 Service: None Size: 75' x 75' Ownership: Volunteer Helicopters Use: Private Elevation: Ground level

Humboldt Municipal Heliport Service: Fuel 100/130 Size: Ownership: Public Use: Public Elevation: Ground level

Johnson City Johnson City Heliport lat 36/22 long 82/18 Service: Fuel 100/130 Size: Ownership: Private Use: Private Elevation:

Knoxville Holiday Inn Motel E of river Service: None Size: 50' x 100' Ownership: Volunteer Helicopters Use: Private Elevation: Elevated

Knoxville McGhee Tyson Heliport Service: Size: Ownership: Public Use: Public Elevation: Ground level

Mt. Pleasant TVA Sub Station Service: Size: 75' x 75' Ownership: Federal Use: Private Elevation: Ground level TENNESSEE - continued Memphis Memphis Metropolitan Helipad lat 35/03 long 89/59 Service: Size: Ownership: Public Use: Public Elevation: Nashville Nashville Metropolitan Helipad lat 36/07 long 86/41 Service: Size: Ownership: Public Use: Public Elevation: Nashville Capitol Airways Heliport Berry Field Service: All services Size: 25' x 25' Ownership: Capitol Airways, Inc. Use: Private/commercial Elevation: Ground level New Johnsville Service: Size: 200' x 200' Ownership: Federal Use: Private Elevation: Ground level Oak Ridge Holiday Inn Motel 420 South Illinois Avenue Service: None Size: 100' x 100' Ownership: Volunteer Helicopters Use: Private Elevation: Ground level Pain Elkhorn Service: Size: 400' x 3000' Ownership: Federal Use: Private Elevation: Ground level

### TENNESSEE - continued

Penyville Service: 300' x 1800' Size: Ownership: Federal Private Use: Elevation: Ground level Pigeon Forge Pigeon Forge Heliport Service: 75' diameter Size: Ownership: Private Private Use: Elevation: Ground level TEXAS Alvin Alvin Heliport #1 Service: 75' x 75' Size: A. L. Welling Ownership: Use: Public Elevation: Ground level \*Arlington Bell Heliport Service: Size: 250' paved ramp Ownership: Bell Helicopter Co. Use: Private Elevation: Ground level Arlington Great Southwest Heliport Fuel 80/87,100/130, Service: major repairs 35' x 35' Size: Ownership: Great Southwest Corp. Use: Private Elevation: Ground level

Arlington Physicians Hospital 711 West Randol Mill Road Service: Size: Ownership: Physicians Hospital Use: Elevation: Ground level

Arlington Six Flags Over Texas Heliport Service: Size: 35' diameter Ownership: Private Use: Public Elevation: Ground level

Austin John Roberts Heliport lat 30/11 long 97/47 Service: Size: Ownership: Private Use: Private Elevation:

Bloomington Green Lake Ranch Heliport lat 28/35 long 96/51 Service: Size: Ownership: Private Use: Private Elevation:

Clear Lake City (NASA) Nassau Bay Inn Heliport Service: Size: 75' x Ownership: Trans-Helico Use: Commer

75' x 75' Trans-Continental Helicopters Commercial Ground level

Use: Elevation:

Colleyville LEK-TROL Heliport 1 mi. N of Colleyville Service: Size: 600' x 250' Ownership: Lek-Trol, Inc. Use: Private Elevation: Ground level

Corpus Christi Corpus Christi Int'l Heliport lat 27/46 long 97/30 Service: Size: Ownership: Public Use: Public Elevation:

### TEXAS - continued

Corpus Christi Service: 20' x 30' Size: Ownership: Private Petroleum Helicopters Use: Ground level Elevation: Corpus Christi Gulf and Shell Tank Battery Service: 75' x 75' Size: Gulf Oil Corp. Ownership: C. G. Glasscock Use: Helicopter Service Elevation: Ground level Corpus Christi Humble Peninsula lat 27/49 long 97/16 Service: None 50' x 50' Size: Ownership: Humble Oil Company C. G. Glasscock Use: Helicopter Service Elevation: Ground level Corpus Christi "L" Head Downtown Water Front Service: Size: 75' x 75' Ownership: Municipal C. G. Glasscock Use: Helicopter Service Elevation: Ground level Corpus Christi Standard Oil of Texas 9 mi. S of Bob Hall's Pier Service: Fuel 80/87 20' x 30' Size: Ownership: Standard Oil of Texas Use: Private Elevation: Elevated Corpus Christi Parkview General Hospital Service: Size: 75' circle Ownership: Parkview General Hospital Use: Private Elevation: Elevated

#### TEXAS - continued TEXAS - continued Dallas Dallas 3020 S. Haskell Ave. Gifford-Hill Heliport Service: Fuel 80/87, maintenance Locke Medical Bldg. 50' x 50' Size: Service: Ownership: Helix Air Transport Size: Use: Private Ownership: Gifford-Hill & Co. Elevation: Ground level Use: Private Elevation: Ground level Dallas 11000 N. Central Expressway Dallas Service: Helix Helistop Size: 50' x 50' NE of intersection of Preston Ownership: Helix Air Transport Road and NW Highway Use: Private Service: Elevation: Ground level 100' x 50' Size: Ownership: Helix Air Transport Dallas Use: Private 5 mi. E Convoy Heliport Elevation: Ground level Service: Fuel 80/87 Size: Dallas Ownership: Helix Air Transport Helix Union Terminal Heliport Use: Public Edge of downtown Dallas Elevation: Ground level Service: 20' x 20' Size: Dallas Ownership: Helix Air Transport Dallas Love Field Use: Commercial 1at 32/51 long 96/47 Elevation: Ground level Service: Size: \*Dallas Ownership: Public Holiday Inn Central Heliport Use: Public 4070 North Central Expressway Elevation: Service: Size: 40' x 60' Dallas Ownership: Holiday Inn Central Fairpark Heliport Use: Private Elevation: Ground level State Fair Grounds, N. E. Corner Service: Size: 25' x 25' Dallas Ownership: Helix Air Transport Kitz-Kopters Heliport Use: Commercial 8 mi. NW of Dallas Elevation: Ground level Fuel 80/87, major Service: repairs Size: 60' x 60' Dallas Ownership: Kitz-Kopters, Inc. Four Seasons Heliport 1 mi. NW of Dallas Use: Public Service: Elevation: Ground level Size: 42' x 38' Ownership: Four Seasons Apts. \*Dallas Use: Private Lee Helistop 21 mi. SW of downtown Dallas, Oak Elevation: Elevated Cliff section, Roy C. Lee Bldg. None Service: Size: Ownership: Roy Lee Use: Private Elevation: Elevated

Dallas McKool Building Helistop W side of North Central Expressway at 1at 31/49 long 106/08 corner of McKinney Ave. and Webb St. Service: Size: 40' x 40' Ownership: Mike McKool Use: Private Elevation: Elevated Dallas North Park Inn 9300 North Central Service: Size: 70' x 100' Ownership: Helix Air Transport Use: Commercial Elevation: Ground level \*Dallas Preston State Bank Heliport Bank Building, 8111 Preston Rd. Service: 62' x 62' Size: Ownership: Preston State Bank Use: Private Elevation: Rooftop Dallas Rice Dallas Vertiport lat 32/46 long 96/49 Service: Size: 300' circle Ownership: Rice Aircraft Corp. Use: Public Elevation: Ground level Dallas Southland Center Southland Life Insurance Bldg. Service: 60' circle Size: Ownership: Southland Life Ins. Co. Use: Private Elevation: Elevated Eagle Lake Eagle Lake Heliport Service: Size: Ownership: Public Public Use: Elevation:

### TEXAS - continued

El Paso Hueco Airpark Service: 100' x 100' Size: Ownership: John C. Barnett Use: Private Elevation: Ground level El Paso Sunland Airport Service: All gas, minor repair Size: 4000' Ownership: Private Use: Cutter Flying Service Elevation: Ground level Fort Worth Bell Plant #4 Heliport 3 mi. SW of downtown Fort Worth Service: Size: 500' x 150' Ownership: Bell Helicopter Co. Private Use: Elevation: Elevated Fort Worth Continental Copters, Inc. 11 mi. SE of City Service: Fuel, repairs, overhaul Size: 100' x 100' Ownership: Continental Copters Private, commercial Use: Elevation: Ground level Fort Worth Ft. Worth Center Heliport 17 mi. E of City Service: Size: 75' x 75' Ownership: Federal - FAA Use: Private Elevation: Ground level Fort Worth Glenview Hospital Heliport Service: None Size: 100' x 300' Ownership: Glenview Hospital Use: Private Elevation: Ground level

\*Fort Worth Mallick Tower Heliport Service: Size: 50' x 50' Ownership: G. A. Mallick, Inc. Use: Private Elevation: Elevated Fort Worth Municipal Heliport lat 32/45 long 97/20 Service: Size: 75' x 75' Ownership: Public Use: Public Elevation: Ground level Fort Worth Greater Ft. Worth Int'l Airport Trans-Continer Adjacent W. of Terminal Building Service: Service:Fuels, major repairsSize:100' x 100'Size:42' triangleOwnership:Trans-Continental Ownership: Public Use: Public Elevation: Elevated Fort Worth Oak Grove Heliport Service: Fuel 80/87, 100/130 Service: Size: 50' x 300' Ownership:Helix Air TransportsOwnership:PrivateUse:CommercialUse:PrivateElevation:Ground levelElevation:Ground level Fort Worth

North Richlands Hills Continental Copters Heliport Service: Service: Service: Service:

## Fort Worth

FAA Southwest Region lat 32/49 long 97/20 Service: 50' circle Size: Ownership: Federal Aviation Administration Use: Private Elevation: Ground level

#### TEXAS - continued

Freeport Ohio Docks Helistop Service: 25' x 25' Size: Ownership: Mud Company Use: Private Elevation: Ground level

Galveston Scholes Field Heliport lat 29/16 long 29/16 Service: Size: Ownership: Public Use: Public Elevation:

> Galveston Trans-Continental Heliport #1 Use: Private (rec Private (request) Elevation: Ground level

Galveston Petroleum Helicopters 100' x 300' Size:

Grand Prairie Size:800' x 300'Size:Ownership:Continental CoptersOwnership:Use:PrivateUse:Elevation:Ground levelElevation:Elevation:

> Grand Prairie lat 32/43 long 97/01 Service: Size: Ownership: LTV Corporation Use: Private Elevation:

Grand Priarie E Great Southwest General Hospital E 2 mi. S of City E Service: Lighted Size: 45' x 20' black top Ownership: Great Southwest General Hospital Use: Emergency Elevation: Ground level

### Guthrie

J. Y. Ranch lat 38/43 long 100/08 Service: Size: Ownership: Private Use: Private Elevation:

#### Harlingen

Harlingen Municipal Heliport lat 26/12 long 97/45 Service: Fuel 100/130 Size: Ownership: Public Use: Public Elevation:

## Hitchcock

Blimp Base Service: Size: 500 sq. feet Ownership: Private Use: Private Elevation: Ground level

#### Houston

Collier Heliport lat 29/53 long 95/29 Service: Fuel 100/130 Size: Ownership: Private Use: Private Elevation:

#### Houston

Greeway Plaza Heliport Service: Unicom Size: 75' x 75' Ownership: Trans-Continental Helicopters, Inc. Use: Commercial Elevation: Ground level

#### TEXAS - continued

Houston William P. Hobby Heliport lat 29/39 long 95/17 Service: Size: Ownership: Public Use: Public Elevation:

\*Houston
Houston Heliport
15 mi. SE of Houston, 1.5 mi. SSW
of Genoa
 Service:
 Size: 7000' x 4000' x 3200'
 Ownership: International Helicopters
 Use: Public
 Elevation: Ground level

Houston Moore Heliport lat 29/41 long 95/21 Service: Size: Ownership: Private Use: Private Elevation:

Houston Magic Circle Heliport Service: Size: 75' x 75' Ownership: Trans-Continental Helicopters, Inc. Use: Commercial Elevation: Ground level

\*Houston
Peppermint Park Heliport
3 mi. NNW of Houston Int'l Airport
Service:
Size:
Ownership: Helicopter Clubs, Inc.
Use:
Private
Elevation: Ground level

Houston Royal Coach Inn Heliport Service: Unicom Size: 75' x 75' Ownership: Trans-Continental Helicopters Use: Commercial Elevation: Ground level

Houston Shamrock Hilton Hotel Heliport lat 29/42 long 95/24 Service: Size: Ownership: Private Use: Private Elevation:

#### Houston

Sharpstown Heliport lat 29/42 long 95/31 Service: Size: Ownership: Private Use: Private Elevation:

### Houston

Downtown Houston lat 29/45 long 95/22 Service: None Size: 75' circular Ownership: Taft Broadcasting Use: Private Elevation: Ground level

## Houston

8233 Garfield S	treet
Service:	
Size:	250' x 250'
Ownership:	Helicopter Service, Inc.
Use:	Commercial
Elevation:	Ground level

## \*Hurst

1½ mi. W of Bell Helicopter Plant
50' E of Bell Customer Service Bldg.
Service:
Size: 100' x 100'
Ownership: Bell Helicopter Co.
Use: Private
Elevation: Ground level

#### Hurst

Hurst Plant - Bell Helicopter Co. Midway between Ft. Worth and Dallas on Route 183 Service: Emergency fuel Size: 800' x 200' Ownership: Bell Helicopter Co. Use: Private Elevation: Ground level

#### TEXAS - continued

Hurst 820 Northeast Heliport near east boundry of city limits Floodlights Service: Size: 60' x 60' Ownership: J. O. Morrow Use: Public Elevation: Ground level Irving Hinton's Guest Center Heliport Service: None 80' x 80' Size: Ownership: Ted Hinton Public Use: Elevation: Ground level Irving K Copters Inc. Heliport 3 mi. SE of Irving Service: 60' x 100' Size: Ownership: K Copters Inc. Public Ilee . Elevation: Ground level Kingsville Kelberg County Heliport lat 27/33 long 98/02 Service: Fuel 100/130 Size: Ownership: Public Public Use: Elevation: Lamarque Texas City Hospital Heliport lat 29/24 long 94/59 Service: Size: Ownership: Private Private Use: Elevation: Leakey Chittim Ranch Heliport 20 mi. N of City Service: Size: Chittim Ranch Ownership: Private Use: Elevation: Ground level

\*Lone Star Hospital in the Pines Heliport 1.2 mi. N of Lone Star Service: Size: 86' x 114' Ownership: Hospital in the Pines Use: Private Elevation: Ground level

## Lubbock

Altura Towers Building Service: None Size: Ownership: W. J. Stadler, Jr. Use: Private Elevation: Elevated

## Lubbock

Koko Inn Helistop 4 mi. S of Downtown Service: Size: 40' Ownership: Private Use: Private Elevation: Elevated

#### Lubbock

Municipal Helipad lat 33/39 long 101/48 Service: Size: Ownership: Public Use: Public Elevation:

Lubbock Red Bud Center Helistop 5 mi. W of downtown Lubbock Service: Size: 75' x 75' Ownership: Plains Helico

Size: 75' x 75' Ownership: Plains Helicopter Co. Use: Private Elevation: Ground level

#### Lubbock

Villa Inn Helistop Service: Size: 40' circle Ownership: Private Use: Private/commercial Elevation: Ground level

#### TEXAS - continued

\*Lubbock 4 mi. S of downtown Lubbock Service: Size: 75' x 75' Ownership: Plains Helicopter Co. Use: Private Elevation: Ground level

### McAllen Miller Int'l Heliport lat 26/11 long 98/14 Service: Size: Owmership: Public Use: Elevation:

Mercedes Rebel Field Heliport lat 26/11 long 97/52 Service: Fuel 100/130 Size: Ownership: Private Use: Private Elevation:

Mesquite Big Town Shopping Center Heliport E of Dallas Service: Size: 60' x 60' Ownership: Private Use: Helix Air Transports Elevation: Ground level

### Mico

Medina Lake Ranchettes Subdivision Service: None Size: 75' x 75' Ownership: Private Use: Private Elevation: Ground level

#### Midland Midland Air Terminal

Service: Size: Airport Ownership: Municipal Use: Midland Helicopter Service, Inc. Elevation: Ground level

Mineral Wells Mineral Wells Municipal Heliport Front of Terminal Building Service: Fuel 80/87, 91/96, 100/130, major repairs Size: Ownership: Municipal Use: Trinity Valley Helicopters Elevation: Elevated New Braunfels Imperial Motel Interstate 35 Service: None Size: 75' x 75' Ownership: Imperial Motel Use: Heli-Cab of Texas Elevation: Ground level O'Donnell 3½ mi. SW of City Service: Fuel 100/110, repairs Size: 100' x 350' Ownership: United Helicopters, Inc. Use: Private/commercial Elevation: Ground level Orange Levingston Heliport lat 30/05 long 93/44 Service: Size: Ownership: Levingston Shipbuilding Company Use: Private Elevation: Ground level Pearland Pearland Heliport lat 29/33 long 95/17 Service: Size: Ownership: Private Use: Private Elevation: Pipe Creek Lake Medina Highlands Service: None Size: 200' x 200' Ownership: Private Use: Heli-Cab of Texas Elevation: Ground level

#### TEXAS - continued

Port Arkansas lat 27/43 long 97/10 Service: 50' x 50' Size: Ownership: Glasscock Helicopters Use: Private Elevation: Elevated Progreso Progreso Heliport lat 26/05 long 97/56 Service: Size: Ownership: Private Use: Private Elevation: Saginaw Bell Globe Heliport 8 mi. N of center of Ft. Worth, 12 mi. E of Saginaw Service: Emergency fuel Size: 150' x 500' Ownership: Bell Helicopter Co. Use: Private Elevation: Ground level San Antonio Baptist Memorial Hospital Dallas St. & Camden Service: 89' x 89' Size: Ownership: Hospital Emergency Use: Elevation: 19 feet from ground San Antonio Brooke Army Medical Center E extremity of Ft. Sam Houston, off W. W. White Road Service: Size: Ownership: Federal Government Emergency, medical Use: transfer & training Elevation: Ground level San Antonio Holiday Inn of America Heliport 3862 Pan Am Expressway N None Service: 100' x 100' Size: Ownership: Holiday Inn Heli-Cab of Texas Use: Elevation: Ground level

-141-

San Antonio Holt Machinery Company Holt Avenue & Loop 410 Service: None 75' x 75' Size: Ownership: Holt Machinery Co. Private Use: Elevation: Ground level San Antonio Longhorn Cement Company Heliport Route 14, Box 714 Service: None 400' x 400' Size: Ownership: Longhorn Cement Co. Use: Private Elevation: Ground level San Antonio Methodist Hospital Louis Pasture & Wm. Mayo Drives None Service: 75' x 75' Size: Ownership: Private - Hospital Emergency Use: Elevation: Ground level San Antonio Motel Helistop Northeast portion of San Antonio adjacent to Interstate Highway 35 Service: 100' x 100' sod Size: Ownership: Heli-Cab of Texas Use: Private Elevation: Ground level San Antonio Rowco, Inc. Heliport lat 29/33 long 98/25 Service: Fuel 100/130 Size: Ownership: Private Use: Private Elevation: San Antonio San Antonio Int'l Airport Helipad Ramp area at Airport, 8 mi. N of City Service: All fuel 30' triangular area Size: Ownership: City Private/commercial Use: Elevation: Ground level

#### TEXAS - continued

San Antonio Santa Rosa Medical Center Service: Size: 52' x 68' Ownership: Hospital Emergency Use: Elevation: Rooftop

San Antonio Stinson Field Mission Rd. & Loop 13, S Service: Fuel 80, 100, hangar, maintenance Size:

Ownership: Use:

City Ad Air Academy, Inc. Commercial Elevation: Ground level

San Antonio Wayhouse Inn Highway 81 North Service: None 100' x 100' Size: Ownership: Wayhouse Inn Use: Heli-Cabs of Texas Elevation: Ground level

San Antonio Southern Moving & Storage Co. Interstate 35 Service: 100' x 100' Size: Ownership: Southern Moving & Storage Use: Private Elevation: Ground level

San Benito Municipal Heliport lat 26/08 long 97/37 Service: Size: Ownership: Public Use: Public Elevation:

San Pedro North Star Mall Heliport Loop 13 North Service: None 100' x 140' Size: Ownership: Private Ad-Air Academy, Inc. Use: Commercial Elevation: Ground level

Sinton Sinton Airport Heliport lat 28/02 long 97/33 Service: Fuel 100/130 Size: Ownership: Public Use: Public Elevation:

Smithville Mangham Field lat 32/52 long 97/12 Service: Size: Ownership: Private Use: Private Elevation:

## Victoria

Victoria County Foster Heliport Service: Size: Ownership: Public Use: Public Elevation: Ground level

## Victoria

Victoria Bank & Trust Heliport lat 28/48 long 97/00 Service: Size: Ownership: Private Use: Private Elevation:

Weatherford Friddle Field 3 mi. S of Weatherford Service: Size: 200' x 200' Ownership: J. W. Friddle Use: Elevation: Ground level

## UTAH

Fort Douglas U. S. Department of Forestry Service: Size: 40' x 80' Ownership: Federal Use: Private Elevation: Ground level

### UTAH - continued

Ogden Ogden Municipal Heliport Service: Fuel 100/130 Size: Ownership: Public Use: Public Elevation: Ground level

#### Provo

Provo Municipal Helipad Service: Fuel, maintenance Size: Standard Ownership: Municipal Use: Commercial/Mountain West Helicopters, Inc. Elevation: Ground level

Salt Lake City Utah Central Heliport Service: Fuel 100/130 Size: Ownership: Private Use: Private Elevation: Ground level

Salt Lake City Municipal Helipad Service: Size: 100' diameter Ownership: Salt Lake City Corp. Use: Commercial Elevation: Ground level

Salt Lake City U. S. Forest Service Heliport Service: Fuel 100/130 Size: 40' Ownership: U. S. Forest Service Use: Private Elevation: Ground level

Salt Lake City

755	Guardsman w	ay interest in the
	Service:	Fuel 100/130, mechanic
	Size:	60' x 60'
	Ownership:	Federal
	Use:	Utah Helicopter Corp.
	Elevation:	Ground level

### VERMONT

Barre Rock of Ages Heliport lat 44/09 long 72/29 Service: Size: 150' x 100' turf Ownership: Rock of Ages Corp. Private Use: Elevation: Ground level

Burlington

Griswold Industrial Park Heliport Service: Size: Ownership: Private Use: Private Elevation: Ground level

## Rutland

Rutland Fair Heliport Service: None 100' x 150' Size: Ownership: Private Private Use: Elevation: Ground level

#### VIRGINIA

Arlington The Pentagon Service: Size: 100' x 100' Ownership: Federal Government Use: Federal Government Elevation: Ground level

Arlington

Washington National Airport/Heliport In front of Page operations across Taxiway 8

Service: Marked 65' x 65' Size: Ownership: Federal Government Use: Public Elevation:

### Chantilly

Dulles International Airport Service: Fuel Four 100' diameter pads Size: Ownership: Federal Use: Commercial Elevation: Ground level

#### VIRGINIA - continued

Chesapeake Chesapeake Heliport lat 36/47 long 76/17 Service: Size: Ownership: Private Use: Private Elevation:

\*Chesapeake Eastern Clearing & Grading Inc. 1204 Gallop Avenue Service: Size: 50' x 50' concrete Ownership: Eastern Clearing & Grading, Inc. Private Use: Elevation: Ground level

Fort Eustis Service: Size: Use:

50' x 200' Ownership: Federal Government Federal Government Elevation: Ground level

### Fredericksburg

Shannon Airport Heliport Service: Size: Ownership: Use:

Fuel 100/130 100' x 100' Sidney L. Shannon, Jr. Commercial Elevation: Ground level

Leesburg Leesburg Municipal Godfrey Heliport lat 39/05 long 77/33 Service: Size: Ownership: Public Use: Public Elevation:

Manassas Manassas Municipal lat 38/43 long 77/31 Service: Fuel 100/130 Size: Ownership: Public Use: Public Elevation:

### VIRGINIA - continued

Norfolk Norfolk Heliport 310 W. Indian River Road Service: Fuel 80 Size: 2 acres Ownership: Colonial Helicopters Use: Commercial Elevation: Ground level

## Norfolk

0

Norfolk Municipal lat 36/53 long 76/12 Service: Size: Owmership: Private Use: Private Elevation:

## Reston

Reston Heliport Service: Size: 300' square Ownership: Palindrone Corp. Use: Private Elevation: Ground level

## \*Richmond

Broad and Third Service:	Street
Size:	50' diameter
Ownership:	lst Federal Savings & Loan Ass'n of Va.
Use:	Private
Elevation:	Elevated

## Richmond

Richmond Municipal Heliport Fendall & Bacon Service: Size: 130' x 175' Ownership: Municipal Use: Commercial

Elevation: Ground level

## Richmond

Å

Northfield Heliport Service: Fuel 100/130 Size: Ownership: Private Use: Public Elevation: Ground level

## VIRGINIA - continued

Richmond Richard E. Byrd Flying Field lat 37/30 long 77/19 Service: Size: Ownership: Public Use: Public Elevation: Roanoke 8 mi. SSW of Roanoke Service: Fuel, FAA, minor repair 47G 40' x 40' Size: Ownership: Private Use: Private Elevation: Roanoke Route 8, Clearbrook Service: Fuel 80/87, Maj. A/F & minor engine repair 40' x 40' Size: Ownership: Private Use: Aerial Services Corp. Elevation: Ground level St. Paul Clinchfield Coal Co. Service: 24' in diameter Size: Ownership: Private Use: Private Elevation: Ground level Warrenton North Wales Heliport Service: Fuel 91/96 100' Size: Ownership: Private Private Use: Elevation: Ground level Wytheville Wytheville Hospital U. S. Highway #11, 2 mi. E of Wytheville Service: 100' diameter Size: Ownership: Private/hospital Use: Emergency Elevation: Ground level

### WASHINGTON

Alderwood Manor Martha Lake Helipad lat 47/51 long 122/15 Service: Size: Ownership: Private Private Use: Elevation: Anacortes The Island Hospital Helistop lat 48/30 long 122/36 Service: Size: Ownership: Island Hospital Use: Emergency Elevation: Ground level Auburn Skycrest Service: Size: Ownership: Private Use: Public Elevation: Ground level **Bellevue** Bellevue Square Heliport Service: None 25' x 25' Size: Ownership: Private Use: Seattle Helicopter Airways, Inc. Elevation: Rooftop Bellingham Bellingham Municipal Helipad lat 48/47 long 122/32 Service: Size: Ownership: Public Use: Public Elevation: Ground level Cashmere Dryden Heliport Service: Agricultural, charter Size: 100' x 100' Ownership: County Use: Cascade Helicopters Elevation: Ground level

## WASHINGTON - continued

Chehalis Chehalis City Helipad Service: Fuel 100/130 Size: Ownership: Public Use: Public Elevation: Ground level

Chelan Manson Airstrip Service: Agricultural, charter Size: 100' x 100' Ownership: Private Use: Commercial Elevation: Ground level

Clarkston Asotin County Helipad Service: Fuel 91/96 Size: Ownership: Public Use: Public Elevation: Ground level

Colville Colville Municipal lat 48/32 long 117/53 Service: Fuel 80/87 Size: Ownership: Public Use: Public Elevation:

Dallesport The Dalles Municipal Airport Service: Fuel 80/87, 100/130 Size: Airport Ownership: Municipal Use: Commercial Elevation: Ground level

Everett Paine Field Helipad Service: Size: Ownership: Use: Elevation: Ground level

### WASHINGTON - continued

Everett Service: Size: 40' x 40' Ownership: Snohomish County Airport Use: Thunderbird Helicopters Elevation: Ground level

Huntsville Touchet Valley Service: Size: Ownership: Private Use: Public Elevation: Ground level

## Kelso

Kelso-Longview Helipad lat 46/07 long 122/15 Service: Size: Ownership: Public Use: Public Elevation:

## Kenmore

Kenmore Air Harbor, Inc. lat 47/45 long 122/15 Service: Size: Ownership: Private Use: Private Elevation:

## Kent

Crest Airpark lat 47/20 long 122/06 Service: Size: Ownership: Private Use: Private Elevation:

## Kent

Reef Restaurant 100 E. Valley Highway Service: None Size: 2 acres Ownership: Reef Restaurant Use: Public Elevation: Ground level

#### WASHINGTON - continued

Manson Service: Size: 50' x 100' Ownership: Private Use: Private Elevation: Ground level

Moses Lake Moses Lake Helipad Service: Fuel 100/130 Size: Ownership: Municipal Use: Public Elevation: Ground level

Olympia Olympia Municipal Helipad lat 46/58 long 122/54 Service: Size: Ownership: Public Use: Public Elevation:

Port Angeles Olympic Memorial Hospital Service: Size: 55' x 55' Ownership: Public Hospital Dist. #2, Clallan County Use: Emergency Elevation: Ground level

Puyallup Thun Field Heliport Service: Fuel 100/130 Size: Ownership: Private Use: Public Elevation: Ground level

Seattle Heliparker, Inc. SW corner of 1st & Union Service: Self-parking Size: 110' x 120' Ownership: Private Use: Public Elevation: Rooftop

## WASHINGTON - continued

Seattle Hyatt House Hotel 17001 Pacific Highway, S Service: None 100' x 100' Size: Private Ownership: Seattle Helicopter Use: Airways Elevation: Ground level

Seattle

13855 - 18th Street, SW Service: 16' x 16' Size: Ilovene N. Potter, Ownership: Whirly Girl #50 Private Use: Elevation: Elevated - carport roof

### Seattle

King Broadcasting Heliport 1 block north junction Highway 99 and Denning Street Service: None Size: 20' x 20' Ownership: King Broadcasting Co. Private, permission Use: Elevation: Ground level

#### Seattle

King County, Southeast ramp, Boeing Field Service: Helio, repair, overhaul, maintenance 200' x 200' Size: Ownership: King County Use: Aero Copters, Inc. Elevation: Ground level

## Seattle

KOL Radio NE end Harbor Island Service: Size: 100' x 100' Ownership: Private Use: Commercial Elevation: Ground level

## Seattle

Olympic Hotel Helistop Service: None Size: 50' x 40' Ownership: Private Use: Seattle Helicopters Elevation: Rooftop

## WASHINGTON - continued

Seattle Pier 56 Service: None Size: 200' x 200' Ownership: Private Seattle Helicopter Use: Airways Elevation: Ground level Seattle Pier 50 Service: None Size: 80' x 40' Ownership: Private Use: Seattle Helicopter Airways Elevation: Pier end Seattle 137th & Aurora Service: Size: 50' x 100' Ownership: Private Use: Commercial Elevation: Ground level Seattle Seattle-Tacoma Int. Airport Service: Size: 300' x 400' Ownership: Municipal Use: Commercial Elevation: Ground level \*Seattle Virginia Mason Hospital Service: Size: Ownership: Hospital Use: Emergency Elevation: Rooftop Sedro-Woolley United General Hospital Between Burlington/Sedro Woolley, north of State Highway 20 Service: Lights Size: 60' x 60' concrete Ownership: United General Hospital Use: Emergency Elevation: Ground level

#### WASHINGTON - continued Silverdale NAD Bangor Heliport lat 47/41 long 122/20 Service: Size: 100' x 100' Ownership: Private Use: Private Elevation: Ground level Snohomish Snohomish Airfield Heliport lat 47/54 long 122/06 Service: Fuel 100/130 Size: Ownership: Private Use: Private Elevation: Spokane Felts Field Helipad lat 47/41 long 117/19 Service: Size: Ownership: Public Use: Public Elevation: Sumner Service: Size: 100' x 100' Ownership: Wm. B. Johnson, Building Contractor Use: Private Elevation: Ground level Tonasket Tonasket Municipal Helipad lat 48/44 long 119/27 Service: Size: Ownership: Public Use: Public Elevation: Twisp Twisp Medical Center Service: Unicom, weather 75' x 75' Size: Ownership: Use: Emergency Elevation: Ground level

### WASHINGTON - continued

Union Route 1, Box 311 Service: 16' x 16' Size: Ownership: Ilovene N. Potter, Whirly Girl #50 Private Use: Elevation: Elevated

Vancouver Pearson Airpark Helipad Service: Fuel 100/130 Size: Ownership: Public Public Use: Elevation: Ground level

Waitsburg 5 mile South Service: None Size: Ownership: Use:

3 acres Waitsburg Helicopter Service Private Elevation: Ground level

```
Walla Walla
Walla Walla City Co. Helipad
lat 46/05 long 118/17
  Service:
   Size:
   Ownership: Public
   Use:
              Public
   Elevation:
```

Wenatchee Fancher Field Gas, oil, maintenance Service: Main 3200' runway Size: Private Ownership: Wen Air Service Use: Elevation: Ground level

White Swan Signal Peak Lookout Heliport Service: Size: Ownership: Public Private, closed winter Use: Elevation: Ground level

### WASHINGTON - continued

Wilbur Wilbur Heliport lat 47/45 long 118/45 Service: 91/96 fuel Size: Ownership: Public Use: Public Elevation:

Woodinville Greenline Heliport lat 47/46 long 122/09 Service: Size: Ownership: Private Use: Private Elevation:

#### Yakima

Municipal Airport/Heliport 2108 West Washington Avenue Service: 200' x 400' Size: Ownership: Municipal Use: Helicopter Service Co. Elevation: Ground level

#### Yakima

Noland-Decoto Flying Service West end of Yakima Municipal Airport 2809 W. Washington Avenue Service: Size: 100' x 100' Ownership: Private Use: Cascade Helicopters Elevation: Ground level

### WEST VIRGINIA

Bridgeport

Bridgeport Heliport 3 mi. E of City on N side of Highway #50 Service: Fuel 80/87, FAA repairs Milwaukee Size: 60' x 60' Ownership: Helicopter Patrol, Inc. 130th & Bluemound Rd. Use: Private/commercial Elevation: Ground level Charleston Kanawha Airport Heliport Service: Fuel 80,100/130, repair Size: Ownership: Public Public Use: Elevation: Ground level

## WISCONSIN

Greendale Greendale Industrial Park 6790 Industrial Loop Service: None Size: 150' x 500' Ownership: Private Use: Commercial Elevation: Ground level Janesville

Arrow Park, North Parker Drive Service: Size: 120' x 270' Ownership: Parker Pen Co. Use: Private Elevation: Elevated

Janesville Rock County Airport Service: Size: Ownership: County Commercial, Midwest Use: Airways, Inc. Elevation: Ground level

#### Madison

Madison Municipal Airport Service: Size: Ownership: City Use: Commercial Elevation: Ground level

Milwaukee 4400 N. Port Washington Road Service: None Size: 100' x 100' Ownership: Continental Can Co. Use: Commercial Elevation: Ground level

Service: None 70' x 70' Size: Ownership: Private Use: Commercial Elevation: Ground level

Brookfield Heliport

-150-

### WISCONSIN - continued

Milwaukee Capitol Court 52nd Street & Fond du Lac Ave. Service: None Size: 70' x 70' Ownership: Private Use: Commercial Elevation: Ground level Milwaukee

General Mitchell Field 5300 South Howell Ave. Service: Fuel, maintenance, food Size: 80' x 80' Ownership: County Use: Commercial Elevation: Ground level

## Milwaukee

Lawrence Timmerman Field North 91st & Hampton Ave. Service: Fuel, maintenance, food Size: 80' x 80' Ownership: County Use: Commercial Elevation: Ground level

## Milwaukee

Leilani Village Motel 18615 Bluemound Road Service: Food, lodging 80' x 80' Deivate Size: Ownership: Private Use: Commercial Elevation: Ground level

## Milwaukee

Maitland Field N. Harbor Drive Service: Size: 200' x 200' Ownership: Municipal Use: Commercial Elevation: Ground level

## Milwaukee

Milwaukee Inn Hotel 916 E. State Street Service: Food & lodging Size: 20' x 20' Ownership: Private Use: Commercial Elevation: Elevated

## WISCONSIN - continued

Milwaukee Pan American Hotel 3816 West Wisconsin Avenue Service: Food, lodging Size: 20' x 20' Ownership: Private Use: Commercial Elevation: Elevated Racine

Johnson Wax Heliport lat 42/42 long 87/47 Service: Size: Ownership: Private Use: Private Elevation:

West Bend West Bend Municipal Airport Service: Size: Ownership: City Use: Commercial Elevation: Ground level

Wisconsin Dells Van Wie Heliport lat 43/38 long 89/47 Service: 80/87 fuel Size: 50' x 50' Ownership: Private Use: Private Elevation: Ground level

## WYOMING

Buffalo Buffalo Municipal Helipad lat 44/23 long 106/43 Service: Fuel 100/130 Size: Ownership: Public, municipal Use: Public Elevation: Ground level Cheyenne Cheyenne Municipal Heliport Service: Size: Ownership: County Use: Private Elevation: Ground level

-151-

## WYOMING - continued

Cody Buffalo Bill Village Heliport lat 44/30 long 109/03 Service: Size: Ownership: Private Use: Private Elevation:

### Greybull South Big Horn County Heliport lat 44/31 long 108/05 Service: Size: Ownership: County Use: Elevation: Ground level

## Jackson

Jackson Heliport lat 43/29 long 110/45 Service: Fuel 80 Size: Ownership: Public Use: Public Elevation:

## Laramie

General Brees Field Helipad lat 41/19 long 105/40 Service: Size: Ownership: Public Use: Public Elevation:

### Lush

Lush Municipal Helipad lat 42/45 long 104/23 Service: Size: Ownership: Public Use: Public Elevation:

#### Rawlins

Rawlins Municipal Helipad lat 41/48 long 107/12 Service: Size: Ownership: Public Use: Public Elevation:

### PUERTO RICO

Barranquitas Barranquitas Hotel Service: Size: 200' x 200' Ownership: Private Use: Private Elevation: Ground level

## Caguas Caguas Helipad Service: Size: 200' x 200' Ownership: Private Use: Private Elevation: Ground level

Charlotte, Amalie Harry S. Truman Helipad lat 18/20 long 64/58 Service: Fuel 100/130 Size: 4200' Ownership: Public Use: Commercial/private Elevstion: Ground level San Juan Puerto Rico Int'l Heliport

## At San Juan Air Terminal Service: Fuel 100/130 Size: 400' x 400' Ownership: State Use: Private/commercial Elevation: Ground level

### San Juan Isla Grande Airport Service: Fuel 100/130 Size: 400' x 400' Ownership: State Use: Private/commercial Elevation: Ground level

#### San Juan

Police Headquarters Building Heliport Service: Size: 160' x 115' Ownership: Private Use: Private Elevation: Elevated

### PUERTO RICO - continued

San Juan Rexco Office Building Heliport lat 18/25 long 66/06 Service: Size: Owmership: Private Use: Private Elevation:

## CANADA

## Alberta

Cal	gary	
lat	51/04 long	114/10
	Service:	
	Size:	12' x 12'
	Ownership:	CFCN Television Ltd.
	a ser conserve	Broadcast House
	Use:	Private
	Elevation:	Ground level

## British Columbia

Abbotsford	
Abbotsford Airp	ort
Service:	Full
Size:	500' x 500'
Ownership:	Federal
Use:	Private/commercial
Elevation:	Ground level

### Ashcroft

Mesa	a Vista Rand	h
lat	50/42 long	121/17
	Service:	
	Size:	100' x 200'
	Ownership:	Dr. J. Ross McLean
	Use:	Private
	Elevation:	Ground level

#### Bay Shore Inn lat 49/16 long 123/08

 47/10 10.0	120/00
Service:	
Size:	120' x 120'
Ownership:	Private
Use:	Pacific Press Ltd.
Elevation:	Ground level

### CANADA, BRITISH COLUMBIA - continued

Burnaby Lake City lat 49/15 long 122/56 Service: 50' Size: Ownership: Okanagan Helicopters Public Use: Elevation: Ground level Burns Lake lat 54/13 long 122/56 Service: Size: 200' Ownership: Private Use: Alpine Helicopters Elevation: Ground level Campbell River lat 50/03 long 125/15 Service: 100' x 200' Size: Ownership: Okanagan Helicopters Public Use: Elevation: Ground level Cheekeye Paradise Valley Heliport 9 mi. N of Squamish, B. C. Service: Fuel 100, limited 50' x 50' Size: Ownership: Private Thunderbird Helicopters, Use: public Elevation: Ground level Cranbrook lat 49/25 long 115/47 Service: 20' x 45' Size: Ownership: Private Okanagan Helicopters Use: Elevation: Ground level Delta Air Park lat 40/04 long 122/44 Service: 40' Size: Ownership: Private Highland Helicopters Use: Elevation: Ground level

#### CANADA, BRITISH COLUMBIA - continued Fort St. James Fuel 80/87, 100/130 Service: Size: 36' x 36' Ownership: Northern Mountain Air lines Use: Private Elevation: Ground level Galiano Island Commander Galiano Hotel Heliport Arbutus Point, Active Pass Fuel 100, phone Service: Size: 50' x 50' Ownership: Len Rawluk Use: Thunderbird Helicopters Elevation: Ground level Invermere lat 50/30 long 116/02 Service: Size: 200' x 400' Ownership: Private Use: Rocky Mountain Helicopters Elevation: Ground level Kemano lat 53/39 long 127/57 Service: None Size: 200' x 200' Ownership: Aluminum Co. of Canada, Ltd. Use: Private Elevation: Ground level Nelson lat 49/29 long 117/18 Service: Size: 75' Ownership: Okanagan Helicopters Use: Public Elevation: Ground level North Vancouver Routledge-Thunderbird Int'l Heliport Foot of Capilano Rd., under and E of Lions Gate Suspension Bridge Service: Fuel 100/130, custons, maintenance Size: 40' x 40' paved Ownership: Thunderbird Helicopters Use: Commercia, public Elevation: Ground level -154-

#### CANADA, BRITISH COLUMBIA - continued

Revelstoke lat 50/59 long l18/17 Service: Size: 525' Ownership: Okanagan Helicopters Use: Public Elevation: Ground level

Smithers lat 54/47 long 127/07 Service: Size: Ownership: Okanagan Helicopters Use: Public Elevation: Ground level

Vancouver lat 49/18 long 123/08 Service: Size: 40' Ownership: Private Use: Okanagan Helicopters Elevation: Ground level

Vancouver, West Park Royal Shopping Centre Service: Fuel 80/87 Size: 100' Square Ownership: Private Use: Commercial Elevation: Ground level

Vancouver, West Eatons Lat 49/19 long 123/08 Service: Size: 40' Ownership: Frivate Use: Okanagan Helicopters Elevation: Ground level

## Victoria

lat 48/25 long 123/22
Service:
Size: 125' x 125'
Ownership: City of Victoria
Use: Public
Elevation: Ground level

## CANADA, MANITOBA

## Flin Flon

Hudson Bay Air Transport Service: Maintenance, repairs Size: Ownership: Private Use: Private Elevation: Ground level

## The Pas

Grad	e Lake		
lat	53/53 long	101/15	
	Service:		
	Size:	200' x 200'	
	Ownership:	Public	
	Use:	Lamb Airways,	Ltd.
	Elevation:	Ground level	

## New Brunswick

Fr	ederickton	
In	Nashwaaksis,	1 mile NW of Highway
	Service:	Fuel 80/87, 100/130
	Size:	100' diameter
	Ownership:	Fredericton Flying Club
	Use:	Private - no restric-
		tions, prior arrange-
		ments through the
		Fredericton Airport
	Elevation:	Ground level

# Saint John

at	45/16 long	66/04
	Service:	
	Size:	
	Ownership:	Department of
		Transports
	Use:	DOT only
	Elevation:	Ground level

## Newfoundland

## Gander

Service: Size: Ownership: Private Use: Eastern Provincial Airways, Ltd. Elevation: Ground level

## CANADA, NORTHWEST TERRITORIES

For	t Smith		
lat	60/01 long	111/54	
	Service:		
	Size:	30' x 30'	
	Ownership:	Foothills Aviation	Ltd.
	Use:	Public	
	Elevation:	Ground level	

## Nova Scotia

Dartmouth lat 44/40 long 63/35 Service: Size: 100' Ownership: Government Use: DOT only Elevation: Ground level

## Halifax

Halifax Interna	tional Airport
Service:	Fuel, minor servicing
Size:	
Ownership:	Federal
Use:	Commercial
Elevation:	Ground level

#### Halifax

75' x 100'
Dominion Government
Private
Elevated

Sydney
Sydney Airport
Service:
Size:
Ownership:
Use:
Elevation:

Euel, minor servicing

Federal Commercial Ground level

## Ontario

Arn	prior	
lat	45/25 long	76/23
	Service:	States Baselons
	Size:	200' x 200'
	Ownership:	Skyrotors, Ltd.
	Use:	Public
	Elevation:	Ground level

OTIN	ADA, ONTARIO	0 - continued
Arn	prior	
lat	45/25 long	76/22
	Service:	10122
	Size:	600'
	Ownership:	Vertol Div., Boeing
	ownership.	of Canada, Ltd.
	Use:	Public
	Elevation:	Ground level
	Dievalion:	Ground level
Barn	rie	
lat	44/22 long	79/41
	Service:	
	Size:	150' x 100'
	Ownership:	Continental Inn
	Use:	Private
	Elevation:	
	Lievalion:	Ground rever
Bur	lington	
	43/22 long	79/48
	Service:	Fuel, oil servicing
	Size:	200' x 400'
	Ownership:	Pegasus Airlifts
	Use:	Private
	Elevation:	
	Dicvacioni	
Don	Mills	
	Service:	Fuel, Oil, servicing
	Size:	200' x 200'
	Ownership:	Pegasus Airlifts, Div.
		of Inspiration Heli-
		copters
	Use:	Commercial
	Elevation:	Ground level
	Dictation	
Don	Mills	
Lesl	lie St. & E.	Clinton Avenue
	Service:	Repairs, hotel
	Size:	100' x 100'
	Ownership:	Inn on the Park
	Use:	Private
	Elevation:	Ground level
Hami	lton Bay	54
Foot	of Bay Sti	Con maintere
	Service:	Gas, maintenance,
		overhaul base
	Size:	100' x 100'
	Ownership:	Niagara Helicopters
	Use:	Private/commercial
	Elevation:	Ground level

#### CANADA, ONTARIO - continued

Hamilton lat 43/16 long 79/52 Service: 350' Size: Ownership: A. R. Limmert Use: Private Elevation: Ground level

Mt. Hope Service: Size: Airport Ownership: Federal Use: Private/commercial Elevation: Ground level

Niagara Fall The Whirlaport 1 Victoria Avenue Service: Gas, maintenance, overhaul restaurant, customs Size: 100' x 100' Limited Use:

```
Ownership: Niagara Helicopters
         Private/commercial
Elevation: 3'
```

Oakville Cueen Elizabeth Way & Trafalgar Line Service: All fuels, overhaul Size: 100' x 100' Ownership: Pegasus Airlifts Use: Commercial Elevation: Ground level

Ottawa Uplands Airport Service: Fuel, oil, repairs, overhaul, charter, hangar, training Size: Area adjacent to Spartan Hangar Ownership: Federal Use: Private/commercial Elevation: Ground level Pickering Township

Dixie Road, 2 mi. N of Frenchman's Bay Service: Size: 400' x 200' Ownership: Vendaire L & D Use: Open to public Elevation: Ground level

## CANADA, ONTARIO - continued

### Rexdale

8

88	Ronson Drive	
	Service:	Fuel 80/87
	Size:	50' x 50' pad
	Ownership:	Private
	Use:	Federal Equipment of Canada
	Elevation:	Ground level

St. Catharines Service: Fuel, maintenance, Size: 100' x 100' Ownership: Municipal Use: GenAir, Ltd. Elevation: Ground level

## St. Eugene

Connor lat 45/29 long 74/28 Service: Size: Ownership: Autair Helicopter Service Ltd. Use: Private Elevation: Ground level

#### Sarnia

Service: Size: 100' x 100' Ownership: Electric Autolite Co. Use: Commercial Elevation: Ground level

# S. Hamilton

ot of James	Street
Service:	
Size:	200' x 200'
Ownership:	Hamilton Harbour
	Commission
Use:	Commercial
Elevation:	Ground level

## Spadina

```
lat 43/38 long 79/24
Service:
Size: 150' x 100'
Ownership: Helisolair Ltd.
Use: Private
Elevation: Ground level
```

## CANADA, ONTARIO - continued

```
Timmins
 lat 48/28 long 81/21
     Service: Fuel, oil, overhaurl
     Size:
                 400' x 250'
     Ownership: Bon Air Motel, Ltd.
     Use:
                Private
     Elevation: Ground level
 Toronto
 55 Industrial Street
     Service:
                 Pad 50' x 50', heli-
     Size:
                 port is 400' x 150'
                 Private
     Ownership:
                 Private
     Use:
     Elevation: Ground level
 Toronto
 Kennedy Road - 401
                 None
     Service:
     Size:
                 100' x 150'
                 Private
     Ownership:
                 Vendaire, Ltd.
     Use:
     Elevation: Ground level
Toronto
King City
lat 43/54 long 79/43
    Service:
                400' x 700'
    Size:
    Ownership: Dominion Helicopters
    Use:
                Public
    Elevation: Ground level
Toronto
Leaside
Thorncliffe Park
    Service:
               100' x 100'
    Size:
                Pegasus Airlifts - Div.
    Ownership:
                of Inspiration
                Helicopters
                Private
    Use:
    Elevation:
Toronto
(Metro)
lat 43/38 long 79/23
   Service:
                100' x 100'
   Size:
               Pegasus Airlifts
   Ownership:
                Public
   Use:
   Elevation: Ground level
```

#### CANADA, ONTARIO - continued

### Toronto

Toronto Island	Airport
Service:	All services
Size:	Airport
Ownership:	Municipal
Use:	Vendaire, Ltd.
Elevation:	Ground level

### Prince Edward Island

Char	rlottetown	
lat	46/14 long	63/07
	Service:	
	Size:	
	Ownership:	Charlotte Marine
		Agency
	Use:	DOT only
	Elevation:	Ground level

#### Quebec

Alma De Vaudreuil Pointe A La Raquette of Parrish of Rigaud Service: 200' x 400' Size: Private Ownership: Private/commercial Use: Elevation: Ground level

## Alma

St. Joseph lat 48/31 long 71/39 Service: 2000' x 1500' Size: Lac St. Jean Aviation Ownership: Private Use: Elevation: Ground level

#### Aylmer

lat 45/24 long 75/52 Service: 560' Size: D. M. Duffy Ownership: Private Use: Ground level Elevation:

### CANADA, QUEBEC - continued

Isle Maligne Lac St. Jean Aviation, Ltd. Service: Helicopters for hire Size: 23 acres Ownership: Private Use: Commercial Elevation: Ground level

2

Montreal lat 45/32 long 73/38 Service: Size: 40' x 40' Ownership: Canadian Marconi Co. Use: Private Elevation: Ground level

Montreal Bonaventure lat 45/30 long 73/34 Service: Size: 100'. x 150' Ownership: Alanco Ltd. Use: Private Elevation: Ground level

Montreal Dorval Airport Next to hangar of Timmons Aviation Service: All fuels, lube, oil, maintenance, overhaul Size: 100' x 80' Ownership: Private Use: Timmins Aviation, Ltd. Elevation: Ground level

Montreal Longueuil lat 45/33 long 73/29 Service: Size: 300' x 300' Ownership: United Aircraft of Canada Use: Private Elevation: Ground level

Senneville 202 Senneville Road Service: Fuel, oil Size: Ownership: Private Use: Private Elevation: Ground level

### CANADA, QUEBEC - continued

Route St. Bruno Near Airport	
Service:	Poll chop fuel at
Service:	Bell shop, fuel, oil hangar
Size:	
Ownership:	
Use:	Private
Elevation:	Ground level
Saskatchwan	
LaRouge	
At edge lake on	Athabaska Airways
property	3-
Service:	Fuel
Size:	100' x 150'

Size:	100' x 150'
Ownership:	Private
Use:	Commercial
Elevation:	Ground level

# Prince Albert

Prince Albert Ai	
Service:	
Size:	
Ownership:	Municipal
Use:	Commercial
Elevation:	Ground level

## Yukon

Da	wson City	
	Service:	
	Size:	
	Ownership:	Government
	Use:	Private/commercail
	Elevation:	Ground level

Watson Lake lat 60/04 long 128/41 Service: Size: 200' x 100' Ownership: Public Use: Klondike Helicopters & Foothills Aviation

Elevation: Ground level

VERTICAL LIFT AIRCRAFT COUNCIL AEROSPACE INDUSTRIES ASSOCIATION OF AMERICA, INC.

#### CHAIRMAN -- James W. Clyne

BELL AEROSPACE CORPORATION BELL AEROSYSTEMS COMPANY Buffalo, New York 14240 Nick Shea 1000 Connecticut Ave., N. W. Washington, D. C. 20036

- BELL HELICOPTER COMPANY Fort Worth, Texas 76101 Warren T. Rockwell, Vice President, Washington Operations 1000 Connecticut Ave., N. W. Washington, D. C. 20036
- THE BOEING COMPANY-VERTOL DIVISION Boeing Center P. O. Box 16858 Philadelphia, Pa. 19142 R. W. Tharrington, Vice President and General Manager

FAIRCHILD HILLER CORPORATION AIRCRAFT DIVISION Germantown, Maryland David D. Bowe Suite 701 1225 Connecticut Ave., N. W. Washington, D. C. 20036

- GRUMMAN AIRCRAFT ENGINEERING CORPORATION RYAN AERONAUTICAL COMPANY Bethpage, Long Island, New York 11714 Franklin T. Kurt, Director of VTOL Development
- GYRODYNE COMPANY OF AMERICA, INC. St. James, Long Island, New York 11780 Peter J. Papadakos, President

HUGHES TOOL COMPANY-AIRCRAFT DIVISION Culver City, California 92634 J. E. Leonard, Vice President, Marketing

VICE CHAIRMAN -- Warren T. Rockwell

KAMAN CORPORATION Old Windsor Road Bloomfield, Connecticut 06002 Charles H. Kaman, President

LING-TEMCO-VOUGHT, INC. LTV AEROSPACE CORPORATION P. O. Box 5907 Dallas, Texas 75222 W. Paul Thayer, President

LOCKHEED AIRCRAFT CORPORATION Department 01-07, Building 61, A01 Burbank, California 91503 W. A. Pulver, Group Vice President

NORTH AMERICAN ROCKWELL, INC. 1700 East Imperial Highway El Segundo, California W. E. Swanson, Pres., L. A. Div. International Airport Los Angeles, California 90009

NORTHROP CORPORATION-NORAIR DIVISION 3901 West Broadway Hawthorne, California 90250 Milt Kuska, Vice President, Engineering

- P. O. Box 311 San Diego, California 92112 Robert C. Jackson, President
- UNITED AIRCRAFT CORPORATION SIKORSKY AIRCRAFT DIVISION Stratford 1, Connecticut James W. Clyne, Vice President, Marketing & Product Support

EX-OFFICIO -- Karl G. Harr, Jr., President Aerospace Industries Ass'n

COUNCIL STAFF -- Robert J. Low, Director Jean Ross Howard, Asst. Director The new Heussler Heliport, Niagara Falls, N.Y. -- a practical city-center design provides automobile parking for its passengers.



A Motel heliport, Wichita, Kansas





Another First -- Seattle, Washington's downtown rooftop HELIPARKER Garage.



Passengers board a SF&O Helicopter airlines at Oakland, Cal., downtown garage rooftop heliport.

Thomson Industries, Inc.'s helicopter takes-off from the Long Island plant.





San Francisco, Cal. - new downtown city heliport at Ferry Building.

In Cleveland, Ohio Meyer Snow Plows Company's helicopter Sno-Bird II provides fast transportation between plants and area airports.





The Holly-Matic Corporation's helicopter is ready for take-off

Richmond, Va. new Municipal heliport.





Citizen and Southern Bank helicopters land at one of the 40 banks served in the Atlanta, Georgia area.

A lakeside private heliport and the family's helicopter makes fast transportation readily available.



